

The Regional Municipality of Durham Land Division Committee Meeting Monday, May 14, 2018

1:00 P.M

Lower Level Boardroom (LL-C) Regional Headquarters Building 605 Rossland Road East, Whitby

Notice to Individuals Regarding the Collection, Use and Disclosure of Personal Information:

Written correspondence submitted in paper copy or electronically to Regional Council or Committees, including personal information such as home address, telephone number and email address, will become part of the public record. It will be collected and maintained for the purposes of creating a record and may be available to the general public pursuant to the Municipal Act, 2001 and any other relevant Acts. References in oral submissions made by delegations will also become part of the public record. Questions about this collection of information should be addressed to the Regional Clerk - Director of Legislative Services, Corporate Services Department.

1. Adoption of Minutes

Land Division Committee meeting held on April 23, 2018

2. Review Consent Application/Correspondence

Public Deputations and consideration of consent applications will begin at 1:00 P.M

3. Other Business

4. Recess

5. Consideration of Consent Applications

1. File: LD 105/2015 (withdrawn)

Tabled: March 19, 2018

Owner: Ceilo Realty Ltd. Location: Lot 23, Conc. 1 Town of Whitby

Consent to sever a 4,610.8 m2 commercial parcel with an existing dwelling, retaining a 21,820.4 m2 commercial parcel of land with existing commercial buildings. Application includes easement.

WITHDRAWN

2. File: LD 106/2015 (withdrawn)

Tabled: March 19, 2018

Owner: Ceilo Realty Ltd. Location: Lot 23, Conc. 1 Town of Whitby

Consent to grant a 21,820.4 m2 access easement in favor of the property to the north, retaining a 4,610.8 m2 commercial parcel of land. **Note: Location Map on next page**

WITHDRAWN

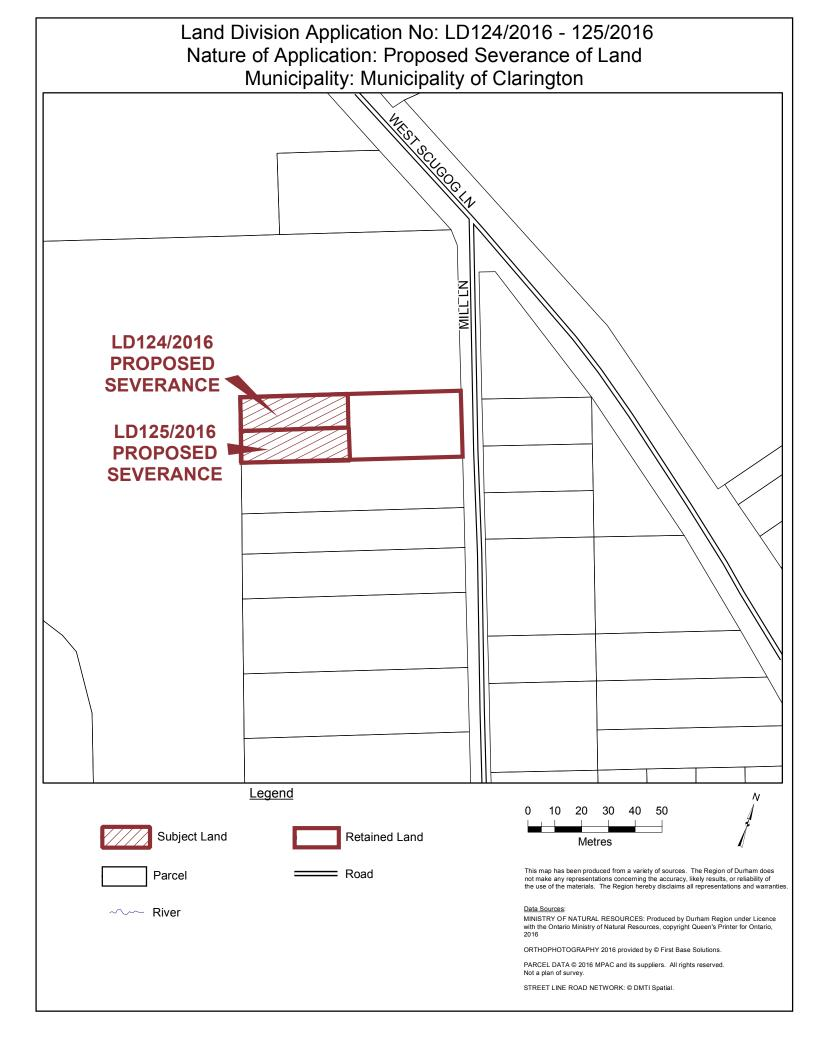
Page 6

3. File: LD 124/2016

Tabled: February 12, 2018

Owner: Pigeon, Michelle Blondin, Jimmy Agent: Weston Consulting Location: Lot 13, Conc. 2 Mun. of Clarington (former Darlington)

Consent to sever a 484 square metre vacant residential parcel of land, retaining a 1,524.8 square metre residential parcel of land with an existing dwelling. **Note: Location Map on next page**




4. File: LD 125/2016

Tabled: February 12, 2018

Owner: Pigeon, Michelle Blondin, Jimmy Agent: Weston Consulting Location: Lot 13, Conc. 2 Mun. of Clarington (former Darlington)

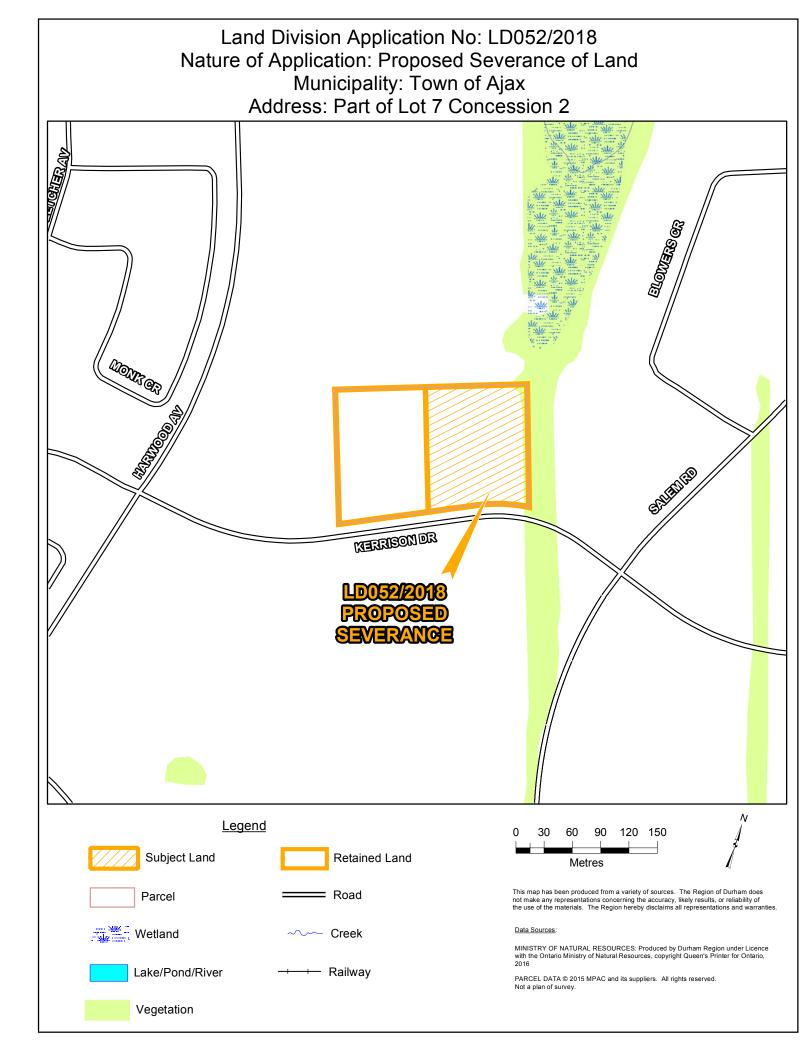
Consent to sever a 486.4 square metre vacant residential parcel of land, retaining a 1,038.4 square metre residential parcel of land with an existing dwelling. **Note: Location Map on next page**



5. File: LD 052/2018

Owner: Paisley Court Developments Inc. & Ajax Salem Shopping Centre Inc. Agent: SmartCentres Location: Lot 7, Conc. 2 Town of Ajax

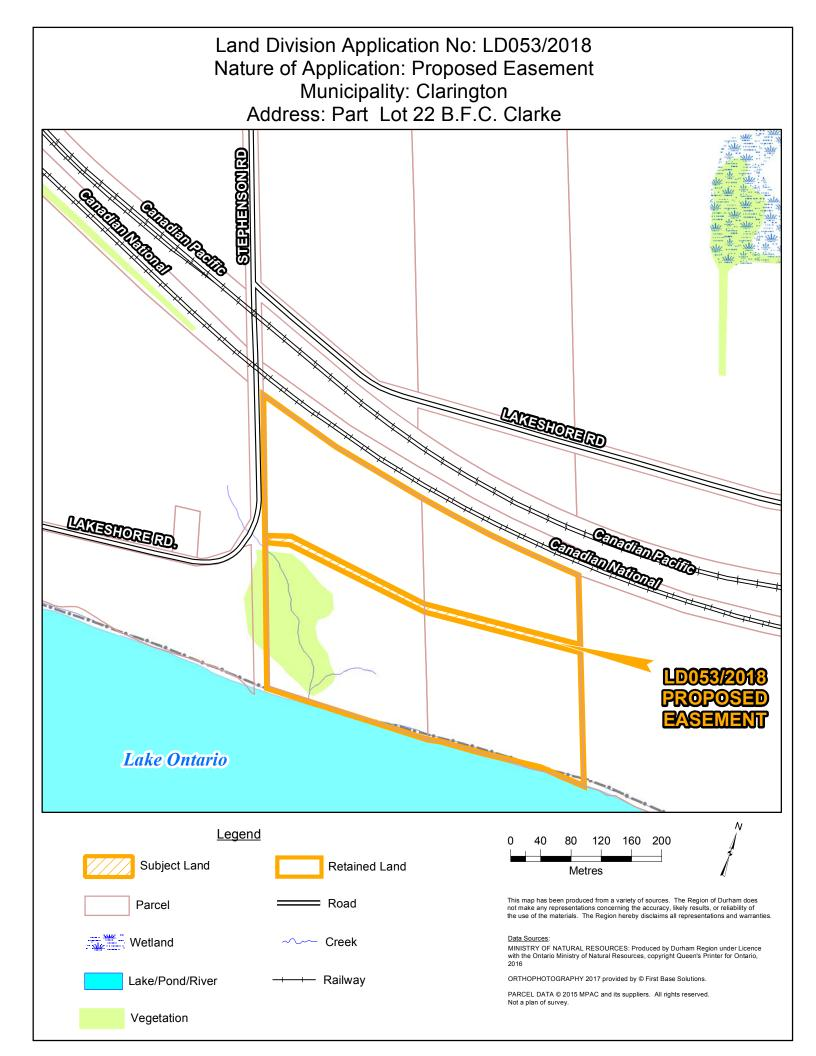
Consent to sever a 1.387 ha vacant industrial parcel of land, retaining a 1.305 ha vacant industrial parcel of land.



6. File: LD 053/2018

Owner: 1438594 Ontario Ltd. 953640 Ontario Ltd. Agent: Walters, Kevin Location: Lot 22, Conc. BFC Mun. of Clarington (former Clarke)

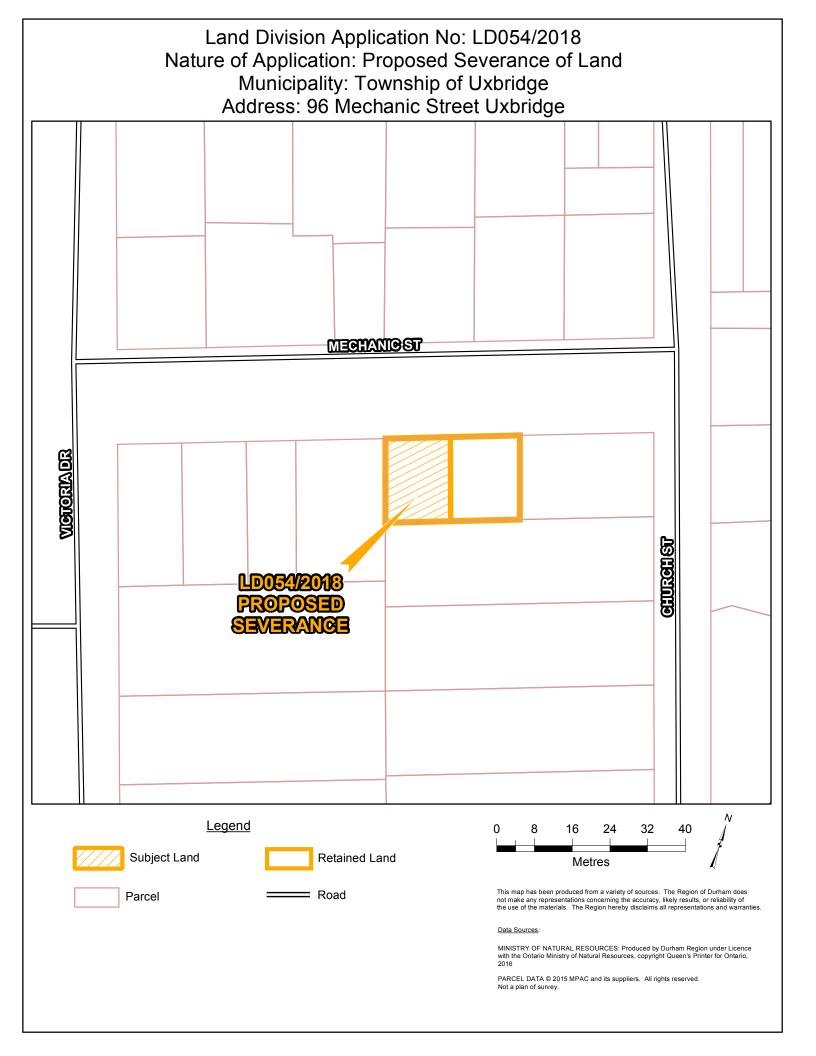
Consent to grant a 9,324.8 m2 vehicular easement in favour of the property to the East, retaining a 11.9375 ha agricultural parcel of land. **Note: Location Map on next page**



7. File: LD 054/2018

Owner: Smith, Philip John Smith, Christopher Paul Location: Lot 30, Conc. 6 Twp. of Uxbridge

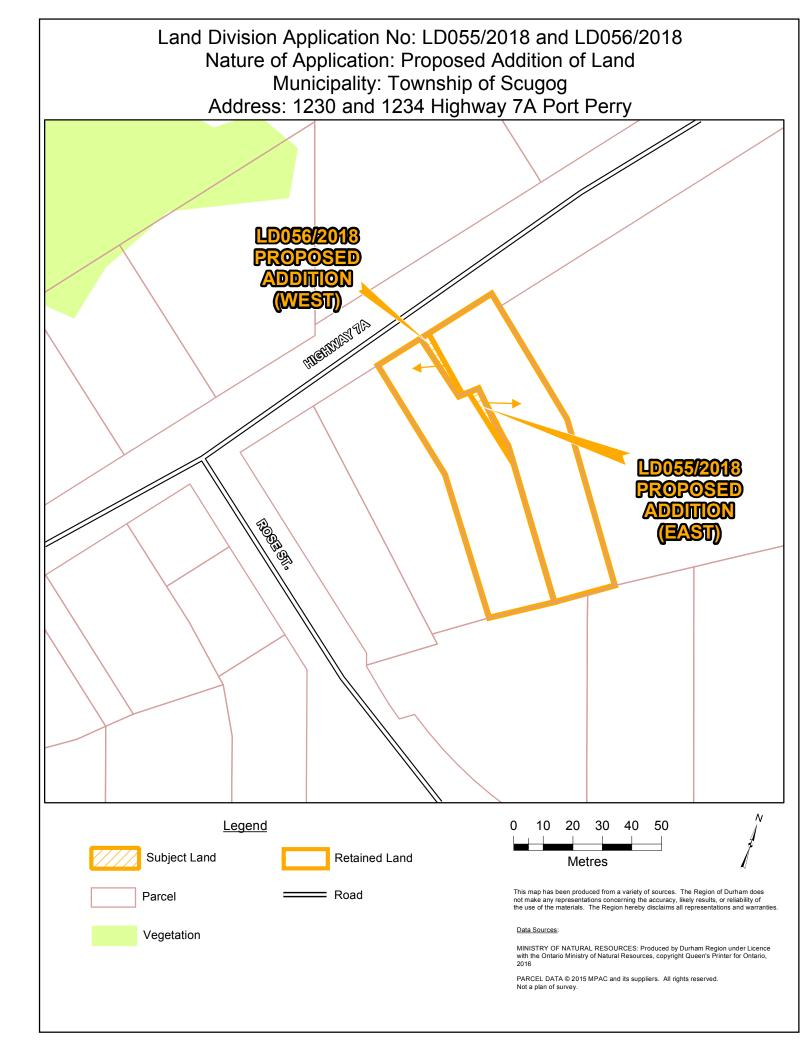
Consent to sever a 249 m2 residential parcel of land with an existing garage to be demolished, retaining a 261 m2 residential parcel of land. **Note: Location Map on next page**



8. File: LD 055/2018

Owner: 784437 Ontario Inc. Agent: Snyder, Frank Location: Lot 13, Conc. 5 Twp. of Scugog (former Reach)

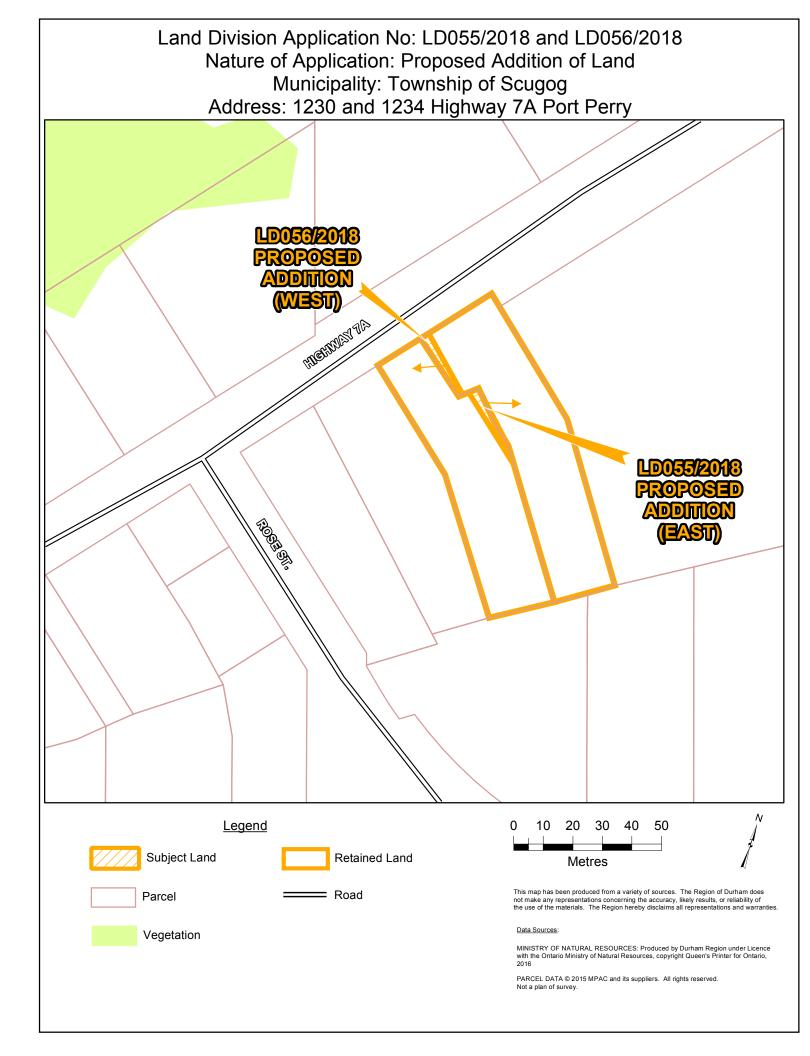
Consent to add a 54.6 m2 vacant lot to the East, retaining a 2,082.7 m2 hamlet lot with an existing dwelling to remain.



9. File: LD 056/2018

Owner: Groome, John Agent: Snyder, Frank Location: Lot 13, Conc. 5 Twp. of Scugog (former Reach)

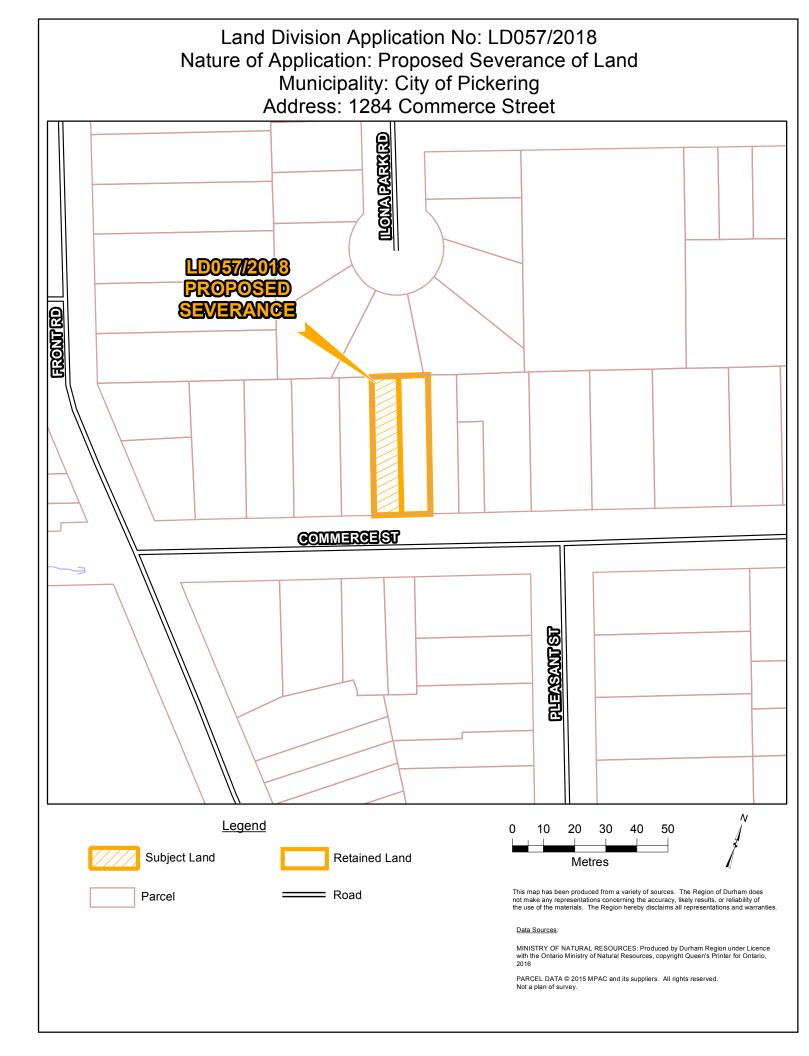
Consent to add a 54.6 m2 vacant lot to the West, retaining a 2,109.6 m2 hamlet lot with an existing dwelling to remain.



10. File: LD 057/2018

Owner: Whitney, Eric Alexander Agent: Marshall Homes Corporation Location: Lot 23, Conc. 3 City of Pickering

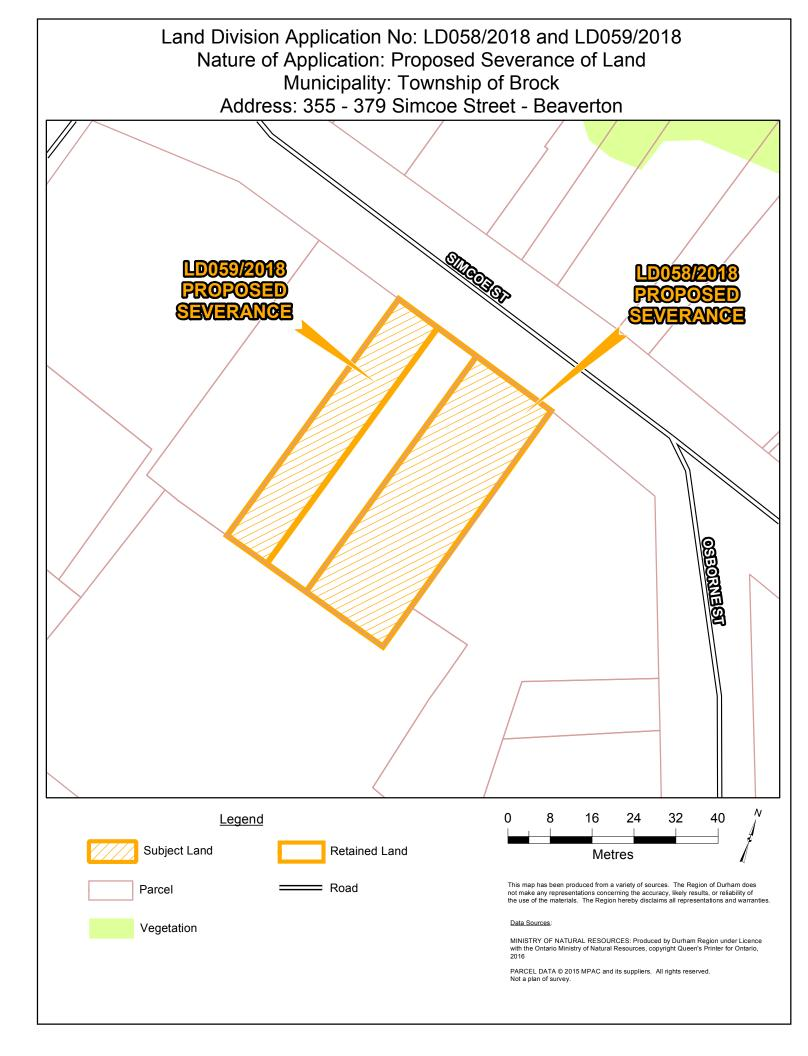
Consent to sever a vacant 407.5 m2 residential parcel of land, retaining a 407.5 m2 residential parcel of land with an existing dwelling to be demolished. **Note: Location Map on next page**



11.File: LD 058/2018

Owner: 2586431 Ontario Inc. Agent: Lianos, Alex Location: Lot 14, Conc. 5 Twp. of Brock

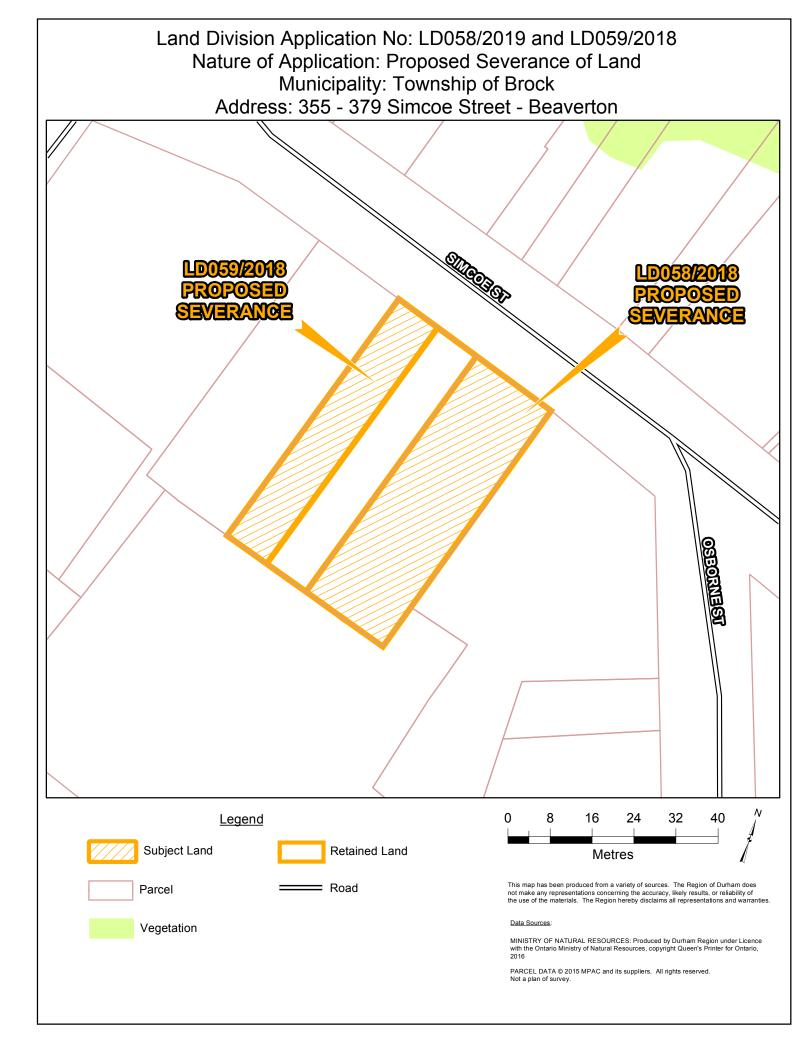
Consent to sever an 896 m2 commercial parcel of land with an existing structure to remain, retaining a 929 m2 commercial parcel of land with existing structures to remain. **Note: Location Map on next page**



12. File: LD 059/2018

Owner: 2586431 Ontario Inc. Agent: Lianos, Alex Location: Lot 14, Conc. 5 Twp. of Brock

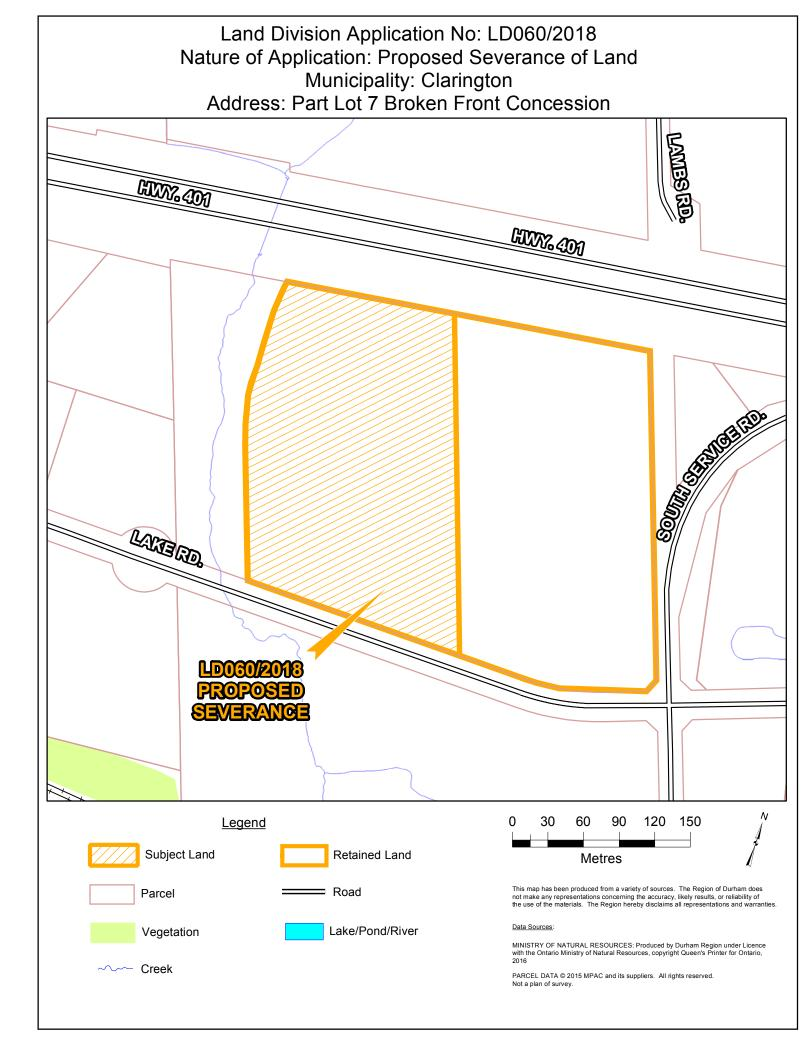
Consent to sever a 464 m2 commercial parcel of land with an existing structure, retaining a 465 m2 commercial parcel of land with an existing structure to remain. **Note: Location Map on next page**



13. File: LD 060/2018

Owner: 1029629 Ontario Inc. Agent: Morrison, John Location: Lot 7, Conc. BFC Mun. of Clarington (former Darlington)

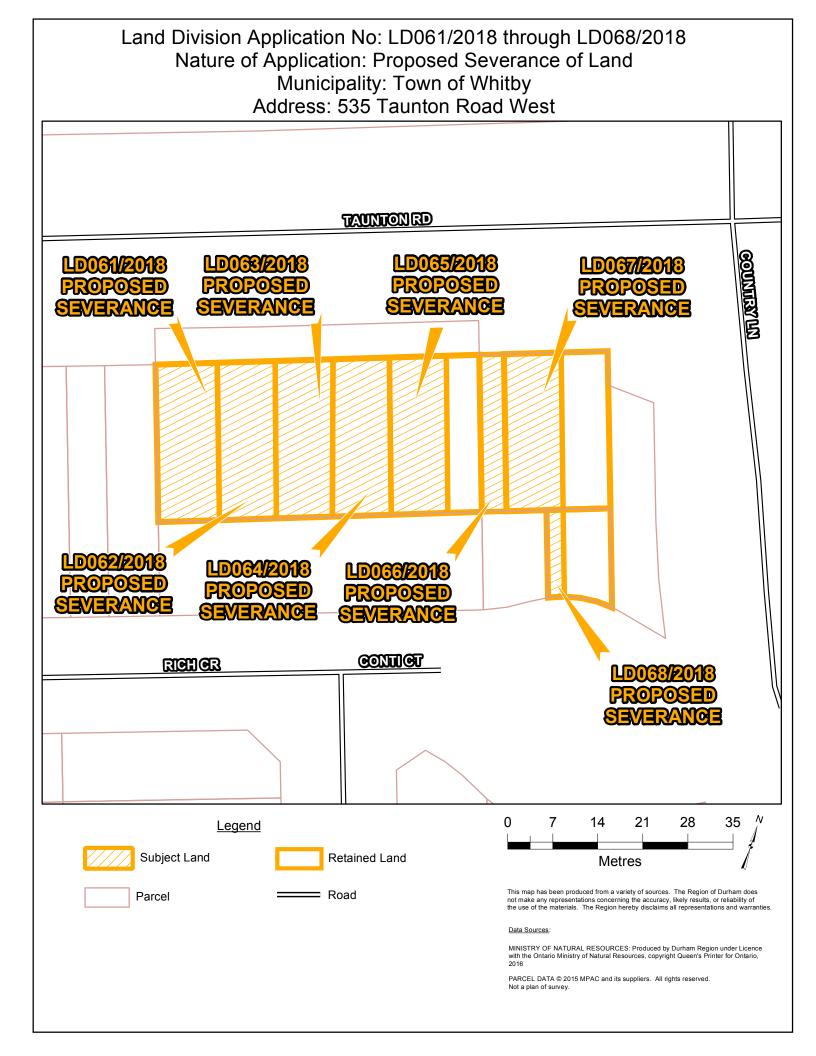
Consent to sever a vacant 46,544.3 m2 industrial parcel of land, retaining a vacant 48,864.7 m2 industrial parcel of land. **Note: Location Map on next page**



14. File: LD 061/2018

Owner: 1466098 Ontario Limited Agent: GHD Location: Lot 31, Conc. 3 Town of Whitby


Consent to sever a 220 m2 residential parcel of land, retaining a 1,010 m2 residential parcel of land with an existing dwelling to be demolished. **Note: Location Map on next page**



15.File: LD 062/2018

Owner: 1466098 Ontario Limited Agent: GHD Location: Lot 31, Conc. 3 Town of Whitby


Consent to sever a 220 m2 residential parcel of land, retaining an 800 m2 residential parcel of land with an existing dwelling to be demolished.



16. File: LD 063/2018

Owner: 1466098 Ontario Limited Agent: GHD Location: Lot 31, Conc. 3 Town of Whitby


Consent to sever a 220 m2 residential parcel of land, retaining a 570 m2 residential parcel of land with an existing dwelling to be demolished. **Note: Location Map on next page**



17. File: LD 064/2018

Owner: 1466098 Ontario Limited Agent: GHD Location: Lot 31, Conc. 3 Town of Whitby


Consent to sever a 220 m2 residential parcel of land, retaining a 360 m2 residential parcel of land with an existing dwelling to be demolished. **Note: Location Map on next page**



18. File: LD 065/2018

Owner: 1466098 Ontario Limited Agent: GHD Location: Lot 31, Conc. 3 Town of Whitby


Consent to sever a 220 m2 residential parcel of land, retaining a 130 m2 vacant residential parcel of land.



19. File: LD 066/2018

Owner: 1466098 Ontario Limited Agent: GHD Location: Lot 31, Conc. 3 Town of Whitby


Consent to sever a 90 m2 residential parcel of land, retaining a 410 m2 vacant residential parcel of land.



20. File: LD 067/2018

Owner: 1466098 Ontario Limited Agent: GHD Location: Lot 31, Conc. 3 Town of Whitby


Consent to sever a 220 m2 vacant residential parcel of land, retaining a 150 m2 vacant residential parcel of land **Note: Location Map on next page**



21. File: LD 068/2018

Owner: 1466098 Ontario Limited Agent: GHD Location: Lot 31, Conc. 3 Town of Whitby

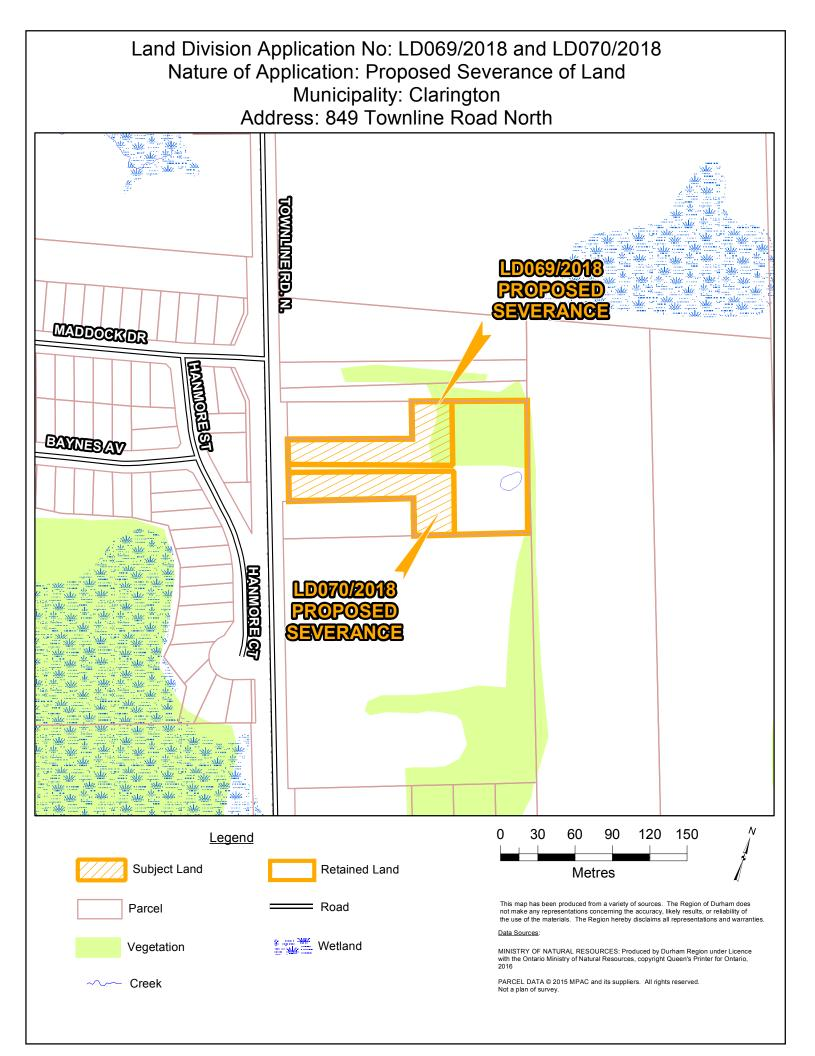
Consent to sever a 40 m2 vacant residential parcel of land, retaining a 110 m2 vacant residential parcel of land.



22. File: LD 069/2018

Owner: Risorto, Salvatore Agent: Lysyk, George Location: Lot 35, Conc. 4 Mun. of Clarington (former Darlington)


Consent to sever a vacant 3,855.86 m2 rural residential lot, retaining a vacant 7,200.80 m2 rural residential lot.



23. File: LD 070/2018

Owner: Risorto, Salvatore Risorto, Rita Agent: Lysyk, George Location: Lot 35, Conc. 4 Mun. of Clarington (former Darlington)

Consent to sever a vacant 3,814.98 m2 rural residential lot, retaining a vacant 7,200.80 m2 rural residential lot.



6. Date of Next Meeting

7. Adjournment