

The Regional Municipality of Durham Land Division Committee Meeting Monday, June 11, 2018

1:00 P.M

Lower Level Boardroom (LL-C) Regional Headquarters Building 605 Rossland Road East, Whitby

Notice to Individuals Regarding the Collection, Use and Disclosure of Personal Information:

Written correspondence submitted in paper copy or electronically to Regional Council or Committees, including personal information such as home address, telephone number and email address, will become part of the public record. It will be collected and maintained for the purposes of creating a record and may be available to the general public pursuant to the Municipal Act, 2001 and any other relevant Acts. References in oral submissions made by delegations will also become part of the public record. Questions about this collection of information should be addressed to the Regional Clerk - Director of Legislative Services, Corporate Services Department.

1. Adoption of Minutes

Land Division Committee meeting held on May 14, 2018

2. Review Consent Application/Correspondence

Public Deputations and consideration of consent applications will begin at 1:00 P.M

- 3. Other Business
- 4. Recess

5. Consideration of Consent Applications

1. File: LD 147/2017

Tabled: October 16, 2017

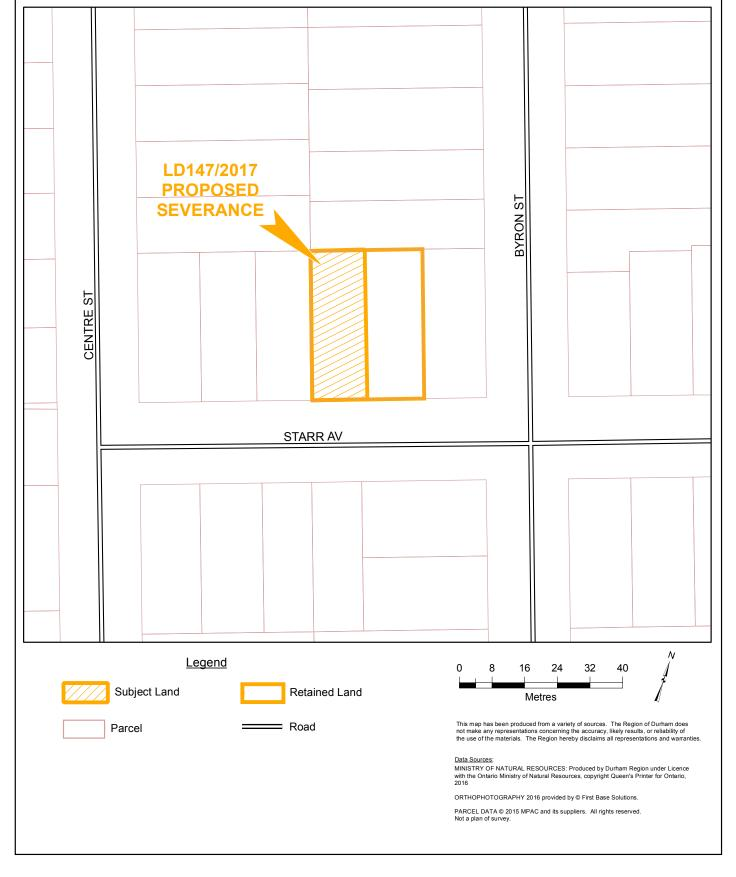
Owner: Liu, Zheng Lau, Hok Cheung Agent: Sovig, Rohan Location: Lot 27, Conc. 2

Town of Whitby

Consent to sever a 501 m2 residential lot, retaining a 499.8m2 residential lot. Existing dwelling to be demolished.

Land Division Application No: LD147/2017 Nature of Application: Proposed Severance of Land Municipality: Town of Whitby

Address: 202 Starr Avenue



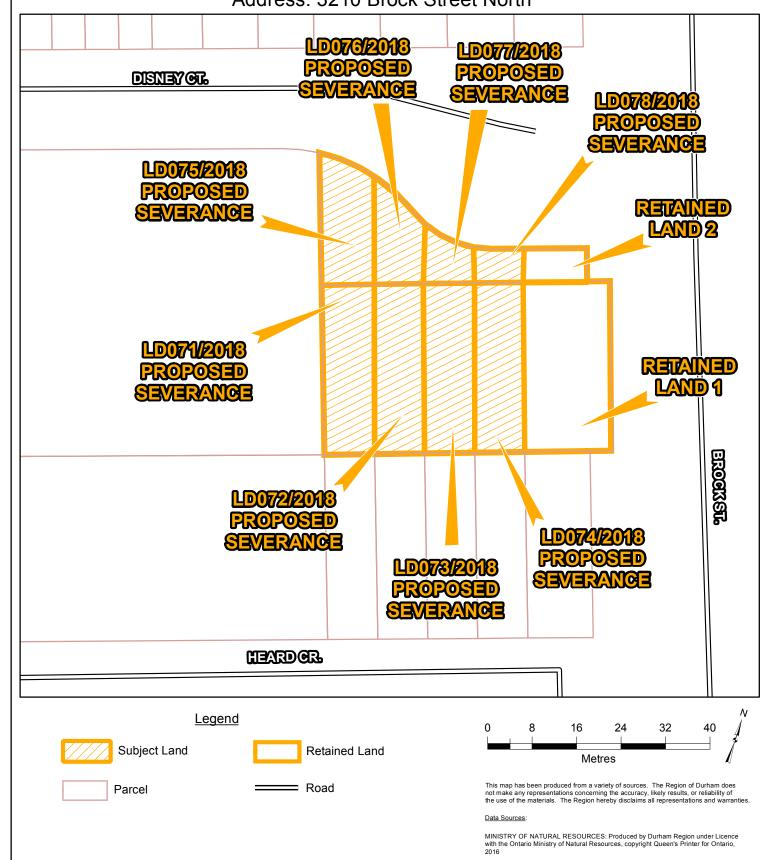
2. File: LD 071/2018

Owner: Powell, Lurline Agent: Thomas, Y. Nathan Location: Lot 27, Conc. 3

Town of Whitby

Consent to sever a 274.3 m2 residential parcel of land with an existing dwelling to be demolished, retaining a 1,304 m2 residential parcel of land.

Municipality: Whitby Address: 3210 Brock Street North




3. File: LD 072/2018

Owner: Powell, Lurline Agent: Thomas, Y. Nathan Location: Lot 27, Conc. 3

Town of Whitby

Consent to sever a 274.3 m2 residential parcel of land with an existing dwelling to be demolished, retaining a 1,029.7 m2 residential parcel of land.

Municipality: Whitby Address: 3210 Brock Street North




4. File: LD 073/2018

Owner: Powell, Lurline Agent: Thomas, Y. Nathan Location: Lot 27, Conc. 3

Town of Whitby

Consent to sever a 274.3 m2 residential parcel of land with an existing dwelling to be demolished, retaining a 755.4 m2 residential parcel of land.

Municipality: Whitby Address: 3210 Brock Street North




5. File: LD 074/2018

Owner: Powell, Lurline Agent: Thomas, Y. Nathan Location: Lot 27, Conc. 3

Town of Whitby

Consent to sever a 274.3 m2 residential parcel of land with an existing dwelling to be demolished, retaining a 481.1 m2 residential parcel of land.

Municipality: Whitby Address: 3210 Brock Street North



6. File: LD 075/2018


Owner: See Path Group Inc. Location: Lot 27, Conc. 3

Town of Whitby

Consent to sever a vacant 200.1 m2 residential parcel of land, retaining a vacant 345.3

m2 residential parcel of land.

Municipality: Whitby Address: 3210 Brock Street North




7. File: LD 076/2018

Owner: See Path Group Inc. Location: Lot 27, Conc. 3

Town of Whitby

Consent to sever a vacant 144.9 m2 residential parcel of land, retaining a vacant 200.4 m2 residential parcel of land.

Municipality: Whitby Address: 3210 Brock Street North




8. File: LD 077/2018

Owner: See Path Group Inc. Location: Lot 27, Conc. 3

Town of Whitby

Consent to sever a vacant 75.2 m2 residential parcel of land, retaining a vacant 125.2 m2 residential parcel of land.

Municipality: Whitby Address: 3210 Brock Street North




9. File: LD 078/2018

Owner: See Path Group Inc. Location: Lot 27, Conc. 3

Town of Whitby

Consent to sever a vacant 55.2 m2 residential parcel of land, retaining a vacant 70 m2 residential parcel of land.

Municipality: Whitby Address: 3210 Brock Street North



10. File: LD 079/2018

Owner: Pickell, Donald Rae

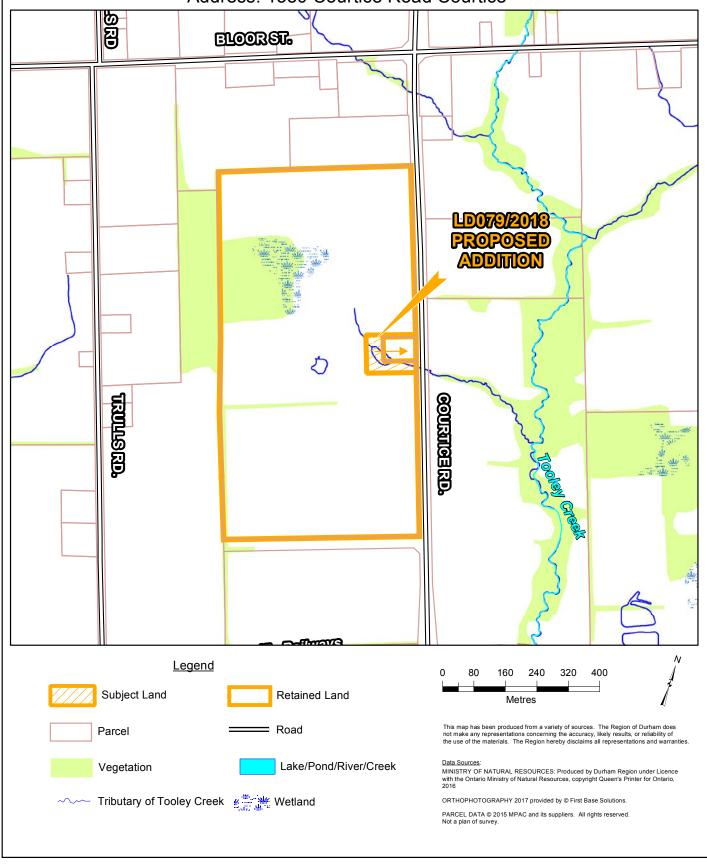
Pickell, Douglas Coyle, Shirley

Agent: Boychyn & Boychyn Location: Lot 29, Conc. 1 Mun. of Clarington (former Darlington)

Consent to add a vacant 7,417 m2 parcel of land to the East retaining a 45.479 ha agricultural parcel of land.

Land Division Application No: LD079/2018 Nature of Application: Proposed Addition of Land Municipality: Clarington

Address: 1350 Courtice Road Courtice

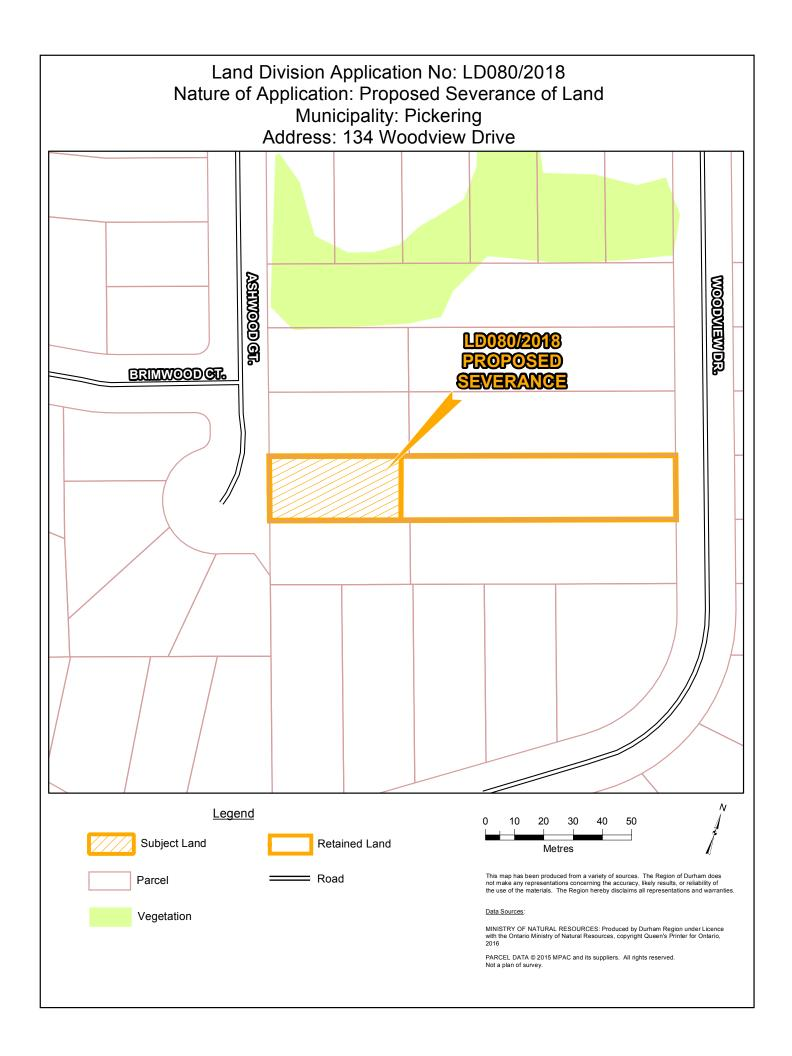


11. File: LD 080/2018

Owner: Williamson, Maureen

Agent: Murdoch, Ian Location: Lot 10 City of Pickering

Consent to sever a vacant 998.73 m2 residential parcel of land, retaining a 2,050.79 m2 residential parcel of land with an existing dwelling to remain.



12. File: LD 081/2018

Owner: Mansuri, Shukria

Amini, Abdul

Agent: Giddhe, Ramanpreet Kaur

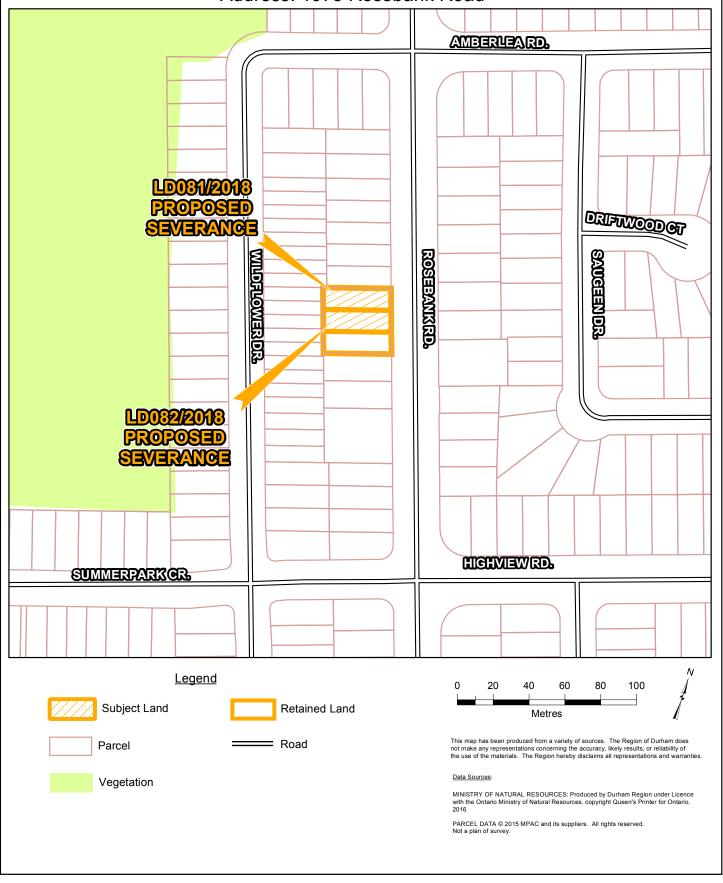
Location: Lot 31, Conc. 1

City of Pickering

Consent to sever a vacant 462.86 m2 residential parcel of land, retaining a vacant

924.97 m2 residential parcel of land. **Note: Location Map on next page**

Municipality: Pickering Address: 1978 Rosebank Road



13. File: LD 082/2018

Owner: Mansuri, Shukria

Amini, Abdul

Agent: Giddhe, Ramanpreet Kaur


Location: Lot 31, Conc. 1

City of Pickering

Consent to sever a vacant 462.48 m2 residential parcel of land, retaining a vacant 462.4

m2 residential parcel of land.

Municipality: Pickering Address: 1978 Rosebank Road



14. File: LD 083/2018

Owner: Thibault, Jennifer

Thibault, Reuben Agent: GHD

Location: Lot 16, Conc. 5

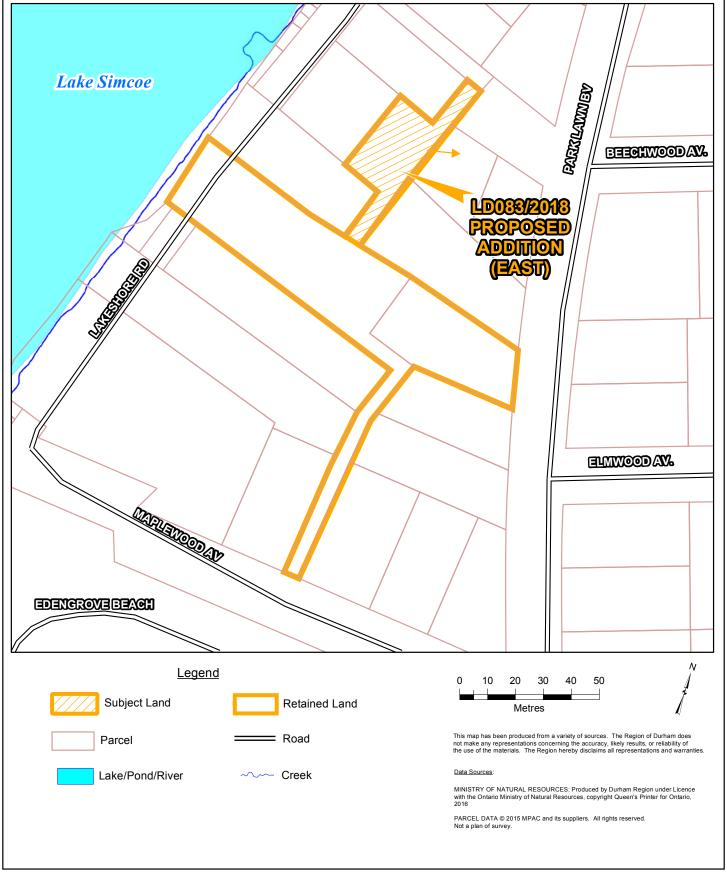
Twp. of Brock (former Thorah)

Consent to add a vacant 910.7 m2 residential parcel of land to the East, retaining a 4,309.5 m2 of residential parcel of land with an existing dwelling.

Land Division Application No: LD083/2018 Nature of Application: Proposed Addition of Land

Municipality: Brock

Address: Part Lot 16, Concession 5, Thorah



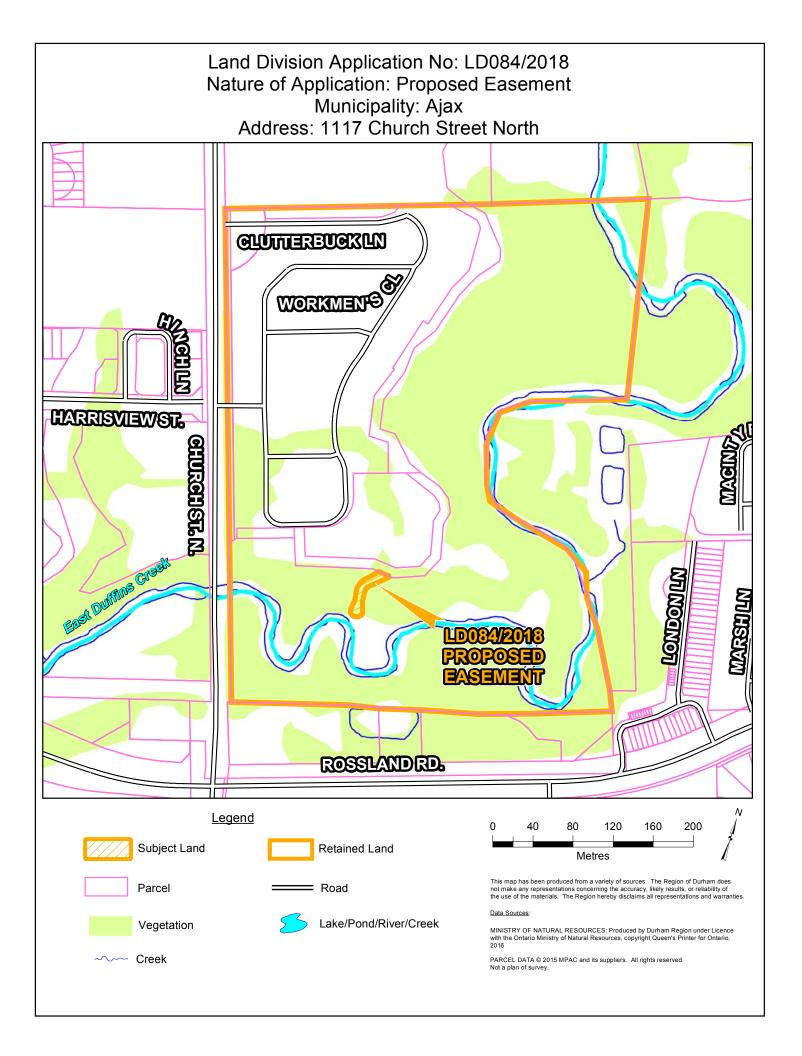
15. File: LD 084/2018

Owner: Cougs (Worksmans) Ltd.

Location: Lot 14, Conc. 3

Town of Ajax

Consent to grant a storm water management pond outfall easement over a 0.050 ha parcel of land in favour of the properties to the North, retaining a 17.88 ha vacant residential parcel of land.



16. File: LD 085/2018

Owner: J. B Hospitality Realty Inc.

Malhotra, Suresh Agent: Comanage Ltd. Location: Lot 7, Conc. 2

Town of Ajax

Consent to sever a vacant 0.897 ha commercial parcel of land, retaining a vacant 2.677 ha commercial parcel of land for future development.

Land Division Application No: LD085, LD086 and LD087_2018 Nature of Application: Proposed Severance of Land Municipality: Ajax Address: 575 Harwood Avenue North KEENSFORDOW MONKER KERRISONDR Legend 120 150 Subject Land Retained Land Metres This map has been produced from a variety of sources. The Region of Durham does Road Parcel not make any representations concerning the accuracy, likely results, or reliability of the use of the materials. The Region hereby disclaims all representations and warranties Vegetation Data Sources: - Wetland MINISTRY OF NATURAL RESOURCES: Produced by Durham Region under Licence with the Ontario Ministry of Natural Resources, copyright Queen's Printer for Ontario, 2016 ~~~ Creek Lake/Pond/River PARCEL DATA @ 2015 MPAC and its suppliers. All rights reserved.

17. File: LD 086/2018

Owner: J. B Hospitality Realty Inc.

Malhotra, Suresh Agent: Comanage Ltd. Location: Lot 7, Conc. 2

Town of Ajax

Consent to sever a vacant 0.857 ha commercial parcel of land, retaining a vacant 2.677 ha commercial parcel of land for future development.

Land Division Application No: LD085, LD086 and LD087_2018 Nature of Application: Proposed Severance of Land Municipality: Ajax Address: 575 Harwood Avenue North KEENSFORDOW MONKER KERRISONDR Legend 120 150 Subject Land Retained Land Metres This map has been produced from a variety of sources. The Region of Durham does Road Parcel not make any representations concerning the accuracy, likely results, or reliability of the use of the materials. The Region hereby disclaims all representations and warranties Vegetation Data Sources: - Wetland MINISTRY OF NATURAL RESOURCES: Produced by Durham Region under Licence with the Ontario Ministry of Natural Resources, copyright Queen's Printer for Ontario, 2016 ~~~ Creek Lake/Pond/River PARCEL DATA @ 2015 MPAC and its suppliers. All rights reserved.

18. File: LD 087/2018

Owner: J. B Hospitality Realty Inc.

Malhotra, Suresh Agent: Comanage Ltd. Location: Lot 7, Conc. 2

Town of Ajax

Consent to grant an access easement over a 2.677 ha parcel of land. **Note: Location Map on next page**

Land Division Application No: LD085, LD086 and LD087_2018 Nature of Application: Proposed Severance of Land Municipality: Ajax Address: 575 Harwood Avenue North KEENSFORDOW MONKER KERRISONDR Legend 120 150 Subject Land Retained Land Metres This map has been produced from a variety of sources. The Region of Durham does Road Parcel not make any representations concerning the accuracy, likely results, or reliability of the use of the materials. The Region hereby disclaims all representations and warranties Vegetation Data Sources: - Wetland MINISTRY OF NATURAL RESOURCES: Produced by Durham Region under Licence with the Ontario Ministry of Natural Resources, copyright Queen's Printer for Ontario, 2016 ~~~ Creek Lake/Pond/River PARCEL DATA @ 2015 MPAC and its suppliers. All rights reserved.

6. Date of Next Meeting

7. Adjournment