Land Division Committee Agenda - Monday, November 5, 2018

Page 1



The Regional Municipality of Durham Land Division Committee Meeting Monday, November 5, 2018

1:00 P.M

Lower Level Boardroom (LL-C) Regional Headquarters Building 605 Rossland Road East, Whitby

Notice to Individuals Regarding the Collection, Use and Disclosure of Personal Information:

Written correspondence submitted in paper copy or electronically to Regional Council or Committees, including personal information such as home address, telephone number and email address, will become part of the public record. It will be collected and maintained for the purposes of creating a record and may be available to the general public pursuant to the Municipal Act, 2001 and any other relevant Acts. References in oral submissions made by delegations will also become part of the public record. Questions about this collection of information should be addressed to the Regional Clerk - Director of Legislative Services, Corporate Services Department.

1. Adoption of Minutes

Land Division Committee meeting held on October 15, 2018

2. Review Consent Application/Correspondence

Public Deputations and consideration of consent applications will begin at 1:00 P.M.

- 3. Other Business
- 4. Recess

5. Consideration of Consent Applications

1. File: LD 135/2018

Owner: Bosnjak, Milica

Kraljevic, Luka Bosnjak, Marko

Agent: Kraljevic, Vladimir

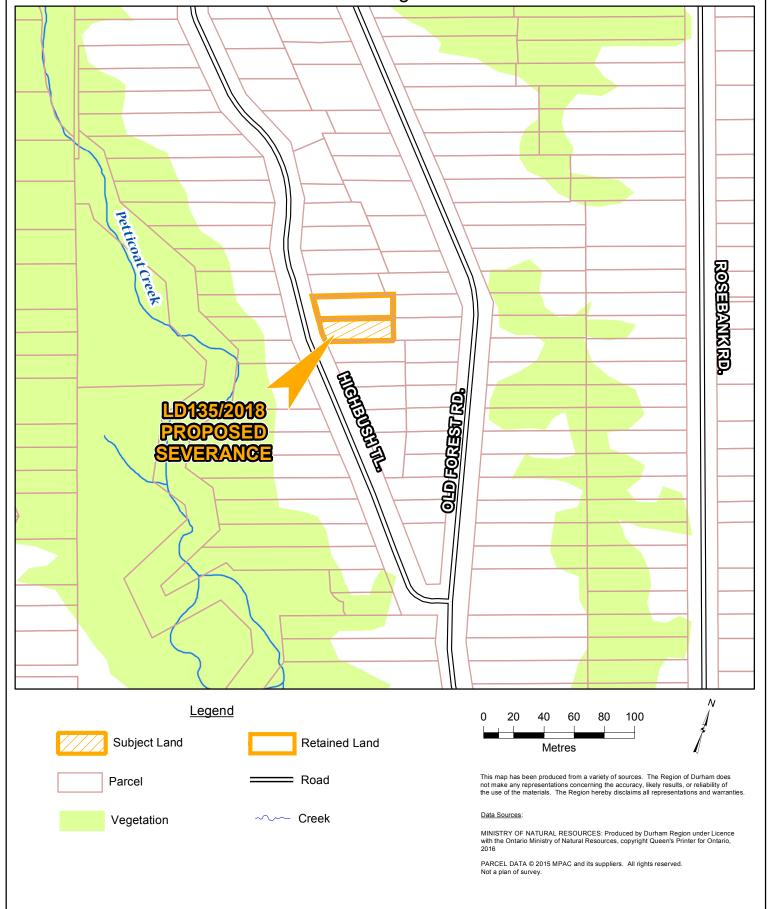
Location: Part Lot 1, Conc. Range 3

City of Pickering

Consent to sever a vacant 1,044 m2 residential parcel of land, retaining a 1,043 m2 residential parcel of land with an existing dwelling to be demolished.

Land Division Application No: LD135/2018 Nature of Application: Proposed Severance of Land Municipality: City of Pickering

Address: 1441 Highbush Trail



2. File: LD 136/2018

Owner: Veltri and Son Limited

Agent: Veltri, Fay

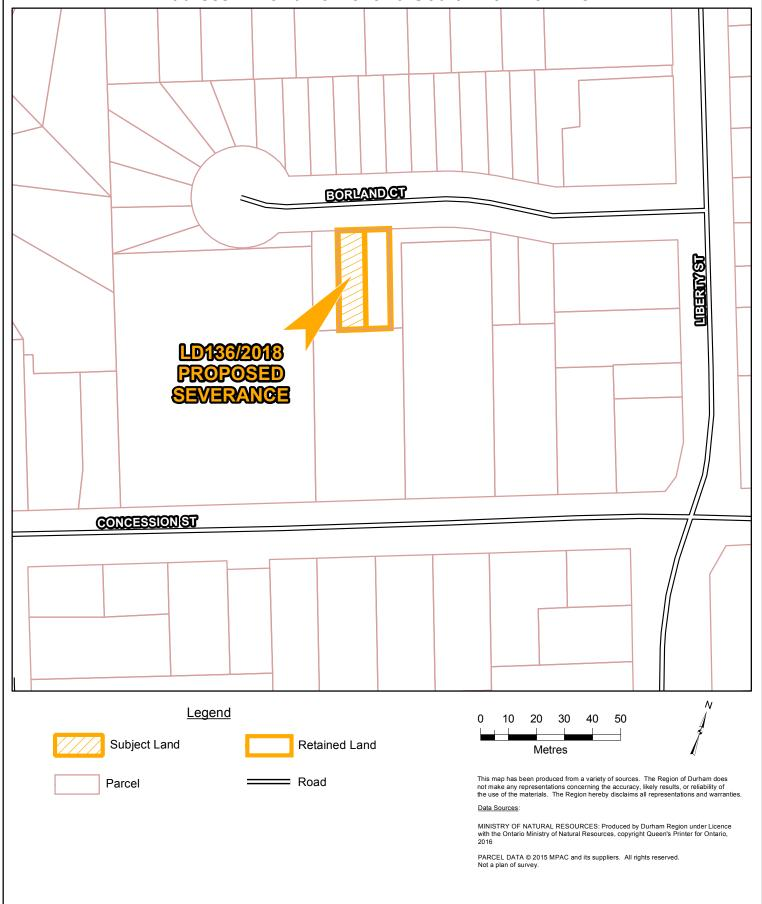
Location: Lot 11, Conc. 2 Mun. of Clarington

Consent to sever a vacant 320.6 m2 residential parcel of land, retaining a vacant

285.1m2 residential parcel of land. Note: Location Map on next page

Land Division Application No: LD136/2018 Nature of Application: Proposed Severance of Land Municipality: Clarington

Address: 27 and 29 Borland Court - Bowmanville



3. File: LD 137/2018

Owner: McFarland, Brendan Kenneth

McFarland, Renee Nicole Agent: WeirFoulds LLP

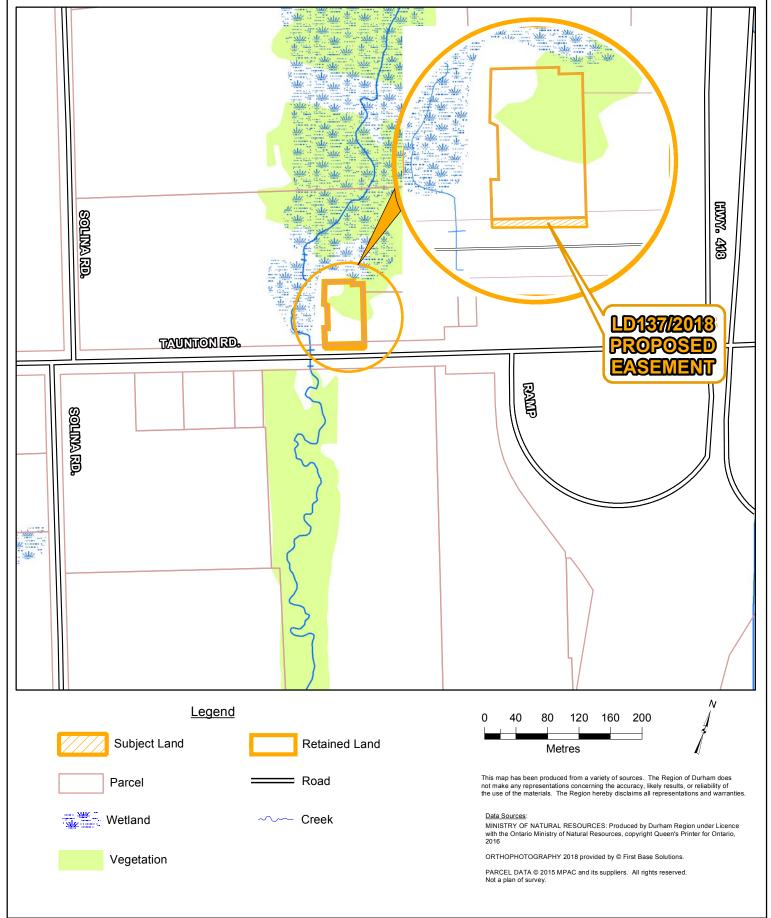
Location: Part Lot 24, Conc. 5

Mun. of Clarington

Consent to grant a 250.1 m2 access easement.

Land Division Application No: LD137/2018
Nature of Application: Proposed Easement
Municipality: Clarington

Address: 1994 Taunton Road East



4. File: LD 138/2018

Owner: Spasojevic, Suzana

Chapman, G. Bruce

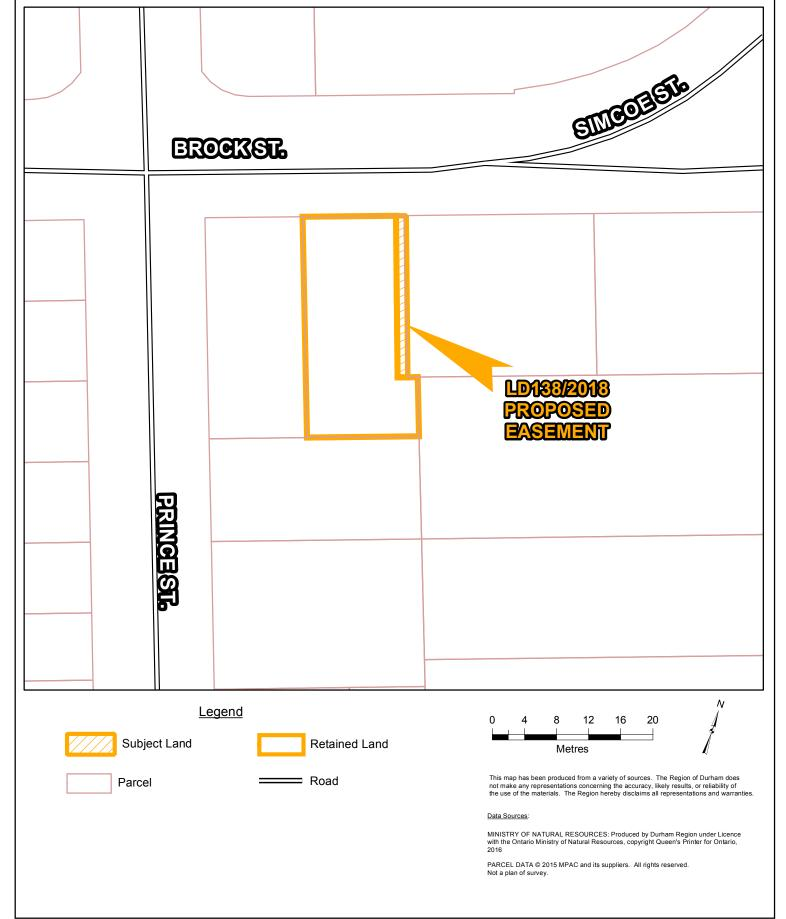
Agent: Edwards, Kristopher

Location: Part Lot 1 City of Oshawa

Consent to grant a 19.2 m2 access easement in favor of the lands to the east, retaining a 322 m2 commercial parcel of land.

Land Division Application No: LD138/2018 Nature of Application: Proposed Easement Municipality: City of Oshawa

Address: 19 Brock Street West



5. File: LD 139/2018

Owner: Cornerstone Community Association Durham Inc.

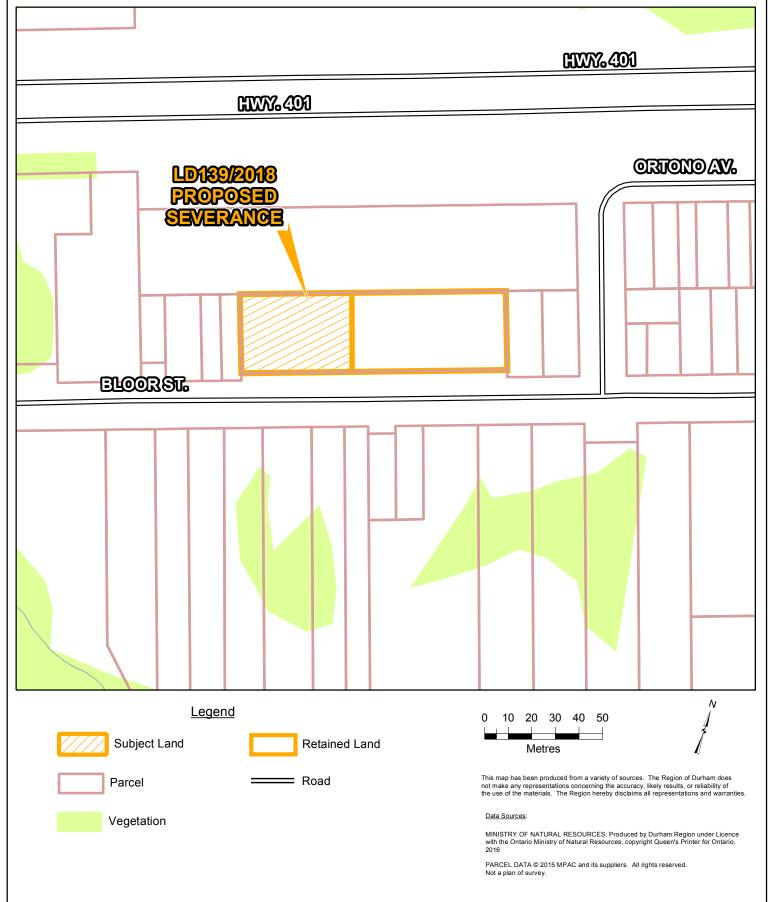
Agent: Tim Welch Consulting Location: Part Lot 7, Conc. 1

City of Oshawa

Consent to sever a vacant 0.132 ha residential parcel of land, retaining a 0.189 ha residential parcel of land with an existing apartment building.

Land Division Application No: LD139 /2018 Nature of Application: Proposed Severance Municipality: City of Oshawa

Address: 454 Bloor Street



6. File: LD 140/2018

Owner: Cornerstone Community Association Durham Inc.

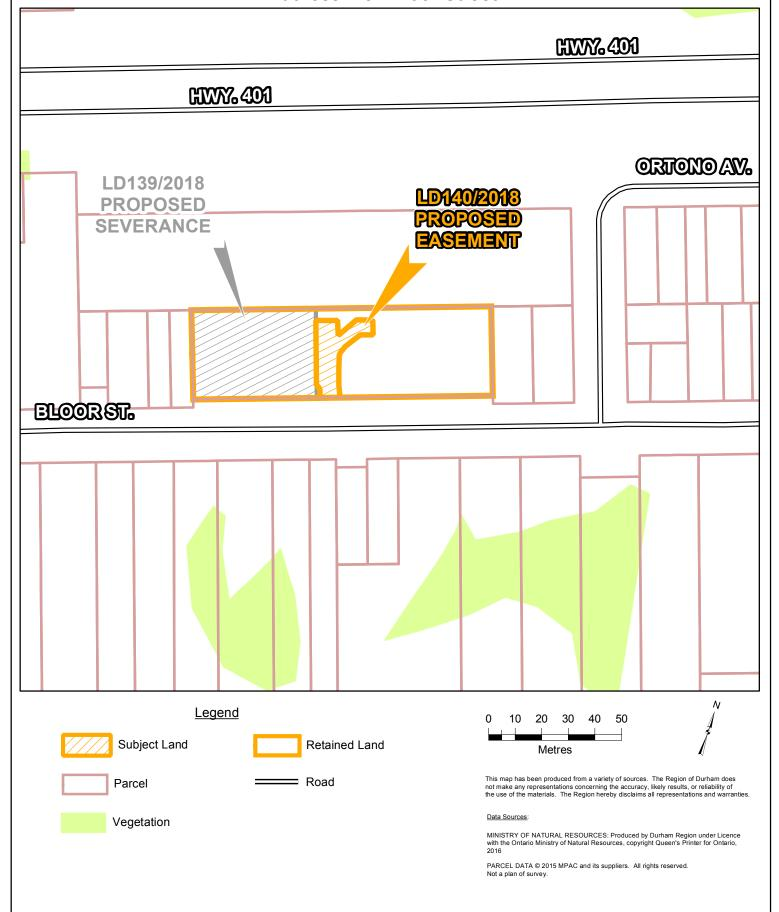
Agent: Tim Welch Consulting Location: Part Lot 7, Conc. 1

City of Oshawa

Consent to grant a 0.046 ha reciprocal vehicular easement in favor of the properties to the west and east, retaining a 0.275 ha residential parcel of land.

Land Division Application No: LD140 /2018
Nature of Application: Proposed Easement
Municipality: City of Oshawa

Address: 454 Bloor Street



7. File: LD 141/2018

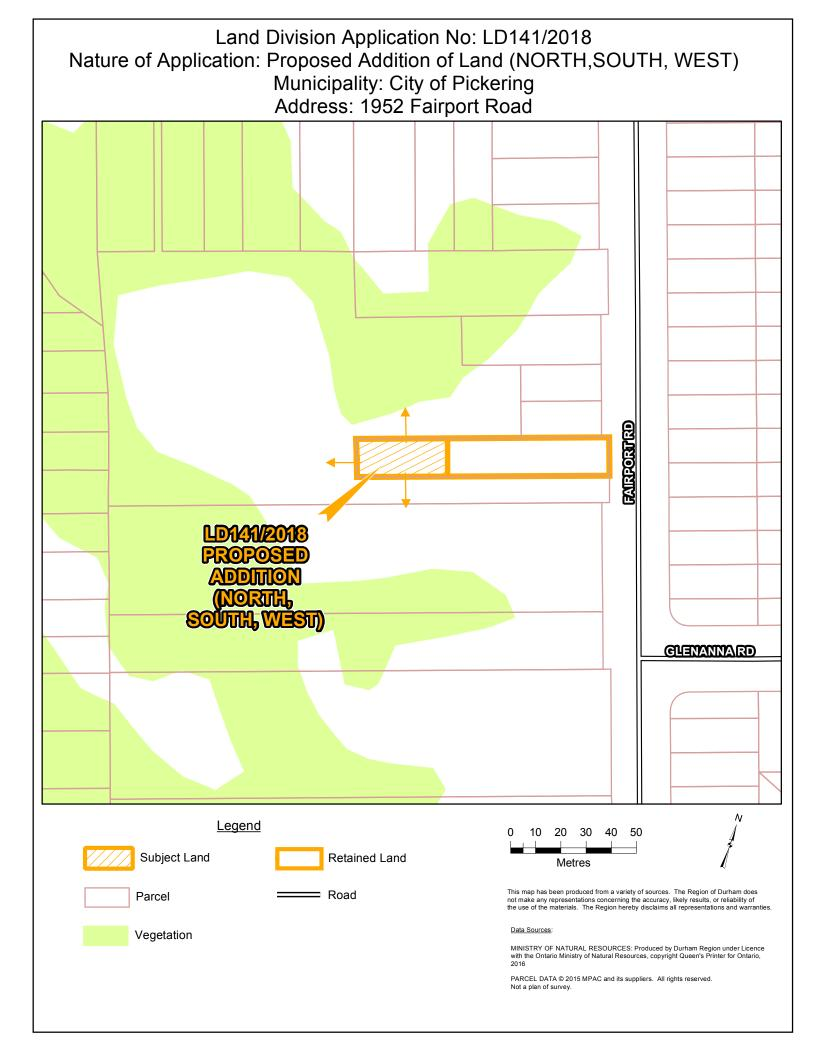
Owner: Arndt, Kenneth Peter Greer, Bernadette Anne

Agent: Brian Moss & Associates Ltd.

Location: Lot 27, Conc. 1

City of Pickering

Consent to add a vacant 0.055 ha residential parcel of land to the north, south and east, retaining a 0.098 ha residential parcel of land with an existing dwelling to remain. **Note: Location Map on next page**



8. File: LD 142/2018

Owner: 10046043 Canada Inc. Agent: Brian Moss & Associates Ltd.

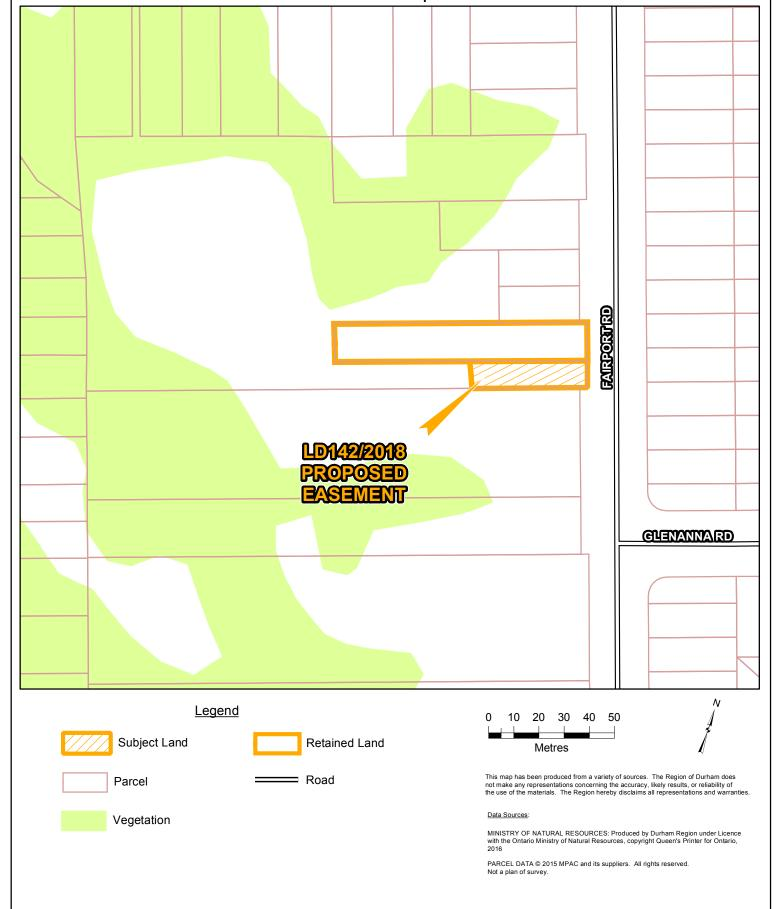
Location: Part Lot 14, Conc. 1

City of Pickering

Consent to grant a 0.053 ha blanket access easement in favor of the lands to the north.

Land Division Application No: LD142/2018 Nature of Application: Proposed Easement Municipality: City of Pickering

Address: 1952 Fairport Road



9. File: LD 143/2018

Owner: Wang, Cheng Hong

Agent: Brian Moss & Associates Ltd.

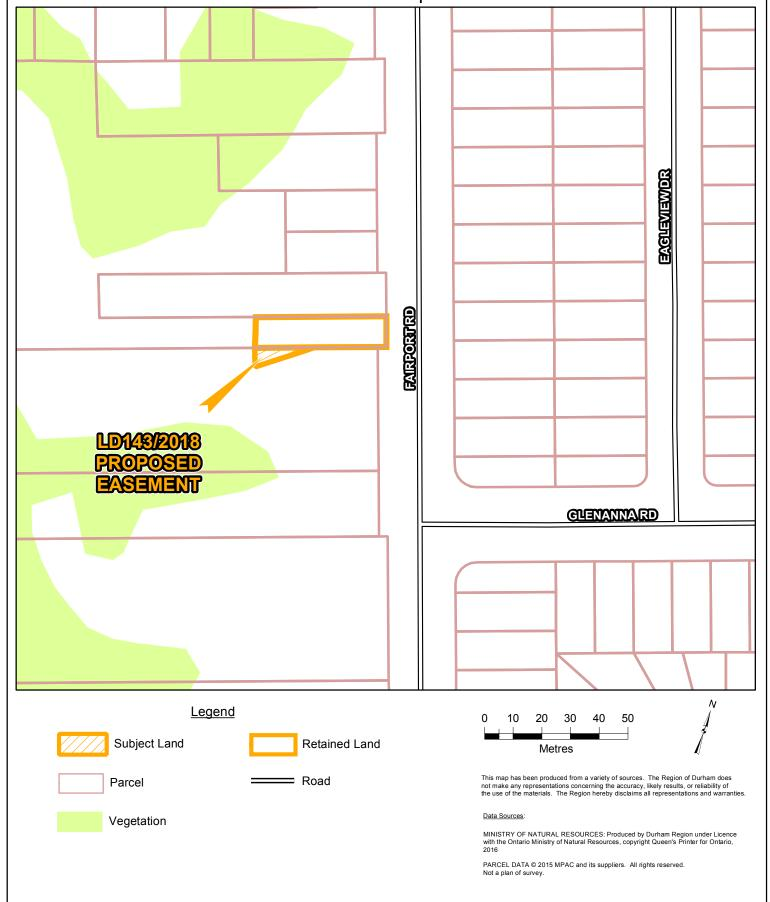
Location: Part Lot 29, Conc. 1

City of Pickering

Consent to grant a 0.004 ha easement in favor of the property to the north, retaining a 0.396 ha residential parcel of land.

Land Division Application No: LD143/2018 Nature of Application: Proposed Easement Municipality: City of Pickering

Address: 1952 Fairport Road



10. File: LD 144/2018

Owner: 1613539 Ontario Inc.

Agent: Bousfields Inc.

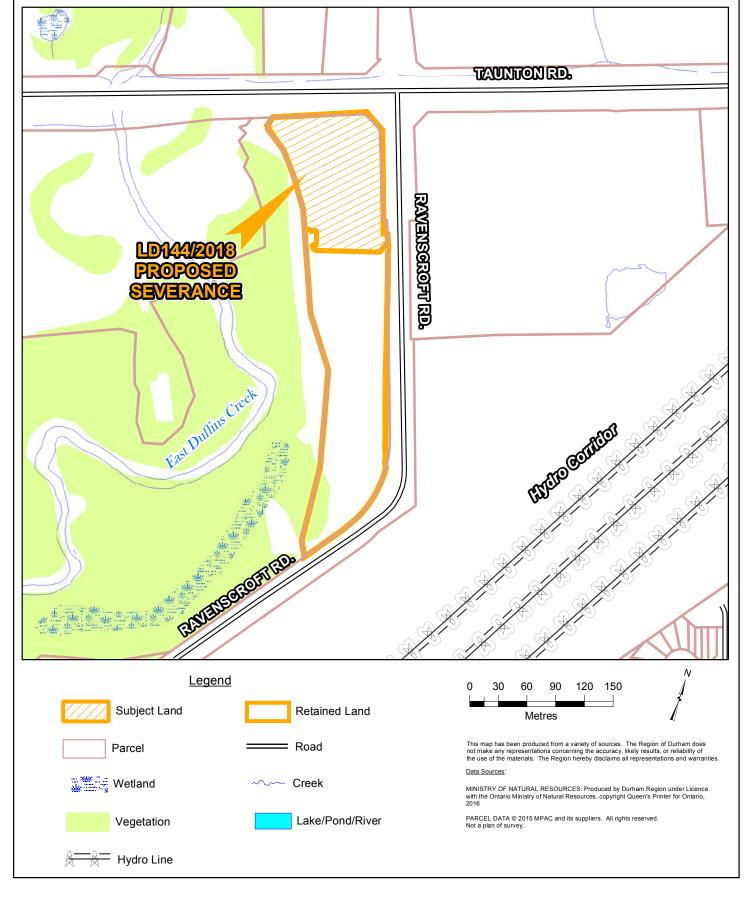
Location: Part Lot 12, Conc. 3

Town of Ajax

Consent to sever a vacant 1.27 ha residential parcel of land, retaining a 2.195 ha residential parcel of land.

Land Division Application No: LD144/2018 Nature of Application: Proposed Severance of Land Municipality: Town of Ajax

Address: 361 Taunton Road West



11. File: LD 145/2018

Owner: 1613539 Ontario Inc.

Agent: Bousfields Inc.

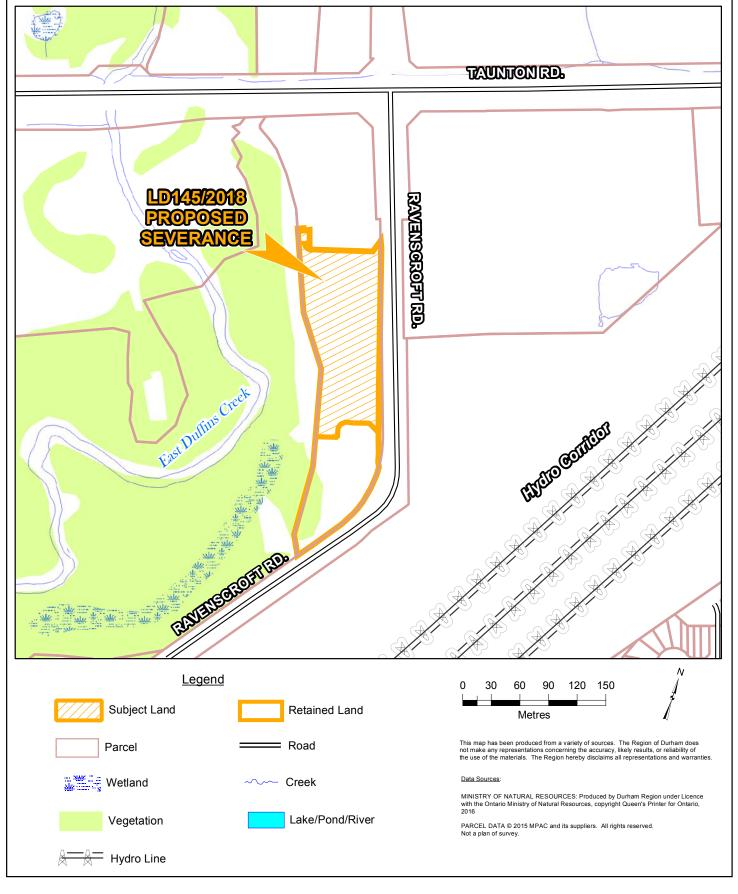
Location: Part Lot 12, Conc. 3

Town of Ajax

Consent to sever a vacant 1.413 ha residential parcel of land, retaining a vacant 0.782 ha residential parcel of land.

Land Division Application No: LD145/2018 Nature of Application: Proposed Severance of Land Municipality: Town of Ajax

Address: 361 Taunton Road West



12. File: LD 146/2018

Owner: 1613539 Ontario Inc.

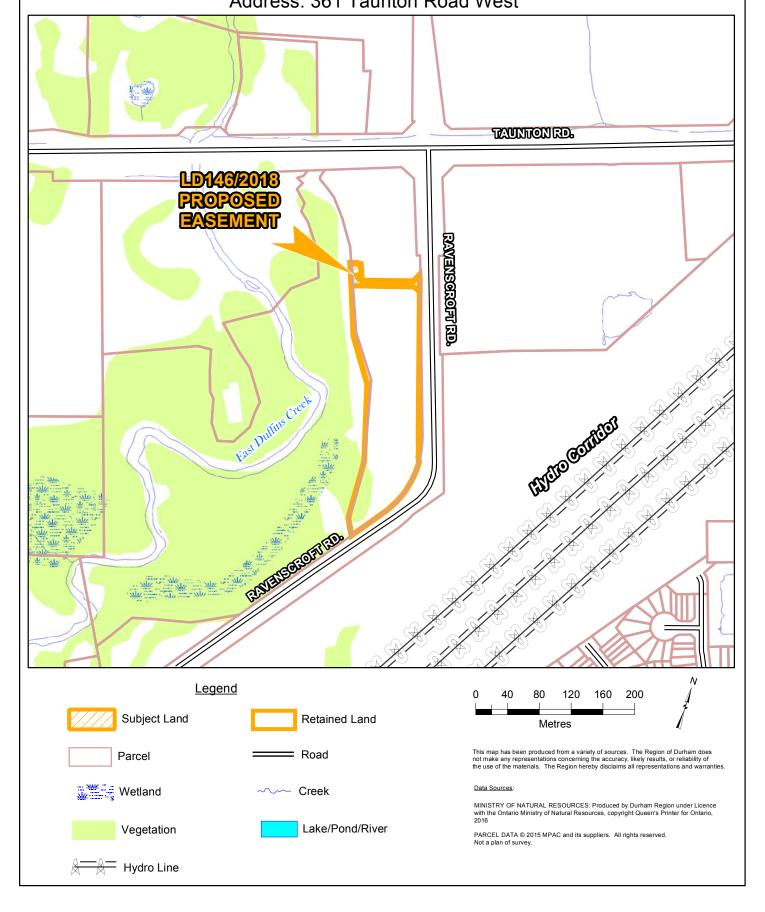
Agent: Bousfields Inc.

Location: Part Lot 12, Conc. 3

Town of Ajax

Consent to grant a 0.091 ha access easement in favor of the property to the north, retaining a 2.104 ha residential parcel of land.

Land Division Application No: LD146/2018
Nature of Application: Proposed Easement
Municipality: Town of Ajax
Address: 361 Taunton Road West



13. File: LD 147/2018

Owner: 1613539 Ontario Inc.

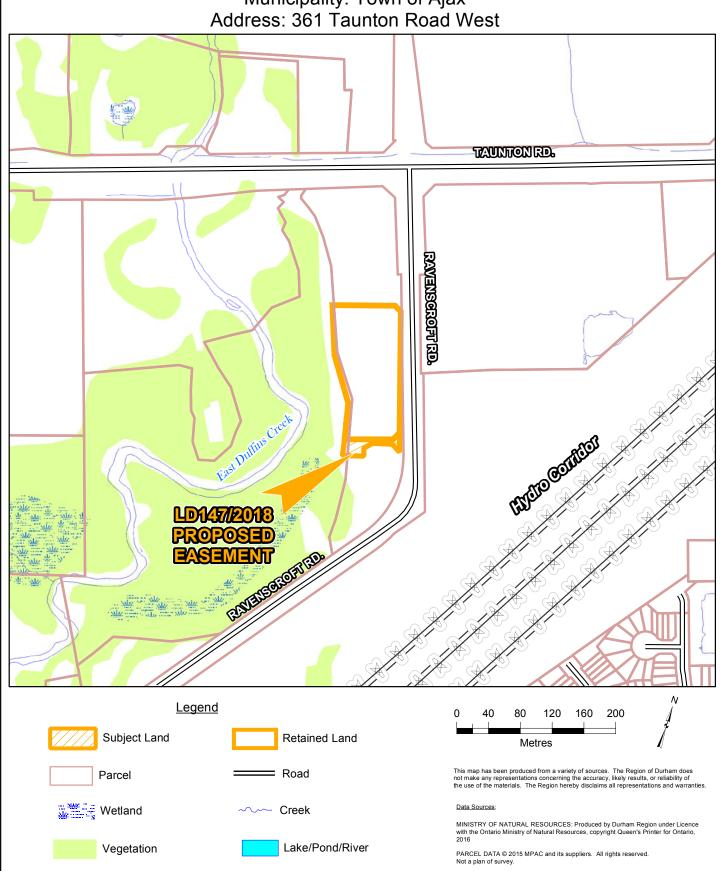
Agent: Bousfields Inc.

Location: Part Lot 12, Conc. 3

Town of Ajax

Consent to grant a 0.93 ha access easement in favor of the property to the south, retaining a 1.32 ha residential parcel of land.

Land Division Application No: LD147/2018
Nature of Application: Proposed Easement
Municipality: Town of Ajax



Hydro Line

- 6. Date of Next Meeting: December 10, 2018
- 7. Adjournment