

# The Regional Municipality of Durham Land Division Committee Meeting Monday, March 18, 2019

# 1:00 P.M

# Council Chambers Regional Headquarters Building 605 Rossland Road East, Whitby

Notice to Individuals Regarding the Collection, Use and Disclosure of Personal Information:

Written correspondence submitted in paper copy or electronically to Regional Council or Committees, including personal information such as home address, telephone number and email address, will become part of the public record. It will be collected and maintained for the purposes of creating a record and may be available to the general public pursuant to the Municipal Act, 2001 and any other relevant Acts. References in oral submissions made by delegations will also become part of the public record. Questions about this collection of information should be addressed to the Regional Clerk - Director of Legislative Services, Corporate Services Department.

## 1. Adoption of Minutes

Land Division Committee meeting held on February 11, 2019

## 2. Review Consent Application/Correspondence

Public Deputations and consideration of consent applications will begin at 1:00 P.M

#### 3. Other Business

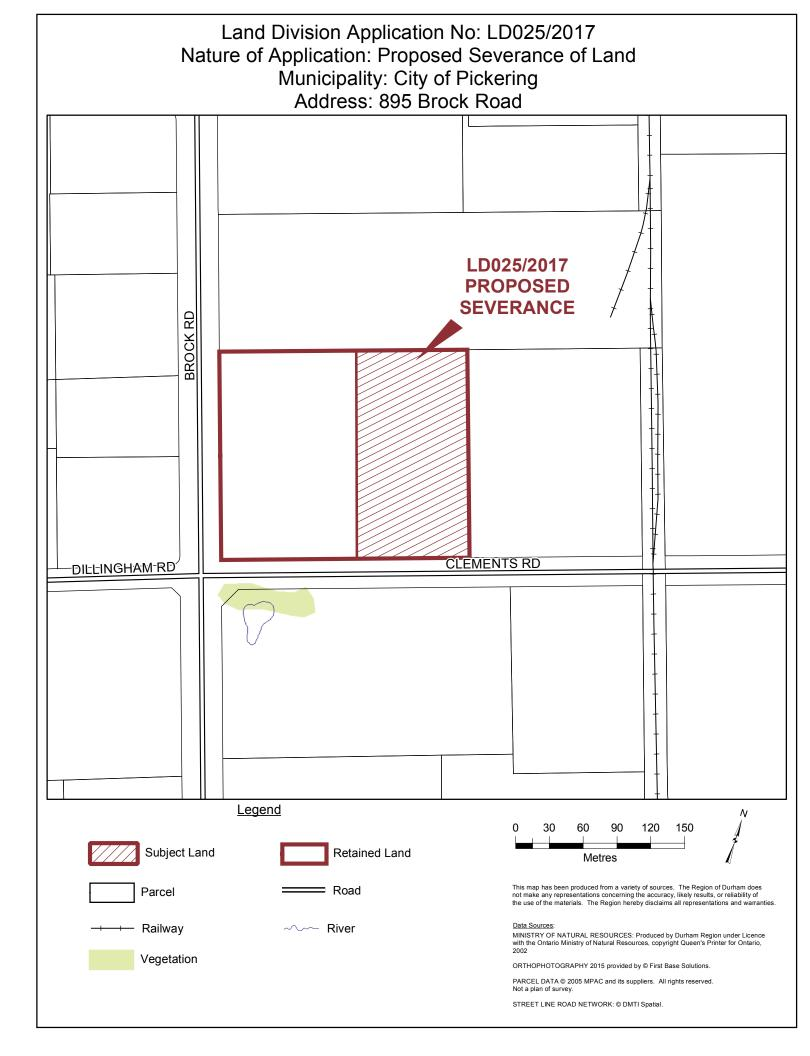
4. Recess

# 5. Consideration of Consent Applications

1. File: LD 025/2017

Tabled: March 20, 2017 Owner: Krink Corporation Agent: Brumley, Aston Location: Lot 18, Conc. BF City of Pickering

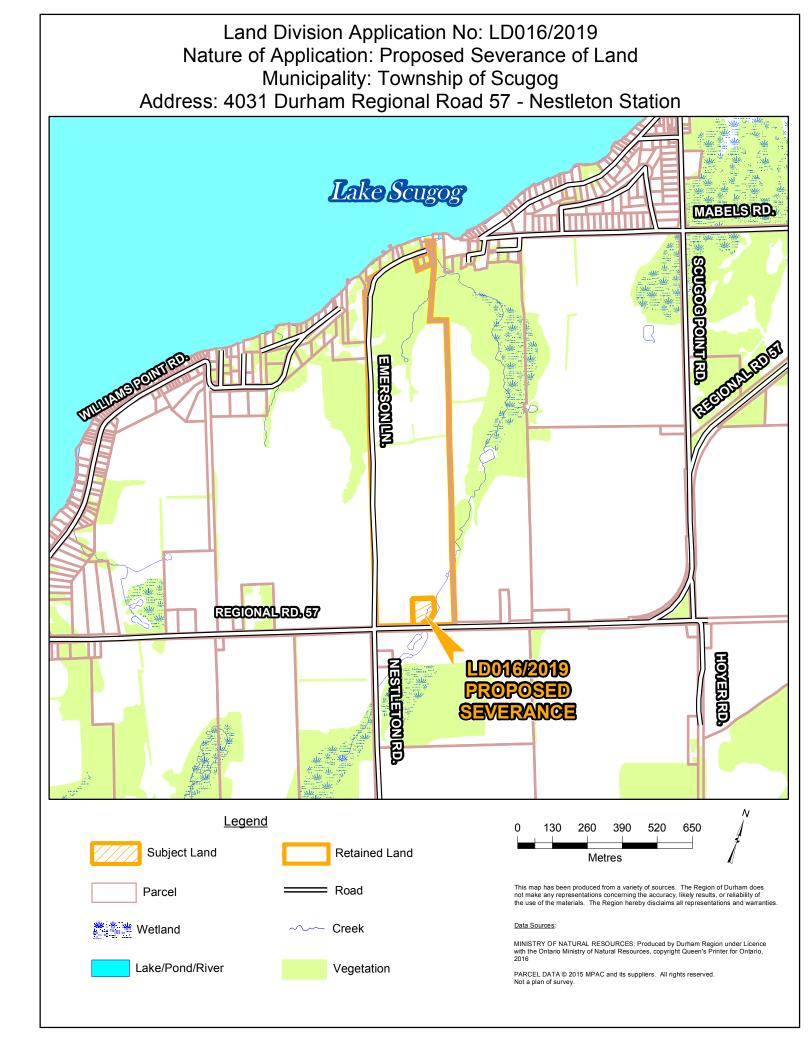
Consent to sever a 1.8456 hectare industrial parcel of land, retaining a 2.2165 hectare industrial parcel of land with an existing building to remain. **Note: Location Map on next page** 



#### 2. File: LD 016/2019

Owner: Youngfield Farms Limited Agent: Clark Consulting Services Location: Lot Pt Lot 17, Conc. 9 Twp. of Scugog

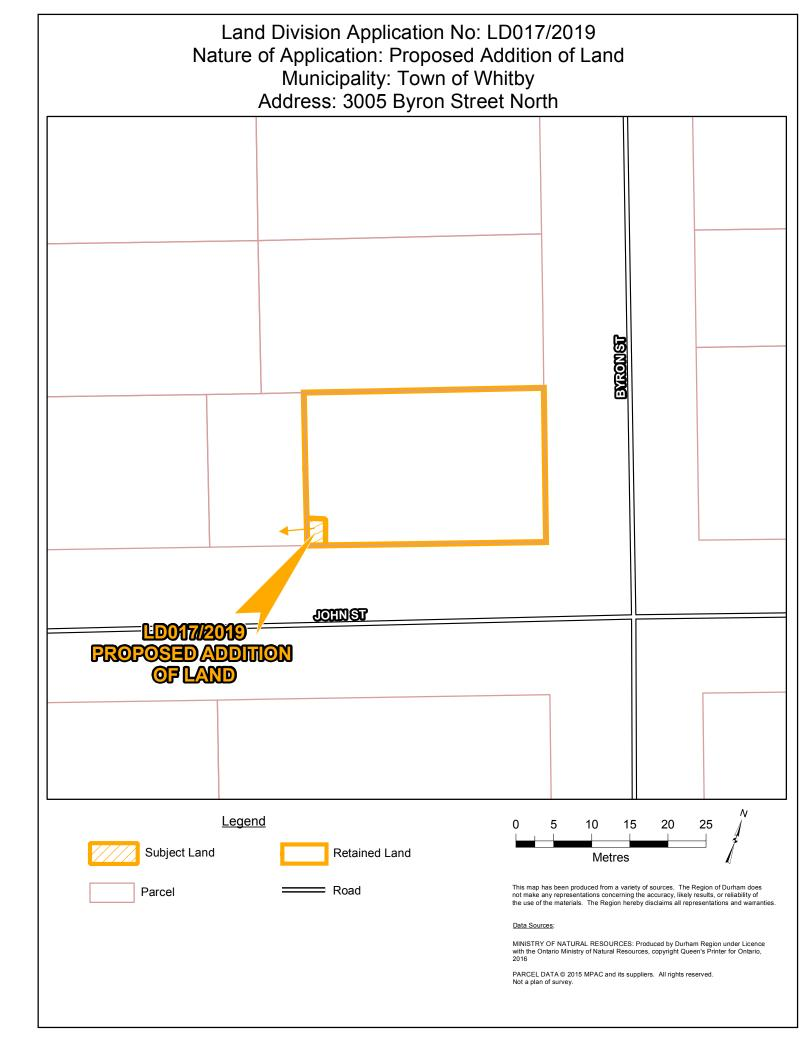
Consent to sever a 0.725 ha non-fam related rural residential parcel of land, retaining a 37.28 ha agricultural parcel of land. Application is for a surplus farm dwelling. **Note: Location Map on next page** 



#### 3. File: LD 017/2019

Owner: Beckett, Martyn Beckett, Catherine Agent: Beckett, Catherine Location: Lot 27, Conc. 2 Town of Whitby

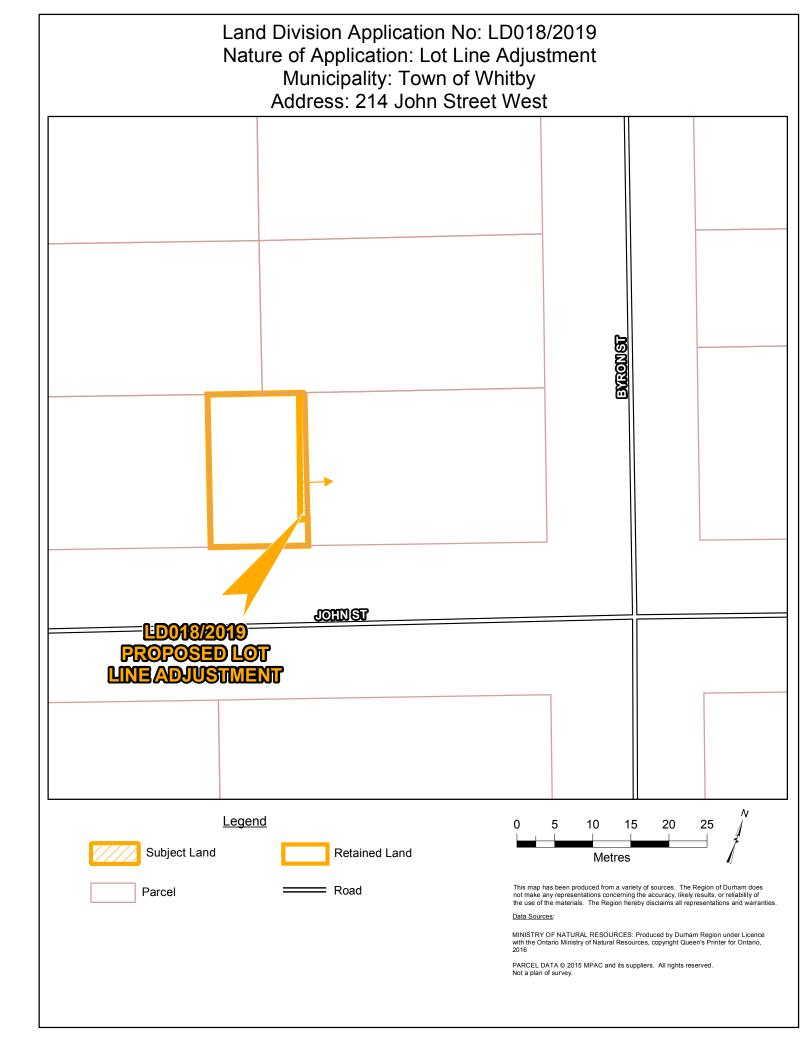
Consent to add a vacant 9.8 m2 residential parcel of land to the West, retaining a 645.9 m2 residential parcel of land with an existing dwelling to remain. **Note: Location Map on next page** 



#### 4. File: LD 018/2019

Owner: Dimagiba, Miko Location: Lot 27, Conc. 2 Town of Whitby

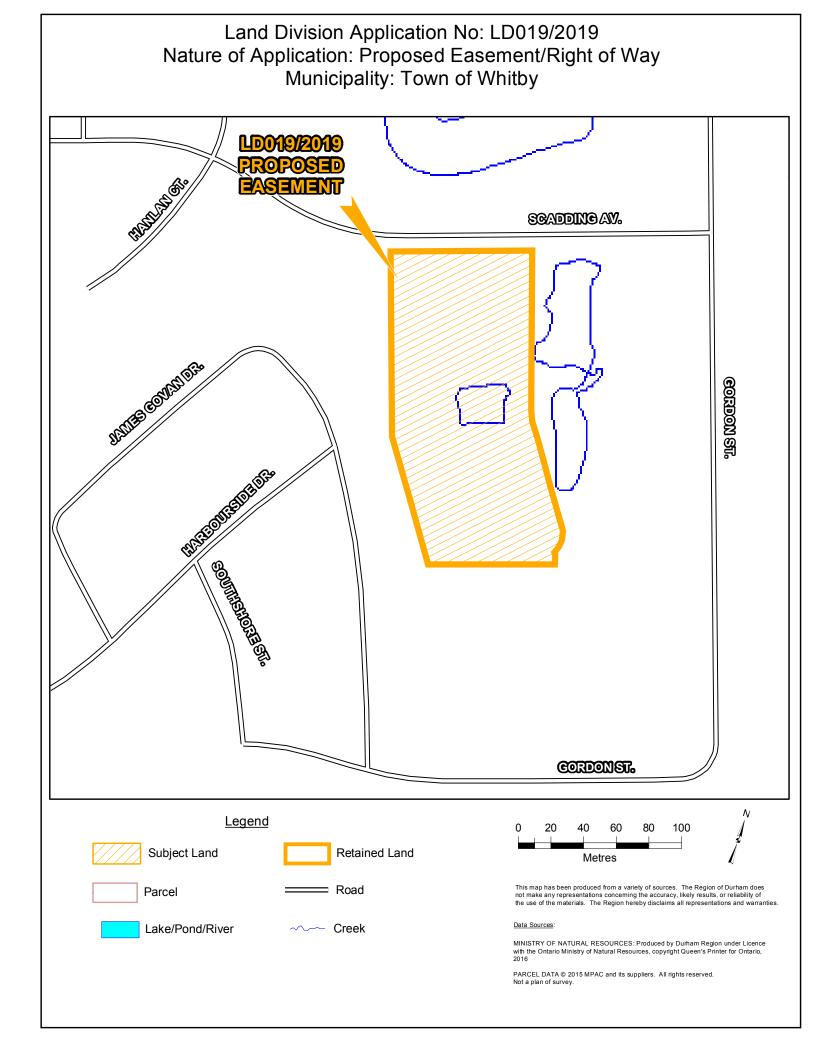
Consent to add a vacant 12.7 m2 residential parcel of land to the east, retaining a 285.2 m2 residential parcel of land with an existing dwelling to remain. **Note: Location Map on next page** 



#### 5. File: LD 019/2019

Owner: Gordon Scadding Development Ltd. Agent: The Biglieri Group Ltd. Location: Lot 29, Conc. BFC Town of Whitby

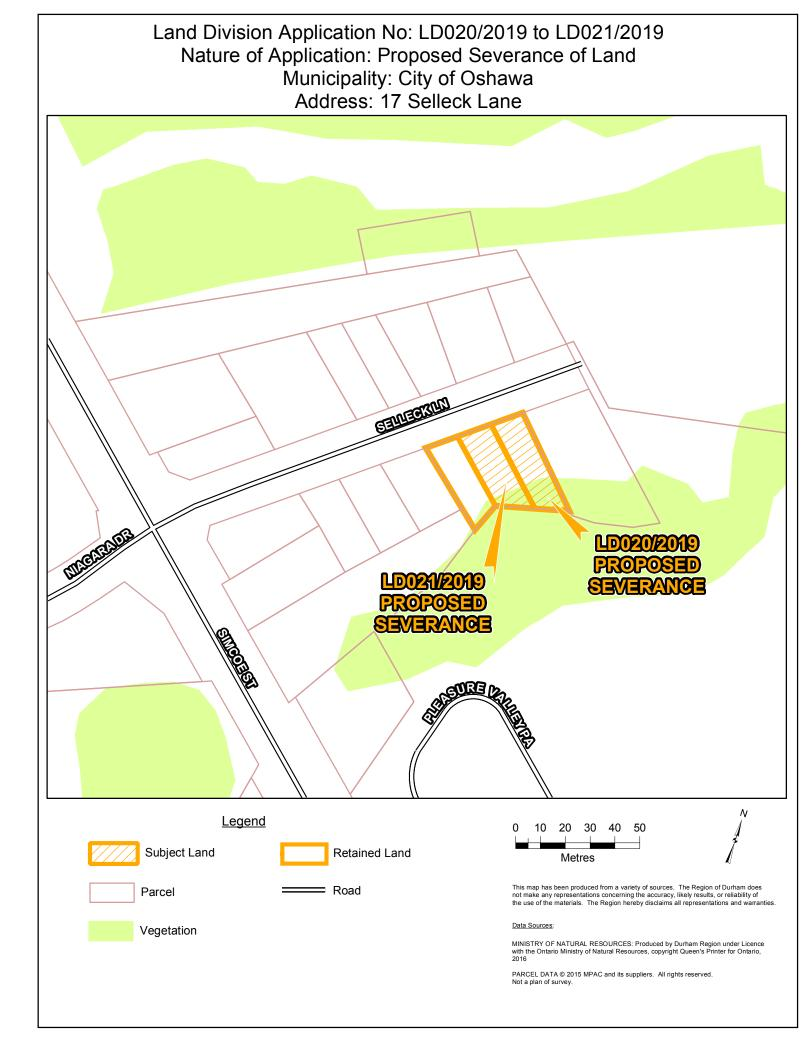
Consent to grant a 1.771 ha access easement in favour of the property to the west, retaining, retaining a vacant 1.677 ha residential parcel of land. **Note: Location Map on next page** 



## 6. File: LD 020/2019

Owner: Raponi, Daniel Giordano, Frank Location: Lot Pt Lot 11, Conc. 4 City of Oshawa (former Whitby East)


Consent to sever a 533.3 m2 residential parcel of land, retaining a 455.1 m2 residential parcel of land with an existing dwelling to be demolished. **Note: Location Map on next page** 



## 7. File: LD 021/2019

Owner: Raponi, Daniel Giordano, Frank Location: Lot Pt Lot 11, Conc. 4 City of Oshawa (former Whitby East)

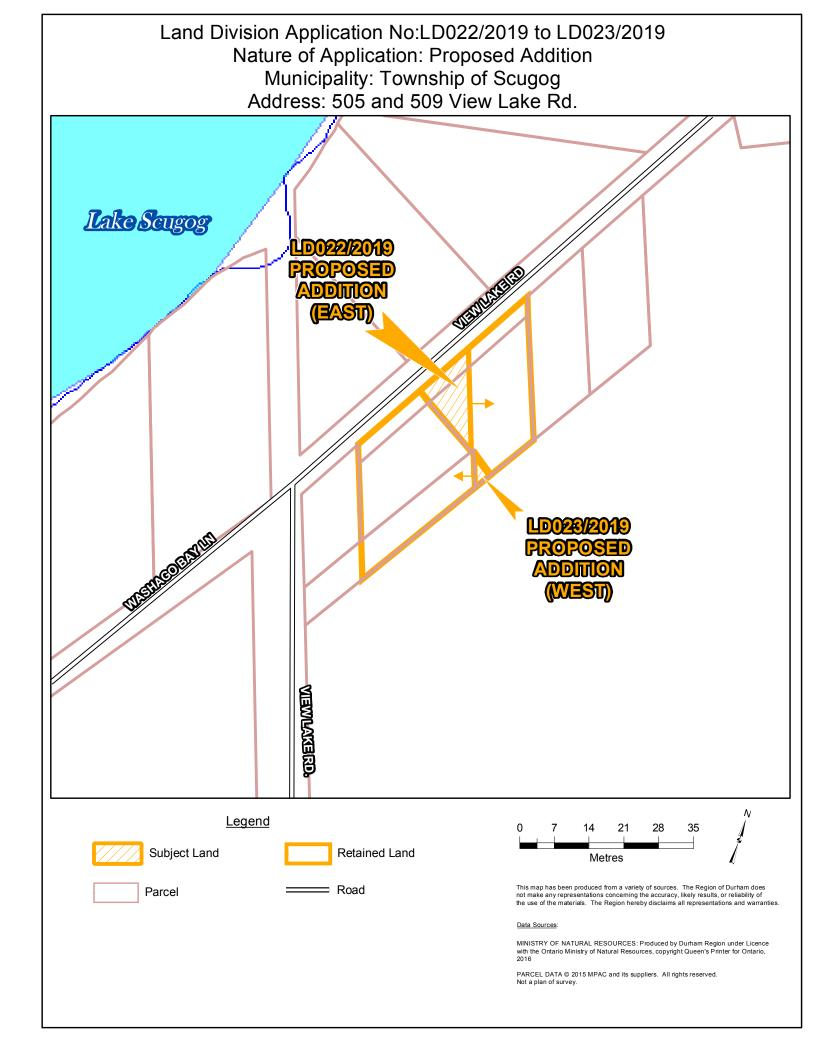
Consent to sever a 458.3 m2 residential parcel of land, retaining a 455.1 m2 residential parcel of land with an existing dwelling to be demolished. **Note: Location Map on next page** 



## 8. File: LD 022/2019

Owner: Lack, Phil Lack, Pamela Agent: Lack, Phil Location: Lot 23, Conc. 11 Twp. of Scugog


Consent to add a 115.5 m2 vacant rural residential parcel of land to the east, retaining a 529.5 m2 rural residential parcel of land with an existing dwelling to remain. **Note: Location Map on next page** 



9. File: LD 023/2019

Owner: Lack, Pamela Agent: Lack, Phil Location: Lot 23, Conc. 11 Twp. of Scugog (former Cartwright)

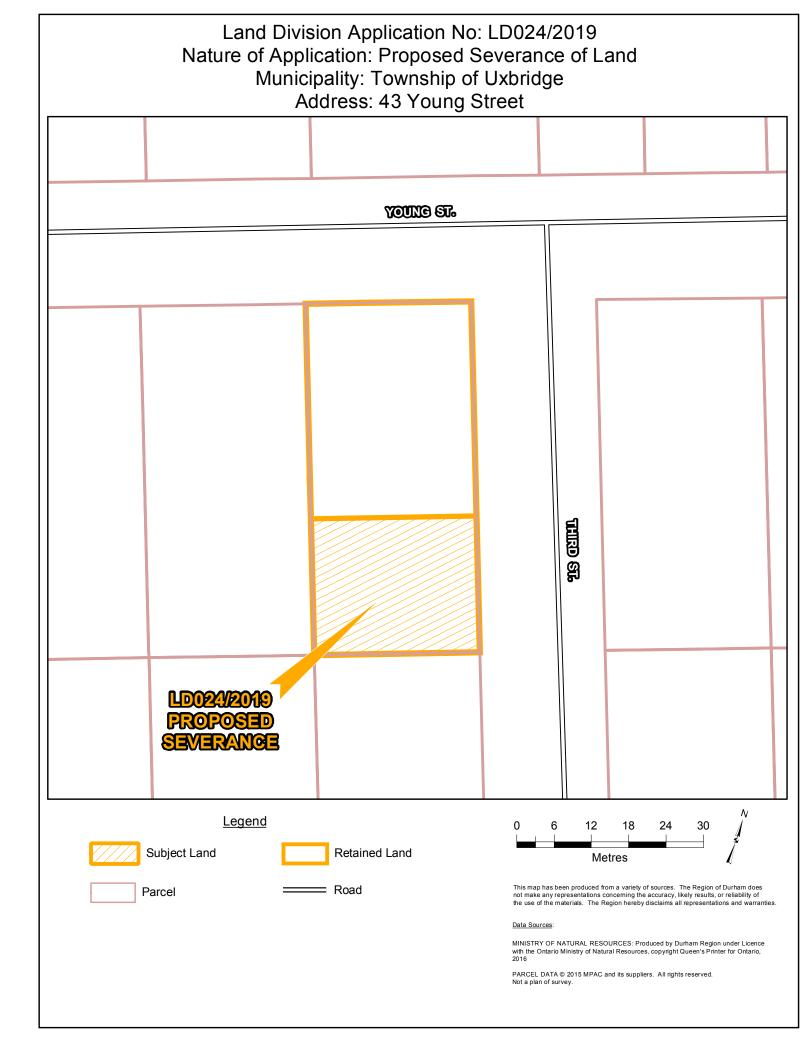
Consent to add a 11.6 m2 vacant rural residential parcel of land to the west, retaining a 333.4 m2 rural residential parcel of land with an existing dwelling to remain. **Note: Location Map on next page** 



#### 10. File: LD 024/2019

Owner: A. Reid-de Jong, Victoria J. de Jong, Timothy Agent: J. de Jong, Timothy Location: Lot 32, Conc. 6 Twp. of Uxbridge

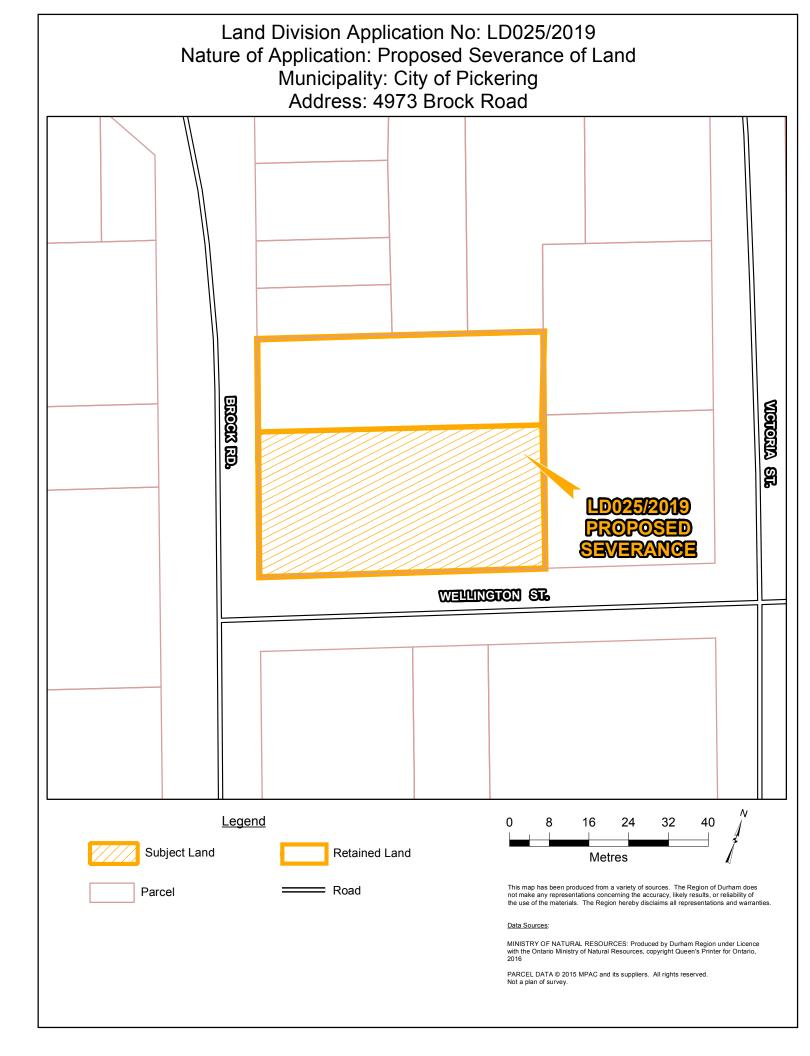
Consent to sever a vacant 568 m2 residential parcel of land, retaining a 934 m2 residential parcel of land with an existing dwelling. **Note: Location Map on next page** 



11. File: LD 025/2019

Owner: 1898626 Ontario Ltd. Agent: Angiulli, Angela Location: Lot Pt Lot 18, Conc. 8 City of Pickering

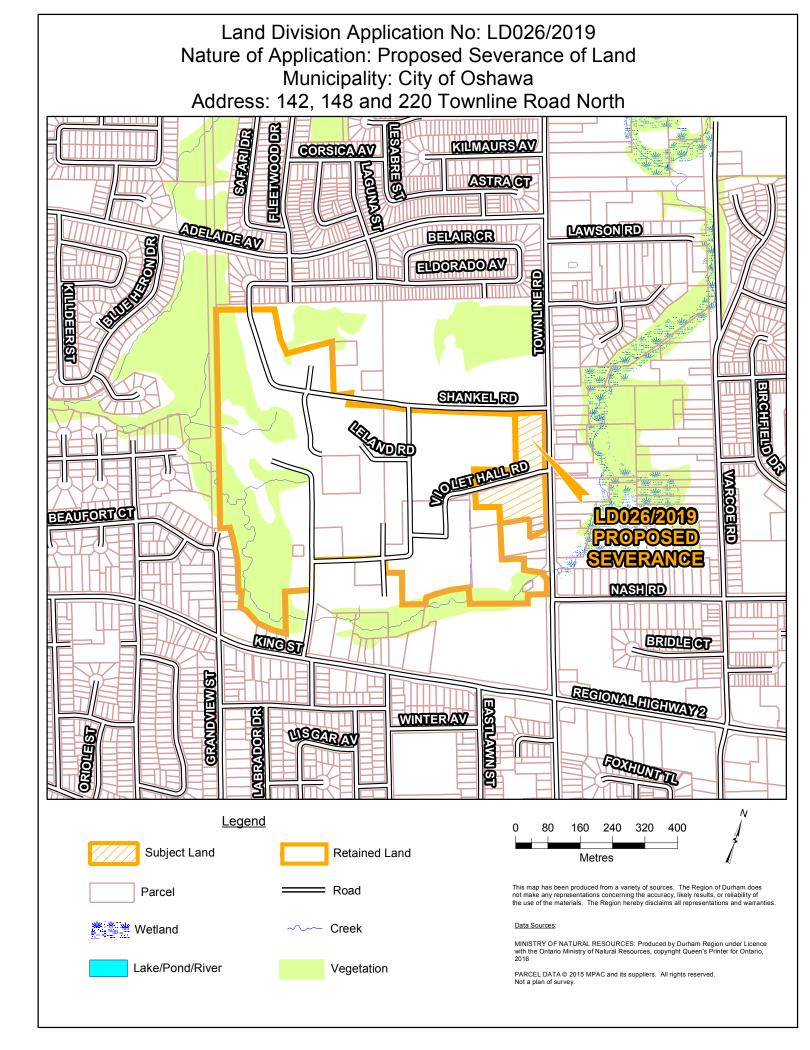
Consent to sever a 1,721.52 m2 vacant residential parcel of land, retaining a 1,035.22 m2 residential parcel of land with an existing dwelling to remain. **Note: Location Map on next page** 



## 12.File: LD 026/2019

Owner: Kings Way College Agent: Lealand Unlimited Liability Company Location: Lot Pt Lot 1, Conc. 2 City of Oshawa

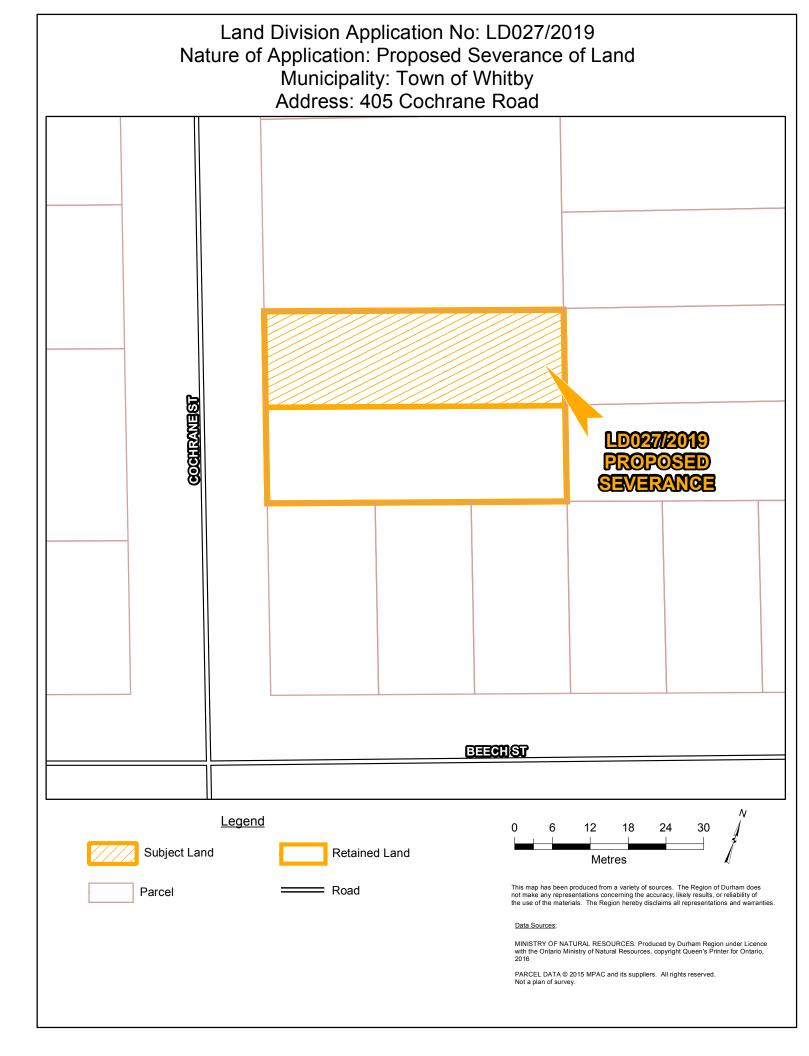
Consent to sever a vacant 2.836 ha commercial parcel of land, retaining a 37.6 ha commercial parcel of land with an existing structures to remain. **Note: Location Map on next page** 



13. File: LD 027/2019

Owner: Koukidis, Tom Koukidis, Constantin Agent: Koukidis, John Location: Lot 28, Conc. 2 Town of Whitby (former Whitby)

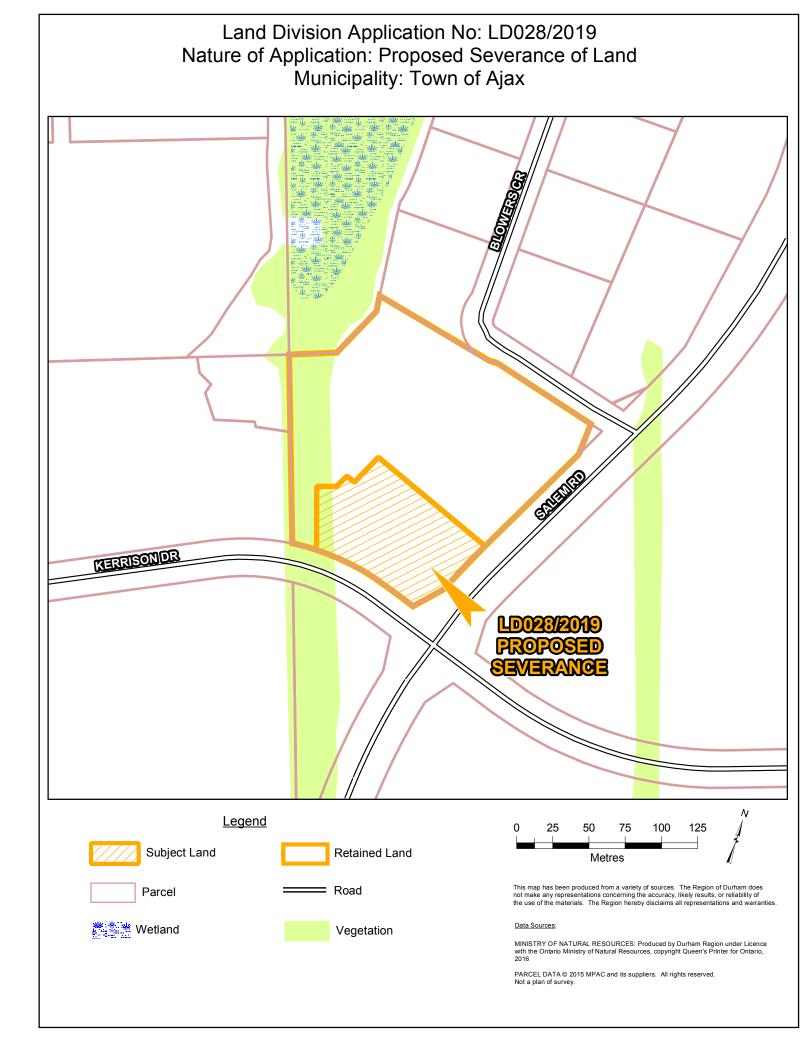
Consent to sever a vacant 694.325 m2 residential lot, retaining a 694.325 m2 residential lot with an existing dwelling to be demolished. **Note: Location Map on next page** 



## 14. File: LD 028/2019

Owner: 2373300 Ontario Inc. Agent: Weston Consulting Location: Lot Pt Lot 6, Conc. 2 Town of Ajax

Consent to sever a vacant 6,838.4 m2 parcel of land, retaining a vacant 16,669.2 m2 parcel of land for future commercial development. **Note: Location Map on next page** 



- 6. Date of Next Meeting: April 15, 2019
- 7. Adjournment