

### The Regional Municipality of Durham Land Division Committee Meeting Monday, July 15, 2019

1:00 P.M

# Council Chambers Regional Headquarters Building 605 Rossland Road East, Whitby

Notice to Individuals Regarding the Collection, Use and Disclosure of Personal Information:

Written correspondence submitted in paper copy or electronically to Regional Council or Committees, including personal information such as home address, telephone number and email address, will become part of the public record. It will be collected and maintained for the purposes of creating a record and may be available to the general public pursuant to the Municipal Act, 2001 and any other relevant Acts. References in oral submissions made by delegations will also become part of the public record. Questions about this collection of information should be addressed to the Regional Clerk - Director of Legislative Services, Corporate Services Department.

### 1. Adoption of Minutes

Land Division Committee meeting held on June 10, 2019

### 2. Review Consent Application/Correspondence

Public Deputations and consideration of consent applications will begin at 1:00 P.M

#### 3. Other Business

#### 4. Recess

If this information is required in an accessible format, please contact 1-800-372-1102 ext. 2583

### 5. Consideration of Consent Applications

1. File: LD 088/2017

**Tabled: July 17, 2017** Owner: McWalters, Travis Agent: Osmi Homes

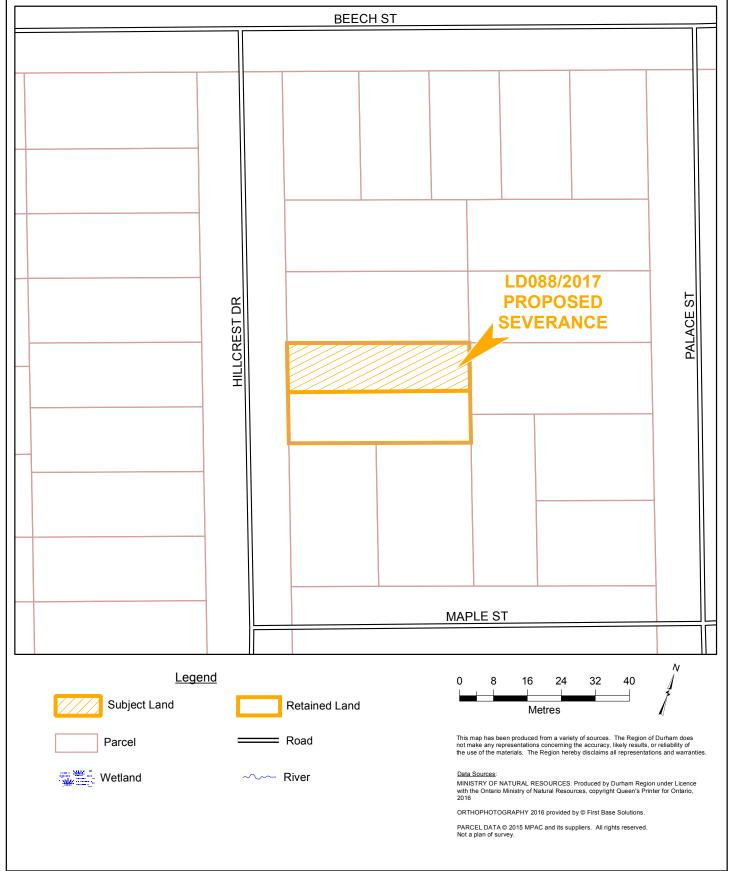
Location: Lot 28, Conc. 2

Town of Whitby

Consent to sever a 512.9 square metre residential lot with an existing dwelling to be demolished, retaining a 512.9 square metre residential lot with an existing dwelling to be demolished.

### Land Division Application No: LD088/2017 Nature of Application: Proposed Severance of Land

Municipality: Town of Whitby Address: 160 Hillcrest Drive



### 2. File: LD 099/2017 (withdrawn by applicant)

**Tabled: July 17, 2017** Owner: Durkin, Jennifer

Bishop, Robert

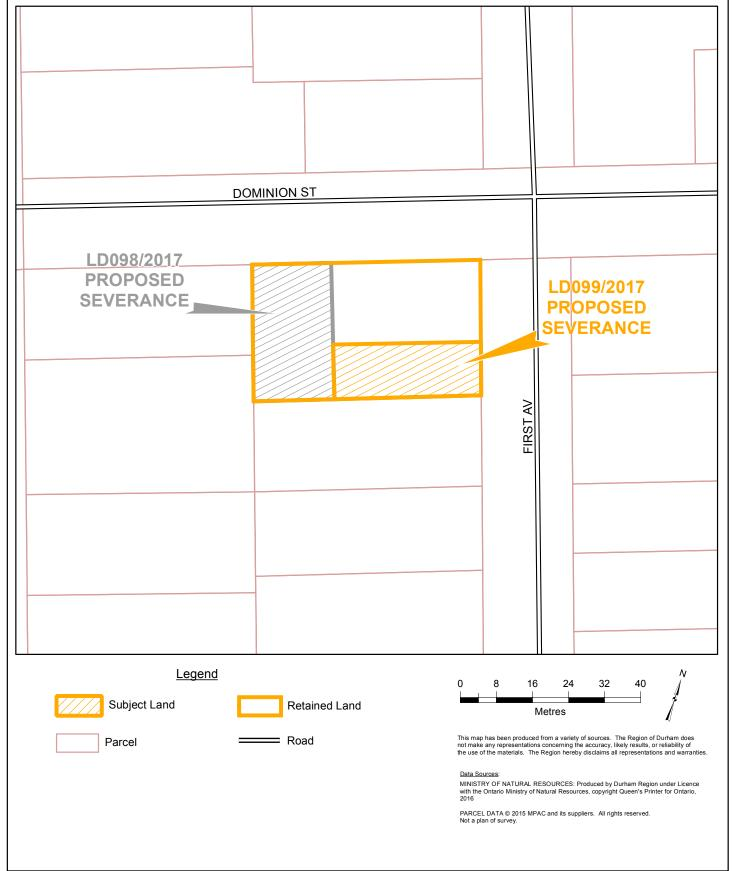
Location: Lot 31, Conc. 7

Twp. of Uxbridge (former Uxbridge)

Consent to sever a 416 square metre residential parcel of land with an existing sunroom to be demolished, retaining a 568 square metre residential parcel of land with an existing dwelling

## Land Division Application No: LD099/2017 Nature of Application: Proposed Severance of Land Municipality:Township of Uxbridge

Address: 50 First Avenue



### 3. File: LD 093/2018

**Tabled: July 16, 2018** Owner: Marsden, Michael Marsden, James Raymond

Location: Lot Part Lot 6, Conc. BFC 3

Town of Ajax

Consent to sever a vacant 454.9 m2 residential parcel of land, retaining a 465 m2 residential parcel of land with an existing dwelling.

### Land Division Application No: LD093/2018 Nature of Application: Proposed Severance Municipality: Ajax

Address: Part Lot 6, Range 3



4. File: LD 004/2019

**Tabled: January 14, 2019** Owner: Batty, Cindy Louise

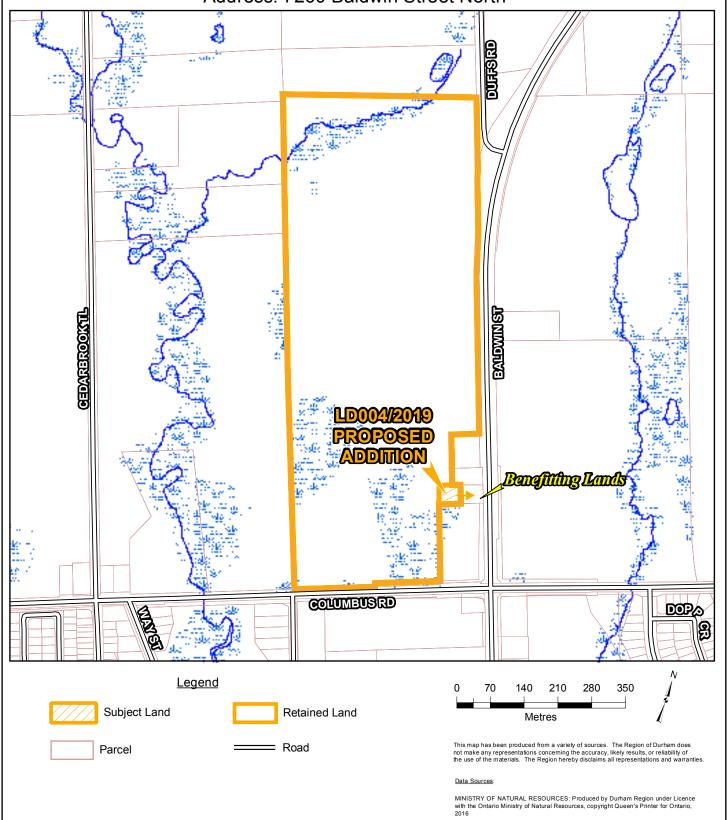
Batty, Frederick

Agent: Miller Planning Services Location: Lot Pt Lot 23, Conc. 7

Town of Whitby

Consent to add a vacant 0.181 ha residential parcel of land to east, retaining a 37.706 ha residential parcel of land with an existing dwelling and barns.

# Land Division Application No: LD004/2019 Nature of Application: Proposed Addition Municipality: Town of Whitby Address: 7260 Baldwin Street North



PARCEL DATA @ 2015 MPAC and its suppliers. All rights reserved. Not a plan of survey.

5. File: LD 005/2019

**Tabled: January 14, 2019** Owner: Batty, Cindy Louise

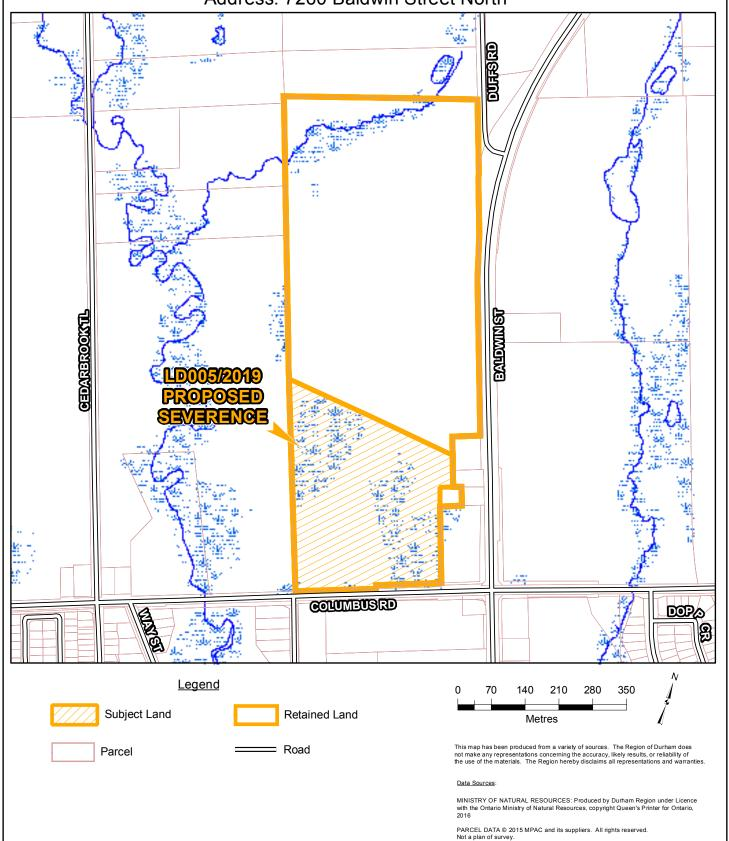
Batty, Frederick

Agent: Miller Planning Services Location: Lot Pt Lot 23, Conc. 7

Town of Whitby

Consent to sever a vacant 11.1 ha residential parcel of land, retaining a 26.5 ha residential parcel of land with an existing dwelling and barns to remain.

# Land Division Application No: LD005/2019 Nature of Application: Proposed Severence Municipality: Town of Whitby Address: 7260 Baldwin Street North



### 6. File: LD 042/2019

**Tabled: May 13, 2019** Owner: Liang, Rongna

Agent: D.G. Biddle & Associates Limited

Location: Lot Pt Lt 35, Conc. 4

Mun. of Clarington

Consent to sever a vacant 4,026.5 m2 rural residential parcel of land, retaining a 33,656.5 m2 agricultural parcel of land with an existing dwelling and barn.

## Land Division Application No: LD042/2019 to LD043/2019 Nature of Application: Proposed Severance of Land Municipality: Clarington Address: 1437 Taunton Road East TAUNTON RD. Legend 120 150 Subject Land Retained Land Metres This map has been produced from a variety of sources. The Region of Durham does not make any representations concerning the accuracy, likely results, or reliability of the use of the materials. The Region hereby disclaims all representations and warranties Parcel = Road Vegetation Data Sources: ~~~ Creek MINISTRY OF NATURAL RESOURCES: Produced by Durham Region under Licence with the Ontario Ministry of Natural Resources, copyright Queen's Printer for Ontario, 2016 PARCEL DATA @ 2015 MPAC and its suppliers. All rights reserved Not a plan of survey.

### 7. File: LD 043/2019

**Tabled: May 13, 2019** Owner: Liang, Rongna

Agent: D.G. Biddle & Associates Limited

Location: Lot Pt Lt 35, Conc. 4

Mun. of Clarington

Consent to sever a vacant 4,026.5 m2 rural residential parcel of land, retaining a 29,630 m2 agricultural parcel of land with an existing dwelling and barn.

## Land Division Application No: LD042/2019 to LD043/2019 Nature of Application: Proposed Severance of Land Municipality: Clarington Address: 1437 Taunton Road East TAUNTON RD. Legend 120 150 Subject Land Retained Land Metres This map has been produced from a variety of sources. The Region of Durham does not make any representations concerning the accuracy, likely results, or reliability of the use of the materials. The Region hereby disclaims all representations and warranties Parcel = Road Vegetation Data Sources: ~~~ Creek MINISTRY OF NATURAL RESOURCES: Produced by Durham Region under Licence with the Ontario Ministry of Natural Resources, copyright Queen's Printer for Ontario, 2016 PARCEL DATA @ 2015 MPAC and its suppliers. All rights reserved Not a plan of survey.

### 8. File: LD 060/2019

Owner: 2417349 Ontario Inc Brooknorth Holdings Inc.

Agent: Valerie Cranmer & Associates

Location: Lot Pt Lot 21, Conc. 5

Town of Whitby

Consent to sever a vacant 18,327.1 m2 industrial parcel of land, retaining a vacant 18,669.8 m2 industrial parcel of land.

### Land Division Application No: LD060/2019 Nature of Application: Proposed Severance of Land Municipality: Town of Whitby WINGHESTERRD. **OD DI** DUCCANAV CLARAV Legend 90 120 150 30 60 Subject Land Retained Land Metres This map has been produced from a variety of sources. The Region of Durham does not make any representations concerning the accuracy, likely results, or reliability of the use of the materials. The Region hereby disclaims all representations and warranties Parcel = Road Data Sources: Lake/Pond/River Creek MINISTRY OF NATURAL RESOURCES: Produced by Durham Region under Licence with the Ontario Ministry of Natural Resources, copyright Queen's Printer for Ontario, 2016 PARCEL DATA $\otimes$ 2015 MPAC and its suppliers. All rights reserved. Not a plan of survey.

### 9. File: LD 061/2019

Owner: Noor, Elizabeth June

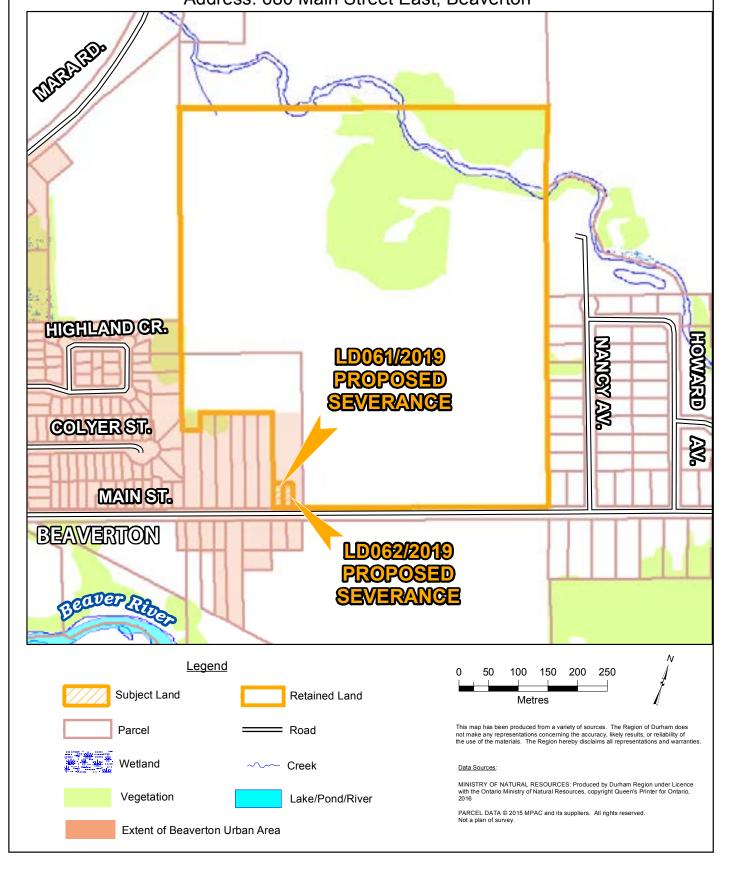
Ross, Cameron Agent: Noor, Mohad

Location: Lot Pt Lot 12, Conc. 6

Twp. of Brock

Consent to sever a vacant 640.1 m2 residential parcel of land, retaining a 38.749 ha residential/agricultural parcel of land with an existing dwelling, barn and outbuildings.

# Land Division Application No's: LD061/2019 to LD062/2019 Nature of Application: Proposed Severance of Land Municipality: Township of Brock Address: 680 Main Street East, Beaverton



10. File: LD 062/2019


Owner: Ross, Cameron Noor, Elizabeth June Agent: Noor, Mohad

Location: Lot Pt Lot 12, Conc. 6

Twp. of Brock

Consent to sever a vacant 640.1 m2 residential parcel of land, retaining a 38.685 ha residential/ agricultural parcel of land with an existing dwelling, barn and outbuildings.

# Land Division Application No's: LD061/2019 to LD062/2019 Nature of Application: Proposed Severance of Land Municipality: Township of Brock Address: 680 Main Street East, Beaverton



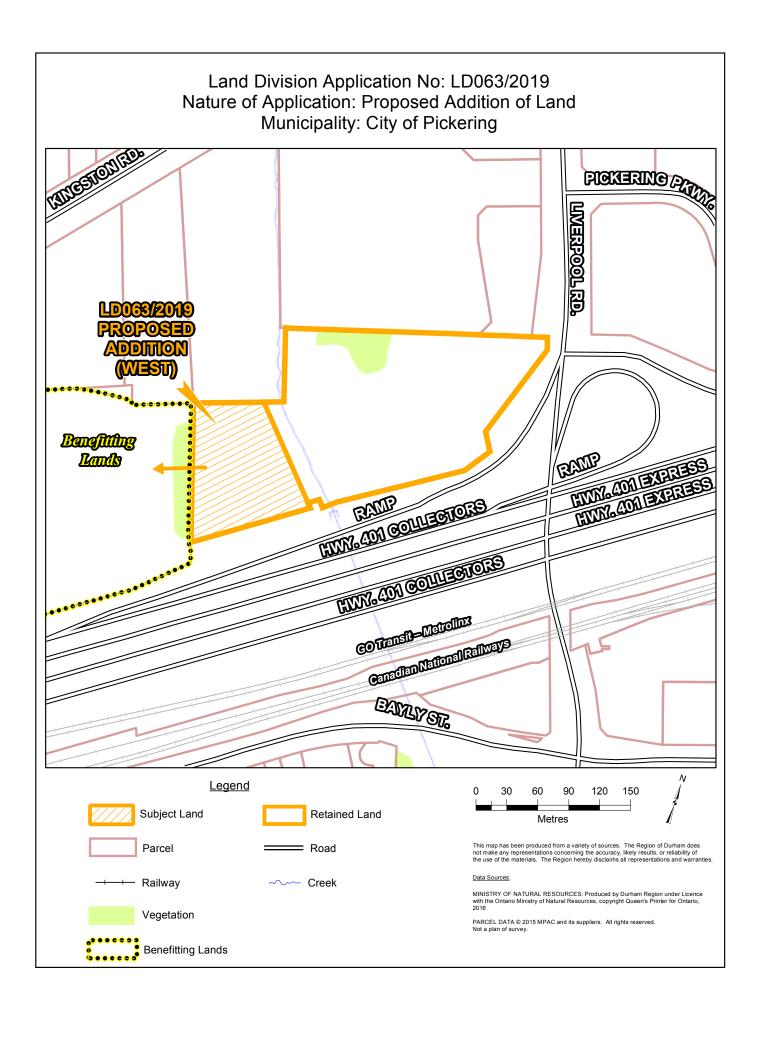
### 11. File: LD 063/2019

Owner: 2531751 Ontario Inc. Agent: Bennett Jones Services LP Location: Lot Pt Lot 12, Conc. 1

City of Pickering

Consent to add a vacant 1.13 ha commercial parcel of land to the west, retaining a

vacant 3.3 ha commercial parcel of land.



12. File: LD 064/2019

Owner: Manulife Ontario Property Portfolio Inc.

Agent: Fasken Martineau DuMoulin LLP

Location: Town of Ajax

Consent to grant a lease for over 21 years over a 993.9 m2 commercial parcel of land,

retaining a 23,710 m2 commercial parcel of land.

### Land Division Application No: LD064/2019 Nature of Application: Proposed Lease of Land Municipality: Town of Ajax Address: 83 Williamson Drive West STRONG GT. WILLIAMSON DR. WEST WESTINIEW FOR VEINTREW KANATYMEH COODHART GR Legend 10 20 30 40 50 Subject Land Retained Land Metres This map has been produced from a variety of sources. The Region of Durham does not make any representations concerning the accuracy, likely results, or reliability of the use of the materials. The Region hereby disclaims all representations and warranties Parcel Road Data Sources: Vegetation Creek MINISTRY OF NATURAL RESOURCES: Produced by Durham Region under Licence with the Ontario Ministry of Natural Resources, copyright Queen's Printer for Ontario, 2016 PARCEL DATA © 2015 MPAC and its suppliers. All rights reserved. Not a plan of survey.

13. File: LD 065/2019

Owner: DH Development Corporation

Location: Lot 26, Conc. 3

Town of Whitby

Consent to sever a vacant 461.7 m2 residential parcel of land, retaining a vacant 1,119.6

m2 residential parcel of land.

### Land Division Application No: LD065/2019 to LD067/2019 Nature of Application: Proposed Severance of Lands Municipality: Town of Whitby Address: 3395 Brock Street North OLD COLONY DR. CREENLANDS GT. EROGICST. LD066/2019 QUEAR SPRINGRD. श्व अवज्ञाका व्या Legend 10 30 40 50 Subject Land Retained Land Metres This map has been produced from a variety of sources. The Region of Durham does not make any representations concerning the accuracy, likely results, or reliability of the use of the materials. The Region hereby disclaims all representations and warran Parcel Road MINISTRY OF NATURAL RESOURCES: Produced by Durham Region under Licence with the Ontario Ministry of Natural Resources, copyright Queen's Printer for Ontario, 2016 PARCEL DATA @ 2015 MPAC and its suppliers. All rights reserved. Not a plan of survey.

14. File: LD 066/2019

Owner: DH Development Corporation

Location: Lot Pt Lot 26, Conc. 3

Town of Whitby

Consent to sever a vacant 461.5 m2 residential parcel of land, retaining a vacant 658.1

m2 residential parcel of land.

### Land Division Application No: LD065/2019 to LD067/2019 Nature of Application: Proposed Severance of Lands Municipality: Town of Whitby Address: 3395 Brock Street North OLD COLONY DR. CREENLANDS GT. EROGICST. LD066/2019 QUEAR SPRINGRD. श्व अवज्ञाका व्या Legend 10 30 40 50 Subject Land Retained Land Metres This map has been produced from a variety of sources. The Region of Durham does not make any representations concerning the accuracy, likely results, or reliability of the use of the materials. The Region hereby disclaims all representations and warran Parcel Road MINISTRY OF NATURAL RESOURCES: Produced by Durham Region under Licence with the Ontario Ministry of Natural Resources, copyright Queen's Printer for Ontario, 2016 PARCEL DATA @ 2015 MPAC and its suppliers. All rights reserved. Not a plan of survey.

15. File: LD 067/2019

Owner: DH Development Corporation

Location: Lot Pt Lot 26, Conc. 3

Town of Whitby

Consent to sever a vacant 463.6 m2 residential parcel of land, retaining a vacant 194.5

m2 residential parcel of land.

### Land Division Application No: LD065/2019 to LD067/2019 Nature of Application: Proposed Severance of Lands Municipality: Town of Whitby Address: 3395 Brock Street North OLD COLONY DR. CREENLANDS GT. EROGICST. LD066/2019 QUEAR SPRINGRD. श्व अवज्ञाका व्या Legend 10 30 40 50 Subject Land Retained Land Metres This map has been produced from a variety of sources. The Region of Durham does not make any representations concerning the accuracy, likely results, or reliability of the use of the materials. The Region hereby disclaims all representations and warran Parcel Road MINISTRY OF NATURAL RESOURCES: Produced by Durham Region under Licence with the Ontario Ministry of Natural Resources, copyright Queen's Printer for Ontario, 2016 PARCEL DATA @ 2015 MPAC and its suppliers. All rights reserved. Not a plan of survey.

16. File: LD 068/2019

Owner: Grant Aggregate and Industrial Supply Inc.

Agent: Weston Consulting

Location: Lot Pt LT 10, Conc. BLK 2

Town of Ajax

Consent to grant a 58 m2 access easement in favour of the property to the north, retaining a 5,272,200 m2 commercial parcel of land.

## Land Division Application No: LD068/2019 Nature of Application: Proposed Easement Municipality: Town of Ajax Address: 12 Chisholm Court **Inset Map** CHISHOTH CL. Legend 60 80 Subject Land Retained Land Metres This map has been produced from a variety of sources. The Region of Durham does not make any representations concerning the accuracy, likely results, or reliability of the use of the materials. The Region hereby disclaims all representations and warranties. Parcel Road Data Sources: MINISTRY OF NATURAL RESOURCES: Produced by Durham Region under Licence with the Ontario Ministry of Natural Resources, copyright Queen's Printer for Ontario, 2016 PARCEL DATA © 2015 MPAC and its suppliers. All rights reserved. Not a plan of survey.

### 17. File: LD 069/2019

Owner: Manorgate Homes (Whitby) Inc.

Agent: GHD

Location: Lot Pt Lt 32, Conc. 2

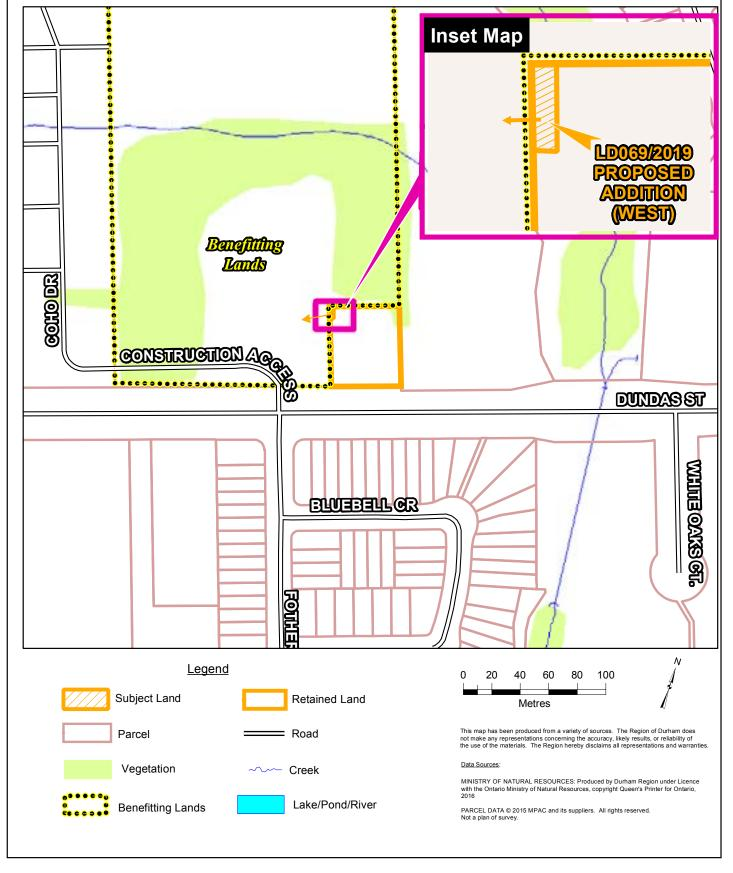
Town of Whitby

Consent to add a vacant 13.5 m2 residential parcel of land to the west, retaining a 2,729

m2 vacant residential parcel of land. **Note: Location Map on next page** 

## Land Division Application No: LD069/2019 Nature of Application: Proposed Addition of Land Municipality: Town of Whitby

Address: 1010 Dundas Street West



18. File: LD 070/2019

Owner: Thorndyke, Wendell Eliot

Agent: Coleman, Thomas Location: Lot 8, Conc. 2

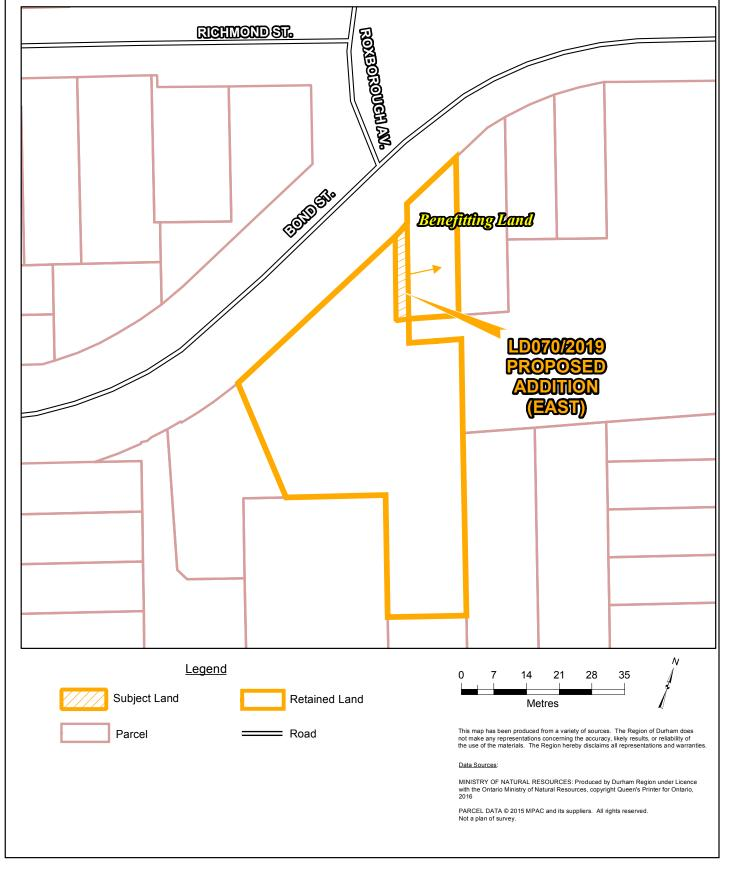
City of Oshawa

Consent to add a vacant 54.2 m2 residential parcel of land to the east, retaining a 2,145

m2 residential parcel of land with an existing dwelling to remain.

## Land Division Application No: LD070/2019 Nature of Application: Proposed Addition of Land Municipality: City of Osbaya

Municipality: City of Oshawa Address: 351 Bond Street East



19. File: LD 071/2019

Owner: Estate of Margaret Lenore McGuirk

Agent: Pearce, David

Location: Lot Pt Lot 22, Conc. 3

Mun. of Clarington

Consent to sever a 4,297.8 m2 residential cluster parcel of land with an existing dwelling to be demolished, retaining a 4,167.6 m2 residential cluster parcel of land with an existing dwelling to be demolished.

# Land Division Application No: LD071/2019 Nature of Application: Proposed Severance of Land Municipality: Clarington Address: 3009 Rundle Road NASHRD Legend 45 Subject Land Retained Land Metres This map has been produced from a variety of sources. The Region of Durham does not make any representations concerning the accuracy, likely results, or reliability of the use of the materials. The Region hereby disclaims all representations and warranties. Parcel Road Vegetation MINISTRY OF NATURAL RESOURCES: Produced by Durham Region under Licence with the Ontario Ministry of Natural Resources, copyright Queen's Printer for Ontario, 2016 PARCEL DATA @ 2015 MPAC and its suppliers. All rights reserved. Not a plan of survey.

20. File: LD 072/2019

Owner: 1198321 Ontario Inc.

Agent: Abbott, Ray

Location: Lot Pt Lt 20, Conc. 9

Town of Whitby

Consent to sever a vacant 8,738 m2 hamlet residential parcel of land, retaining a vacant

41,072 m2 hamlet residential parcel of land.

## Land Division Application No: LD072/2019 LD073/2019 LD074/2019 LD075/2019 Nature of Application: Proposed Severances of Land Municipality: Whitby Address: Part of Lot 20, Concession 9 TOWNUNERD Legend 30 90 120 150 Subject Land Retained Land Metres This map has been produced from a variety of sources. The Region of Durham does not make any representations concerning the accuracy, likely results, or reliability of the use of the materials. The Region hereby disclaims all representations and warranties. Parcel Road MINISTRY OF NATURAL RESOURCES: Produced by Durham Region under Licence with the Ontario Ministry of Natural Resources, copyright Queen's Printer for Ontario, 2016 PARCEL DATA © 2015 MPAC and its suppliers. All rights reserved. Not a plan of survey.

#### 21. File: LD 073/2019

Owner: 1198321 Ontario Inc.

Agent: Abbott, Ray

Location: Lot Pt Lt 20, Conc. 9

Town of Whitby

Consent to sever a vacant 8,097 m<sup>2</sup> hamlet residential parcel of land, retaining a vacant 32,975 m<sup>2</sup> hamlet residential parcel of land.

## Land Division Application No: LD072/2019 LD073/2019 LD074/2019 LD075/2019 Nature of Application: Proposed Severances of Land Municipality: Whitby Address: Part of Lot 20, Concession 9 TOWNUNERD Legend 30 90 120 150 Subject Land Retained Land Metres This map has been produced from a variety of sources. The Region of Durham does not make any representations concerning the accuracy, likely results, or reliability of the use of the materials. The Region hereby disclaims all representations and warranties. Parcel Road MINISTRY OF NATURAL RESOURCES: Produced by Durham Region under Licence with the Ontario Ministry of Natural Resources, copyright Queen's Printer for Ontario, 2016 PARCEL DATA © 2015 MPAC and its suppliers. All rights reserved. Not a plan of survey.

22. File: LD 074/2019

Owner: 1198321 Ontario Inc.

Agent: Abbott, Ray

Location: Lot Pt Lt 20, Conc. 9

Town of Whitby

Consent to sever a vacant 8,095 m2 hamlet residential parcel of land, retaining a vacant

24,880 m2 hamlet residential parcel of land.

## Land Division Application No: LD072/2019 LD073/2019 LD074/2019 LD075/2019 Nature of Application: Proposed Severances of Land Municipality: Whitby Address: Part of Lot 20, Concession 9 TOWNUNERD Legend 30 90 120 150 Subject Land Retained Land Metres This map has been produced from a variety of sources. The Region of Durham does not make any representations concerning the accuracy, likely results, or reliability of the use of the materials. The Region hereby disclaims all representations and warranties. Parcel Road MINISTRY OF NATURAL RESOURCES: Produced by Durham Region under Licence with the Ontario Ministry of Natural Resources, copyright Queen's Printer for Ontario, 2016 PARCEL DATA © 2015 MPAC and its suppliers. All rights reserved. Not a plan of survey.

23. File: LD 075/2019

Owner: 1198321 Ontario Inc.

Agent: Abbott, Ray

Location: Lot Pt Lt 20, Conc. 9

Town of Whitby

Consent to sever a vacant 14,963 m2 hamlet residential parcel of land, retaining a

vacant 9,917 m2 hamlet residential parcel of land.

## Land Division Application No: LD072/2019 LD073/2019 LD074/2019 LD075/2019 Nature of Application: Proposed Severances of Land Municipality: Whitby Address: Part of Lot 20, Concession 9 TOWNUNERD Legend 30 90 120 150 Subject Land Retained Land Metres This map has been produced from a variety of sources. The Region of Durham does not make any representations concerning the accuracy, likely results, or reliability of the use of the materials. The Region hereby disclaims all representations and warranties. Parcel Road MINISTRY OF NATURAL RESOURCES: Produced by Durham Region under Licence with the Ontario Ministry of Natural Resources, copyright Queen's Printer for Ontario, 2016 PARCEL DATA © 2015 MPAC and its suppliers. All rights reserved. Not a plan of survey.

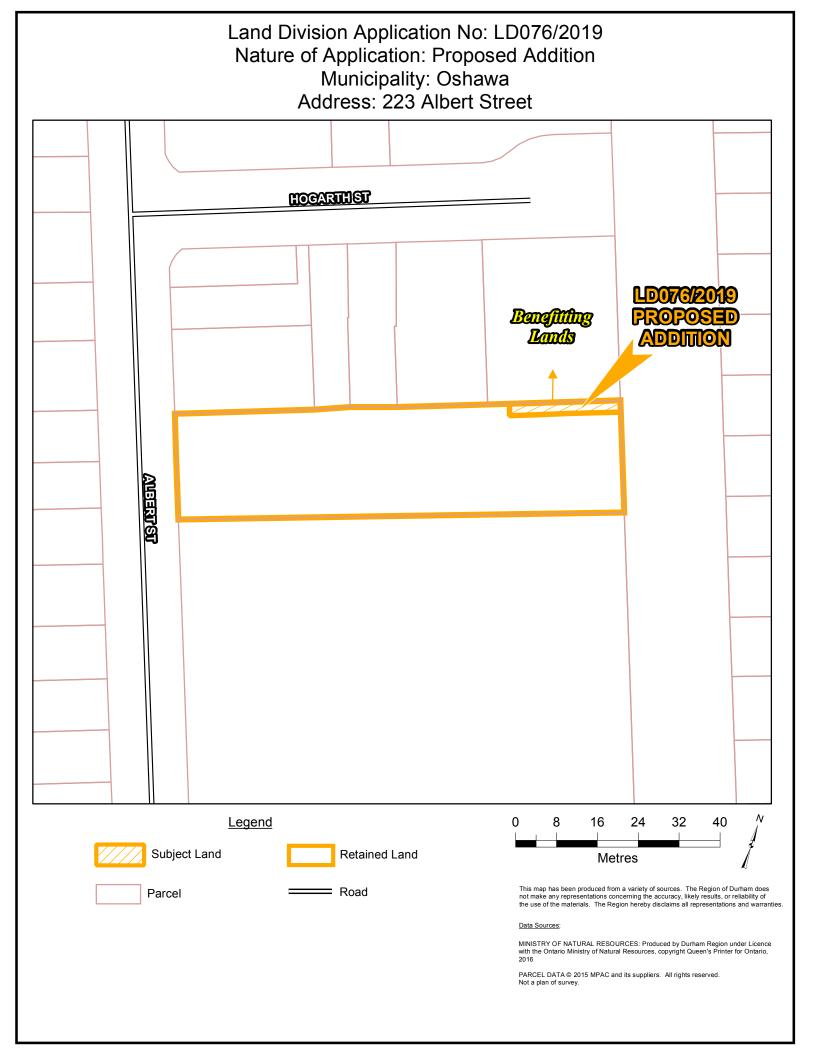
24. File: LD 076/2019

Owner: 1579394 Ontario Inc.

Agent: Abbott, Ray Location: Lot 10, Conc. 1 City of Oshawa

Consent to add a vacant 56 m2 residential parcel of land to the north, retaining a 1,715

m2 residential parcel of land with an existing.



25. File: LD 077/2019

Owner: Abbott Jr., Raymond James

Agent: Abbott, Ray Location: Lot 10, Conc. 1

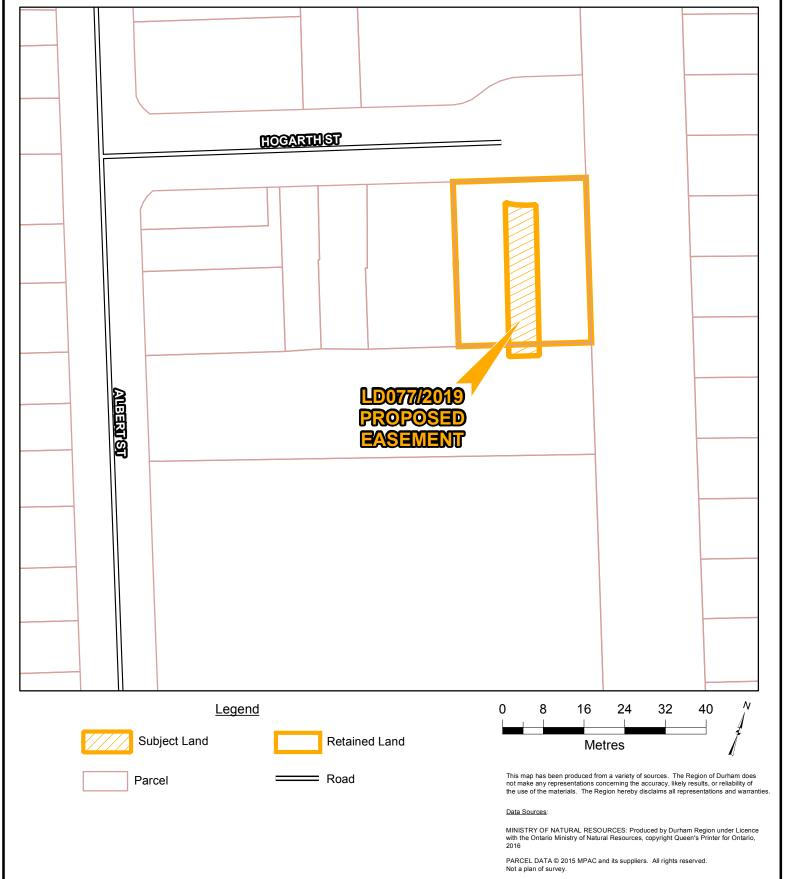
City of Oshawa

Consent to grant a 180 m2 access & servicing easement in favour of the property to the south, retaining a 614 m2 residential parcel of land with an existing dwelling to be

demolished.

Land Division Application No: LD077/2019
Nature of Application: Proposed Easement
Municipality: Oshawa

Address: 75 Hogarth Street



26. File: LD 078/2019

Owner: Abbott Jr., Raymond James

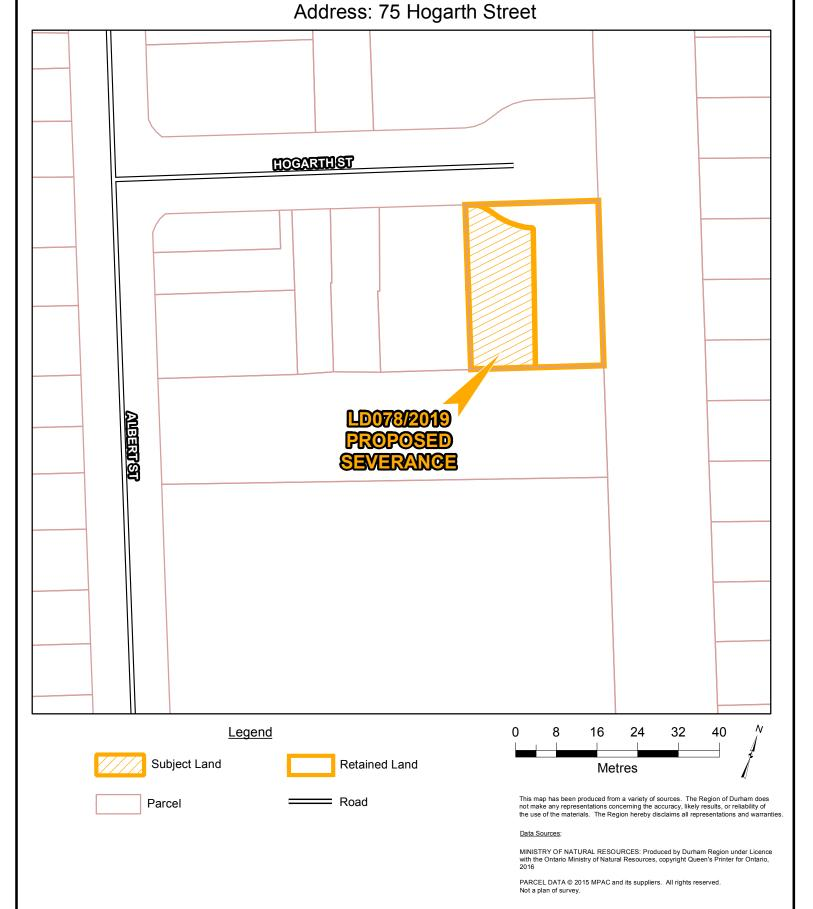
Agent: Abbott, Ray Location: Lot 10, Conc. 1

City of Oshawa

Consent to sever a 407 m2 residential parcel of land, retaining a 387 m2 residential

parcel of land with an existing dwelling to be demolished.

Land Division Application No: LD078/2019
Nature of Application: Proposed Severance
Municipality: Oshawa



#### 27. File: LD 079/2019

Owner: Mainstream Plumbing Inc.

Agent: Camposeo, Anthony Location: Lot 11, Conc. 3

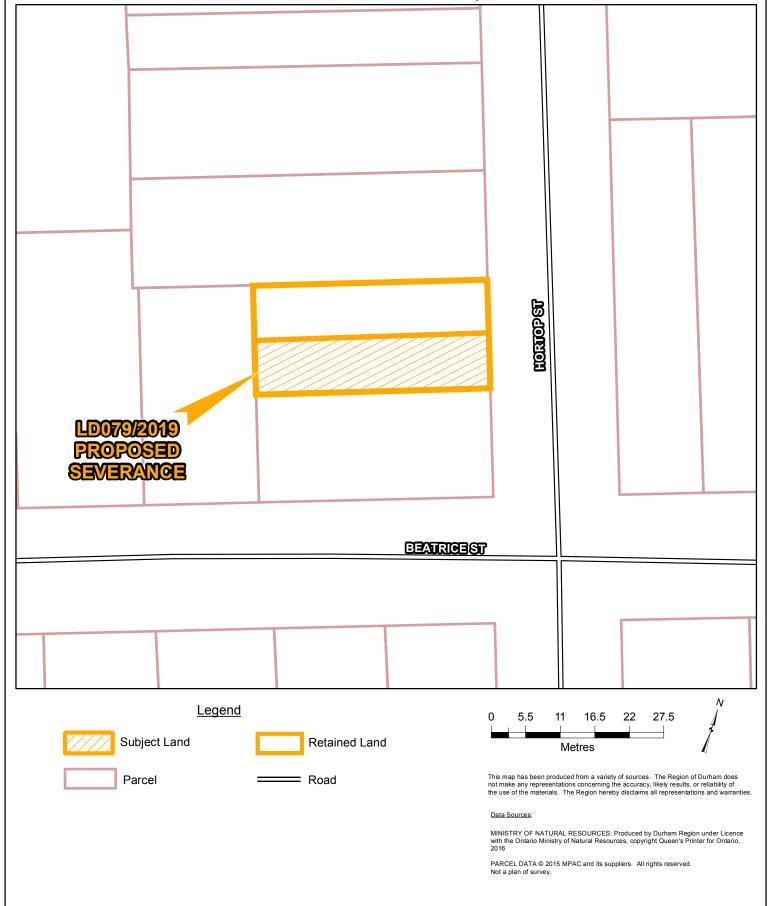
City of Oshawa

Consent to sever a 325.79 m2 residential parcel of land, retaining a 325.79 m2

residential parcel of land with an existing dwelling to remain.

## Land Division Application No: LD079/2019 Nature of Application: Proposed Severance

Municipality: City of Oshawa Address: 1086 & 1090 Hortop Street



28. File: LD 080/2019

Owner: Paradine, Steven

Paradine, Kathryn Agent: Mills, Cindy

Location: Lot Pt Lt 5, Conc. 2

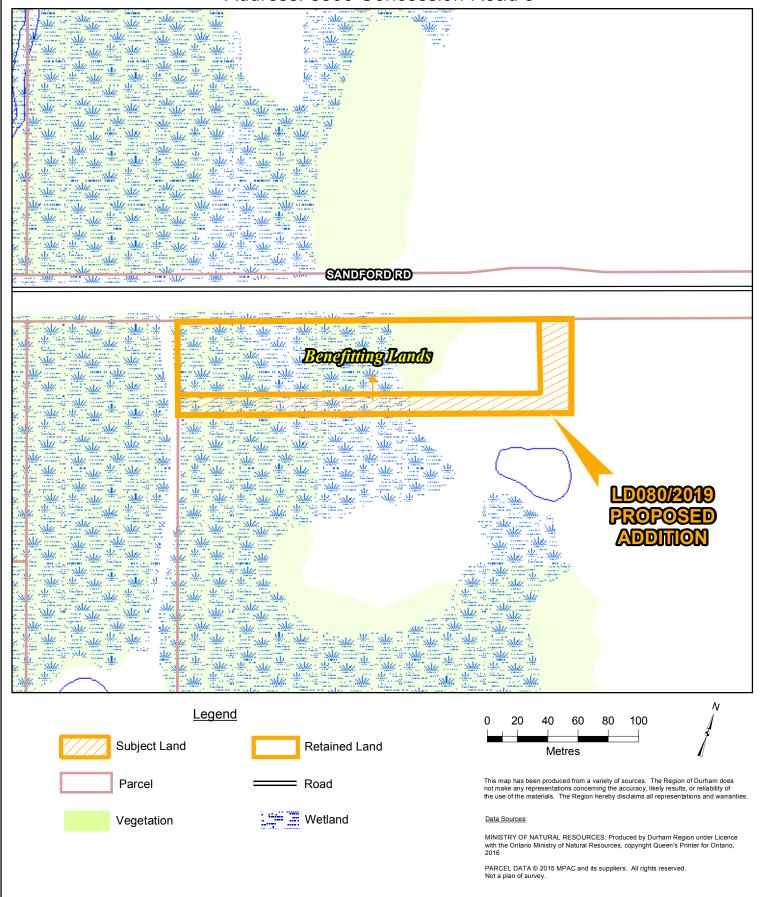
Twp. of Uxbridge

Consent to add a vacant 1 acre agriculture parcel of land to the north, retaining a 134.5

acres of agricultural parcel of land.

Note: Location Map on next page

Land Division Application No: LD080/2019
Nature of Application: Proposed Addition
Municipality: Township of Uxbridge
Address: 8800 Concession Road 3



29. File: LD 081/2019

Owner: C.E.J Poultry Inc.

Agent: Clark Consulting Services Location: Lot 5 & 6, Conc. 10

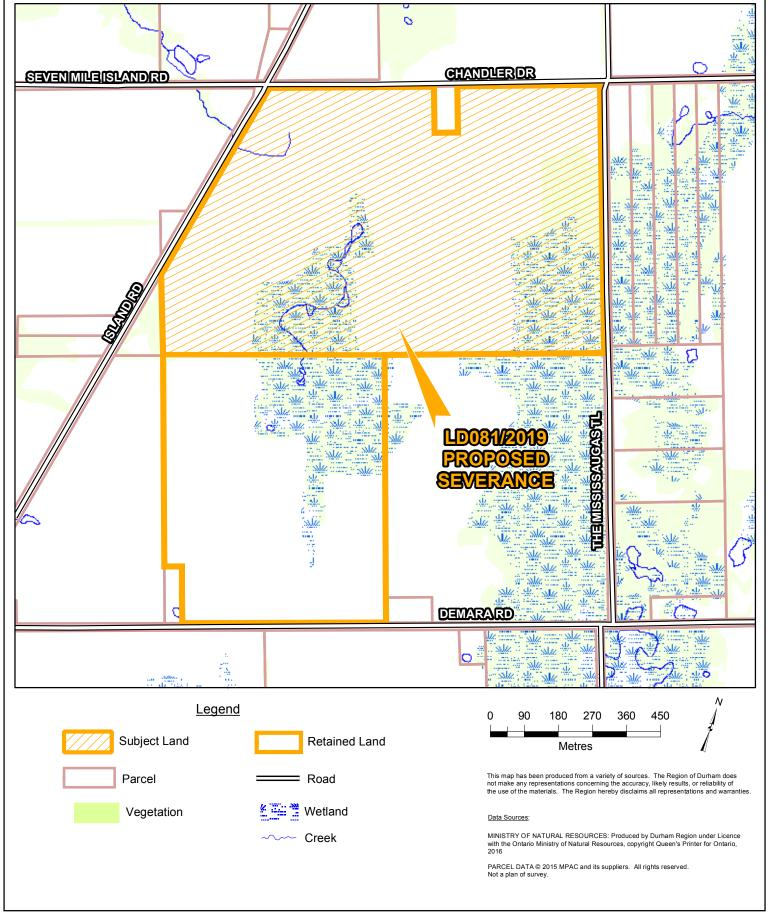
Twp. of Scugog (former Cartwright)

Consent to sever a 74.6 ha agricultural parcel of land with an existing dwelling, retaining a 40.6 ha agricultural parcel of land with an existing dwelling to remain.

Note: Location Map on next page

#### Land Division Application No: LD081/2019 Nature of Application: Proposed Severance Municipality: Township of Scugog

Address: 19851 Island Road Regional 7 and 2815 Demara Road



30. File: LD 082/2019

Owner: Fifty Five Clarington Ltd.

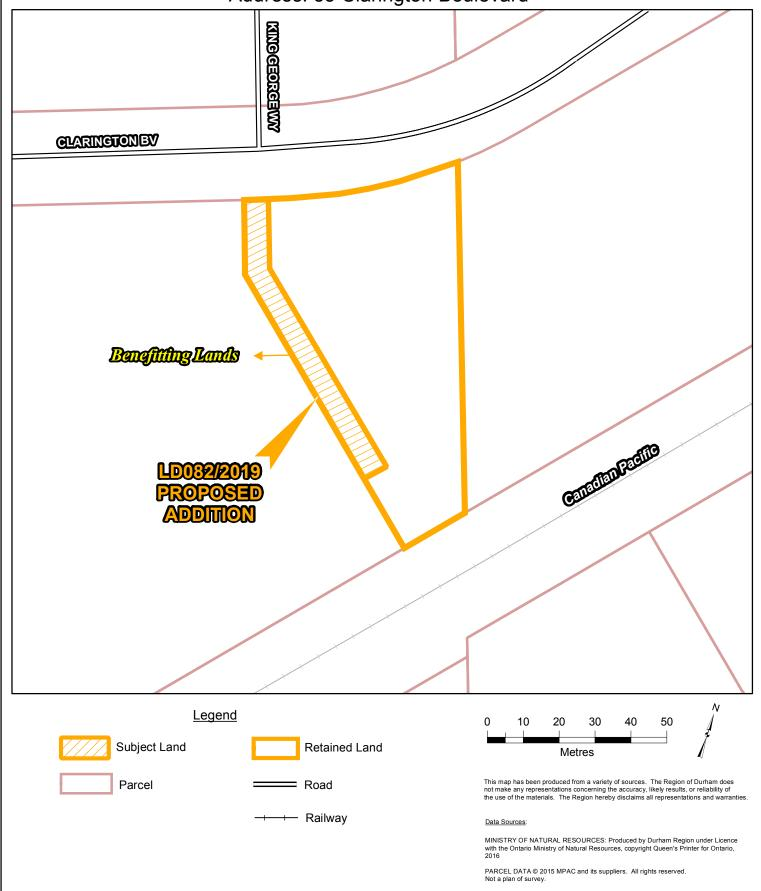
Pentaco Holdings Inc. Agent: Bertucci, Enzo

Location: Lot Pt Lt 16, Conc. 1

Mun. of Clarington

Consent to add a vacant 0.064 ha residential parcel of land to the west, retaining a vacant 0.364 ha residential parcel of land.

Land Division Application No: LD082/2019
Nature of Application: Proposed Addition
Municipality: Township of Clarington
Address: 55 Clarington Boulevard



#### 31. File: LD 083/2019

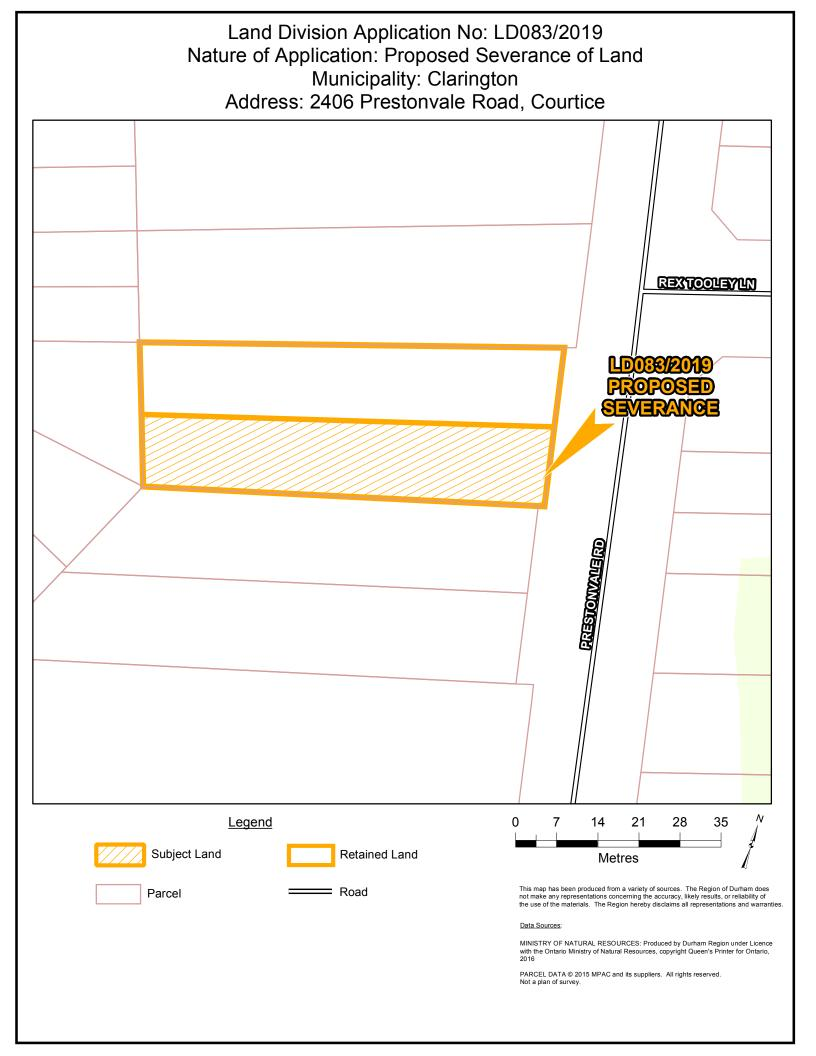
Owner: Cahill-Pendrigh, Deborah

Sherk, Gerald Kenneth Location: Lot 33, Conc. 2

Mun. of Clarington

Consent to sever a vacant 896.7 m2 residential parcel of land, retaining a vacant 921.6

m2 residential parcel of land.



- 6. Date of Next Meeting: August 12, 2019
- 7. Adjournment