

## The Regional Municipality of Durham Land Division Committee Meeting Monday, December 9, 2019

1:00 P.M

#### Lower Level Boardroom (LL-C) Regional Headquarters Building 605 Rossland Road East, Whitby

Notice to Individuals Regarding the Collection, Use and Disclosure of Personal Information:

Written correspondence submitted in paper copy or electronically to Regional Council or Committees, including personal information such as home address, telephone number and email address, will become part of the public record. It will be collected and maintained for the purposes of creating a record and may be available to the general public pursuant to the Municipal Act, 2001 and any other relevant Acts. References in oral submissions made by delegations will also become part of the public record. Questions about this collection of information should be addressed to the Regional Clerk - Director of Legislative Services, Corporate Services Department.

#### 1. Adoption of Minutes

Land Division Committee meeting held on November 4, 2019

#### 2. Review Consent Application/Correspondence

Public Deputations and consideration of consent applications will begin at 1:00 P.M

#### 3. Other Business

#### 4. Recess

If this information is required in an accessible format, please contact 1-800-372-1102 ext. 2583

#### 5. Consideration of Consent Applications

1. File: LD 176/2017

Tabled: December 11, 2017

Owner: Von Diergardt-Naglo, Geza

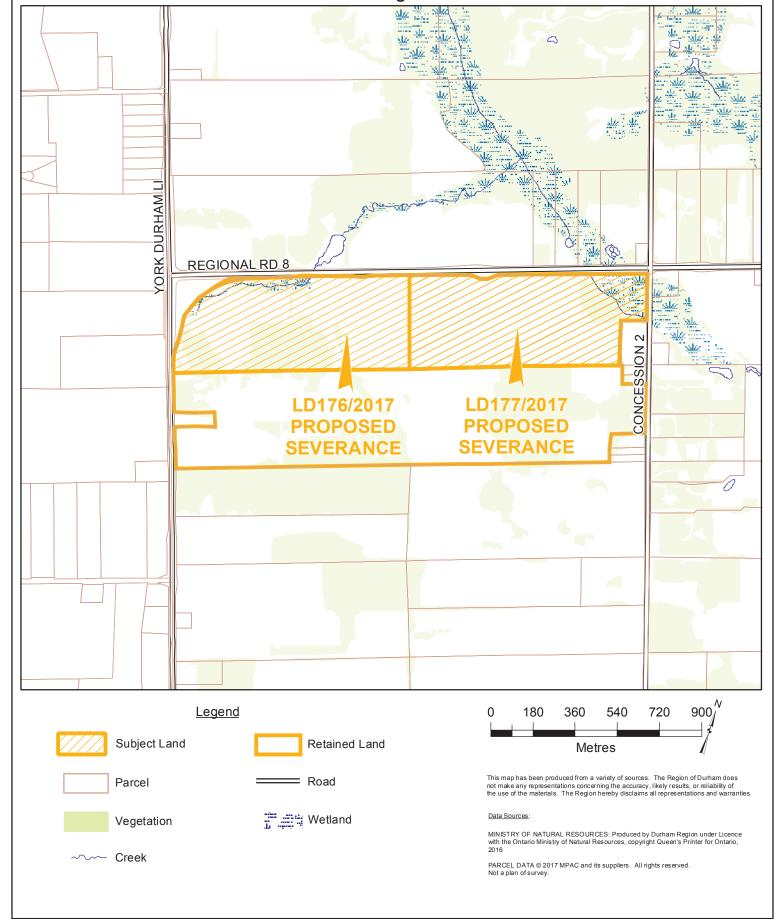
Agent: Fogler, Rubinoff Location: Lot 29, Conc. 1

Twp. of Uxbridge (former Uxbridge)

Consent to sever a 75.26 HA agricultural parcel of land with an existing structure, retaining a 78.47 HA agricultural parcel of land.

# Land Division Application No: LD176-177/2017 Nature of Application: Proposed Severance of Land Municipality: Township of Uxbridge

Address: 155 Regional Road 8



#### 2. File: LD 177/2017

Tabled: December 11, 2017

Owner: Von Diergardt-Naglo, Geza

Agent: Fogler, Rubinoff Location: Lot 29, Conc. 1


Twp. of Uxbridge (former Uxbridge)

Consent to sever a 37.75 HA agricultural parcel of land with an existing structure,

retaining a 37.55 HA agricultural parcel of land.

# Land Division Application No: LD176-177/2017 Nature of Application: Proposed Severance of Land Municipality: Township of Uxbridge

Address: 155 Regional Road 8



#### 3. File: LD 138/2019

Owner: Lysyk, Ihor

Lysyk, Paul

Agent: Lysyk, George Location: Lot 17, Conc. 2

City of Oshawa (former Whitby East)

Consent to sever a 368.5 m2 residential parcel of land, retaining a 1,143.5 m2 residential parcel of land.

## Land Division Application No: LD138/2019 to LD140/2019 Nature of Application: Proposed Severance of Land Municipality: City of Oshawa Address: 344 Thornton Road North **CENDAAW** THORNTON RD Legend 12 Subject Land Retained Land Metres This map has been produced from a variety of sources. The Region of Durham does not make any representations concerning the accuracy, likely results, or reliability of the use of the materials. The Region hereby disclaims all representations and warranties. Parcel Road Data Sources: MINISTRY OF NATURAL RESOURCES: Produced by Durham Region under Licence with the Ontario Ministry of Natural Resources, copyright Queen's Printer for Ontario, 2016 PARCEL DATA © 2015 MPAC and its suppliers. All rights reserved. Not a plan of survey.

4. File: LD 139/2019

Owner: Lysyk, Ihor

Lysyk, Paul

Agent: Lysyk, George Location: Lot 17, Conc. 2

City of Oshawa (former Whitby East)

Consent to sever a 368.5 m2 residential parcel of land, retaining a 775 m2 residential

parcel of land.

## Land Division Application No: LD138/2019 to LD140/2019 Nature of Application: Proposed Severance of Land Municipality: City of Oshawa Address: 344 Thornton Road North **CENDAAW** THORNTON RD Legend 12 Subject Land Retained Land Metres This map has been produced from a variety of sources. The Region of Durham does not make any representations concerning the accuracy, likely results, or reliability of the use of the materials. The Region hereby disclaims all representations and warranties. Parcel Road Data Sources: MINISTRY OF NATURAL RESOURCES: Produced by Durham Region under Licence with the Ontario Ministry of Natural Resources, copyright Queen's Printer for Ontario, 2016 PARCEL DATA © 2015 MPAC and its suppliers. All rights reserved. Not a plan of survey.

#### 5. File: LD 140/2019

Owner: Lysyk, Ihor

Lysyk, Paul

Agent: Lysyk, George Location: Lot 17, Conc. 2

City of Oshawa (former Whitby East)

Consent to sever a 368.5 m2 residential parcel of land, retaining a 406.5 m2 residential parcel of land.

## Land Division Application No: LD138/2019 to LD140/2019 Nature of Application: Proposed Severance of Land Municipality: City of Oshawa Address: 344 Thornton Road North **CENDAAW** THORNTON RD Legend 12 Subject Land Retained Land Metres This map has been produced from a variety of sources. The Region of Durham does not make any representations concerning the accuracy, likely results, or reliability of the use of the materials. The Region hereby disclaims all representations and warranties. Parcel Road Data Sources: MINISTRY OF NATURAL RESOURCES: Produced by Durham Region under Licence with the Ontario Ministry of Natural Resources, copyright Queen's Printer for Ontario, 2016 PARCEL DATA © 2015 MPAC and its suppliers. All rights reserved. Not a plan of survey.

#### 6. File: LD 141/2019

Owner: Suncor Energy

Agent: Dillon Consulting Limited

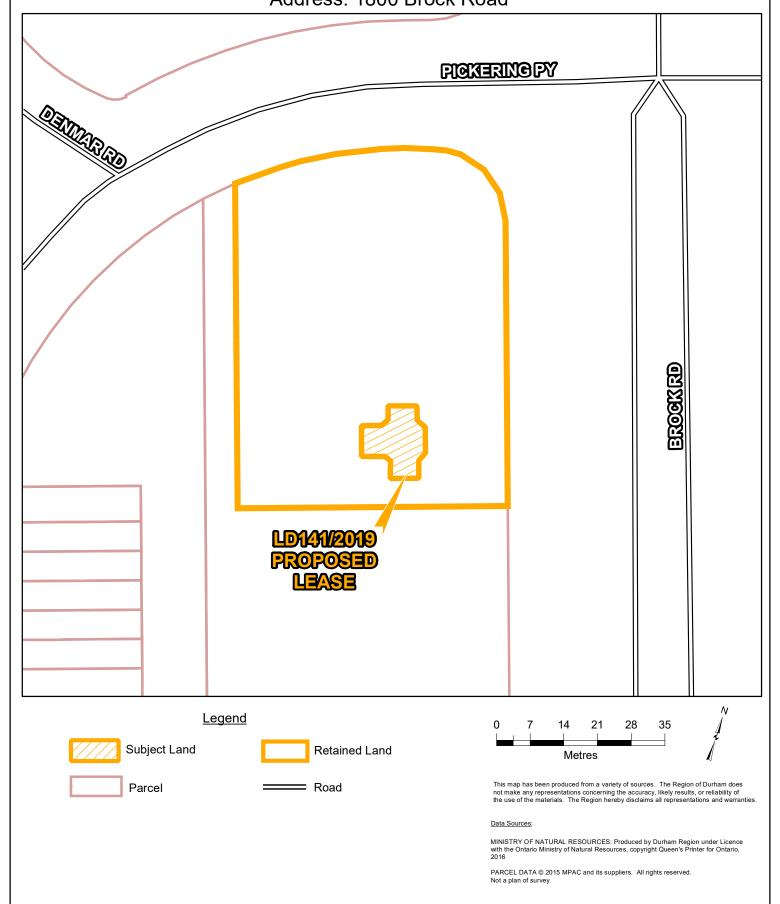
Location: Lot 19, Conc. 1

City of Pickering

Consent to grant a lease over 21 years over a 146 m2 commercial parcel of land,

retaining a 3,908 m2 commercial parcel of land.

Land Division Application No: LD141/2019
Nature of Application: Proposed Lease
Municipality: City of Pickering
Address: 1800 Brock Road



#### 7. File: LD 142/2019

Owner: Riocan Holdings Inc. Agent: Dillion Consulting Ltd. Location: Lot Pt Lot 6, Conc. 2

Town of Ajax

Consent to grant a lease over 21 years over 2,031.89 m2 commercial parcel of land, retaining a 113,069.17 m2 commercial parcel of land.

### Land Division Application No: LD142/2019 Nature of Application: Proposed Lease of Land Municipality: Town of Ajax Address: 274 Kingston Road East RINGERRD KINGSTONRD Legend 25 50 75 100 Subject Land Retained Land Metres This map has been produced from a variety of sources. The Region of Durham does not make any representations concerning the accuracy, likely results, or reliability of the use of the materials. The Region hereby disclaims all representations and warranties. Parcel = Road Data Sources: Vegetation ~~~ Creek MINISTRY OF NATURAL RESOURCES: Produced by Durham Region under Licence with the Ontario Ministry of Natural Resources, copyright Queen's Printer for Ontario, PARCEL DATA © 2015 MPAC and its suppliers. All rights reserved. Not a plan of survey

8. File: LD 143/2019

Owner: 2708976 Ontario Inc.

Agent: Martel, Darren

Cope, Kira

Location: Lot 27, Conc. 2

Town of Whitby

Consent to sever a 432.5 m2 residential parcel of land, retaining a 433.7 m2 residential parcel with an existing dwelling to be demolished.

### Land Division Application No: LD143/2019 Nature of Application: Proposed Severance of Land Municipality: Town of Whitby Address: 406 Kent Street LD143/2019 WALNUTST Legend 5.5 16.5 27.5 Subject Land Retained Land Metres This map has been produced from a variety of sources. The Region of Durham does not make any representations concerning the accuracy, likely results, or reliability of the use of the materials. The Region hereby disclaims all representations and warranties. Parcel - Road Data Sources: MINISTRY OF NATURAL RESOURCES: Produced by Durham Region under Licence with the Ontario Ministry of Natural Resources, copyright Queen's Printer for Ontario, 2016 PARCEL DATA © 2015 MPAC and its suppliers. All rights reserved. Not a plan of survey.

#### 9. File: LD 144/2019

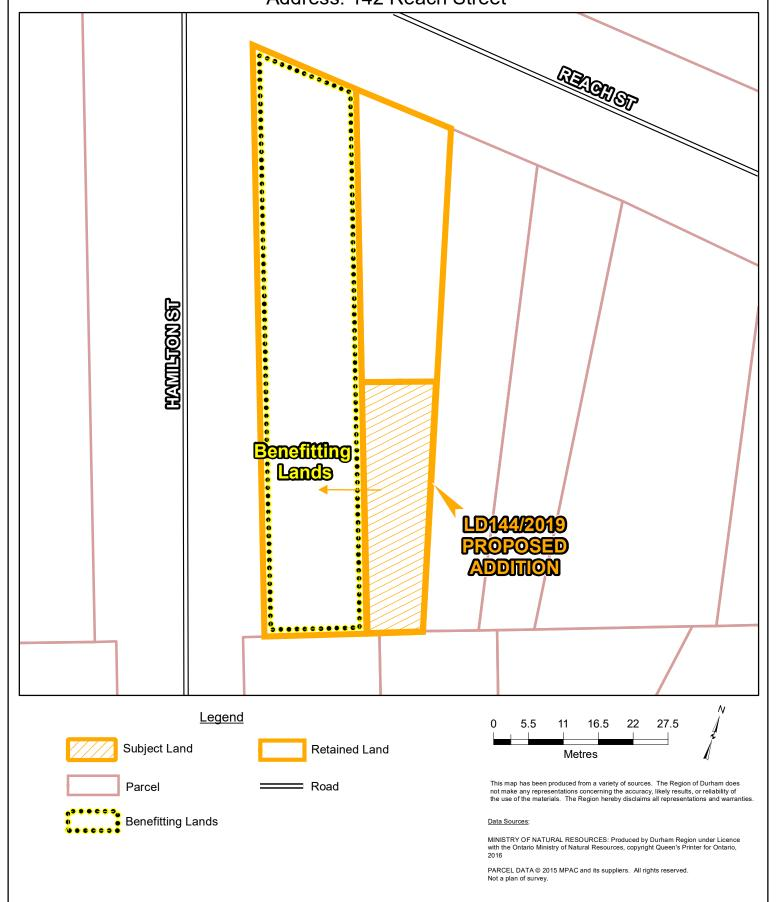
Owner: Lance, Amy & Trevor

Agent: Lance, Gary Location: Lot 29, Conc. 7

Twp. of Uxbridge

Consent to add a vacant 444.6 m2 residential parcel of land to the west, retaining a 497.16 m2 residential parcel of land with an existing dwelling.

Land Division Application No: LD144/2019
Nature of Application: Proposed Addition
Municipality: Township of Uxbridge
Address: 142 Reach Street



#### 10. File: LD 145/2019

Owner: York, Ryan Paget, Devon Agent: York, Ryan

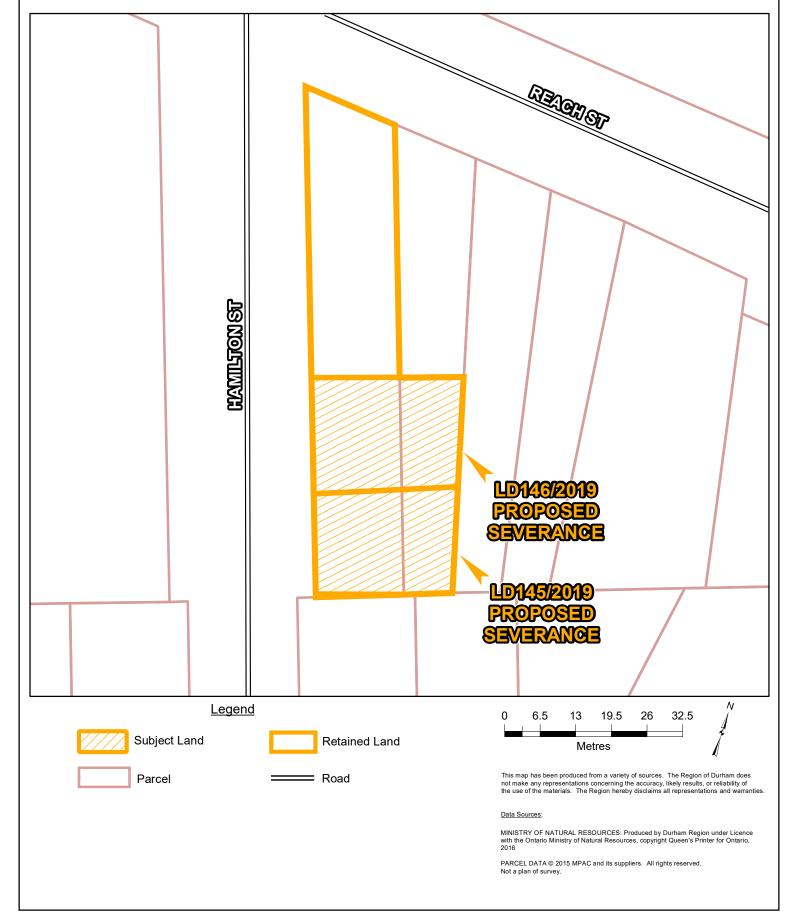
Location: Lot 25 & 26, Conc. BLK 81

Twp. of Uxbridge

Consent to sever a 577.13 m2 residential parcel of land, retaining a 1,314.97 m2 residential parcel of land with an existing dwelling.

# Land Division Application No: LD145/2019 and LD146/2019 Nature of Application: Proposed Severance of Land Municipality: Township of Uxbridge

Address: 140 Reach Street



#### 11. File: LD 146/2019

Owner: York, Ryan Paget, Devon Agent: York, Ryan


Location: Lot 25 & 26, Conc. BLK 81

Twp. of Uxbridge

Consent to sever a 577.13 m2 residential parcel of land, retaining a 737.84 m2 residential parcel of land with an existing dwelling.

# Land Division Application No: LD145/2019 and LD146/2019 Nature of Application: Proposed Severance of Land Municipality: Township of Uxbridge

Address: 140 Reach Street



12. File: LD 147/2019

Owner: 130931 Ontario Ltd. Agent: Miller Planning Services

Location: Lot 8, Conc. 1

City of Oshawa

Consent to grant a 17 m2 servicing easement in favour of the property to the east,

retaining a 1,574.83 m2 commercial parcel of land.

### Land Division Application No: LD147/2019 Nature of Application: Proposed Easement Municipality: City of Oshawa Address: 275 and 283 King Street East **MNGST** Legend 5.5 11 16.5 27.5 Subject Land Retained Land Metres This map has been produced from a variety of sources. The Region of Durham does not make any representations concerning the accuracy, likely results, or reliability of the use of the materials. The Region hereby disclaims all representations and warranties. Parcel - Road Data Sources: MINISTRY OF NATURAL RESOURCES: Produced by Durham Region under Licence with the Ontario Ministry of Natural Resources, copyright Queen's Printer for Ontario, 2016 PARCEL DATA © 2015 MPAC and its suppliers. All rights reserved. Not a plan of survey.

13. File: LD 148/2019

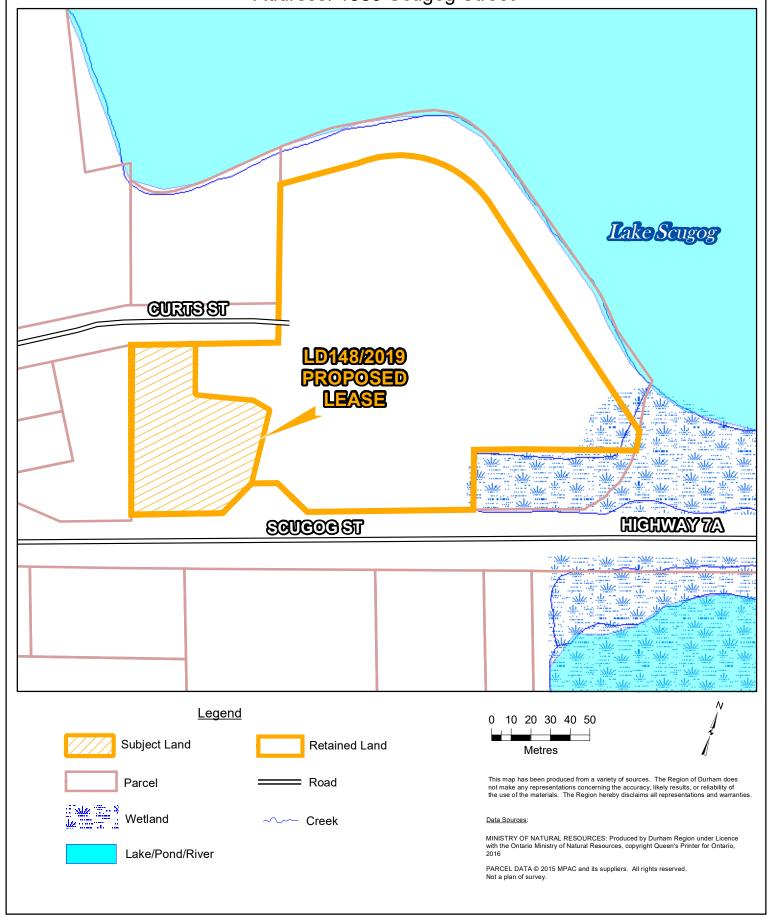
Owner: CP Reiton Properties Ltd. Agent: Dillion Consulting Ltd. Location: Lot Pt Lt 20, Conc. 6

Twp. of Scugog

Consent to grant a lease over 21 years over a 4,285.15 m2 commercial parcel of land,

retaining a 29,524.97 m2 commercial parcel of land.

Land Division Application No: LD148/2019
Nature of Application: Proposed Lease
Municipality: Township of Scugog
Address: 1889 Scugog Street



#### 14. File: LD 149/2019

Owner: Crestview Investment Corporation Agent: Groundswell Urban Planner Inc.

Location: Lot 9, Conc. 3

City of Oshawa

Consent to sever a vacant 10,115 m2 commercial parcel of land, retaining a 10,236.42

m2 commercial parcel of land with an existing structure to remain.

## Land Division Application No: LD149/2019 Nature of Application: Proposed Severance of Land Municipality: City of Oshawa Address: 1319 Airport Boulevard TAUNTON RD KEITH ROSS DR AVIATORUN Legend 10 20 30 40 50 Subject Land Retained Land Metres This map has been produced from a variety of sources. The Region of Durham does not make any representations concerning the accuracy, likely results, or reliability of the use of the materials. The Region hereby disclaims all representations and warranties. Parcel Road Data Sources: MINISTRY OF NATURAL RESOURCES: Produced by Durham Region under Licence with the Ontario Ministry of Natural Resources, copyright Queen's Printer for Ontario, 2016 PARCEL DATA @ 2015 MPAC and its suppliers. All rights reserved. Not a plan of survey.

\_\_\_\_\_

15. File: LD 150/2019

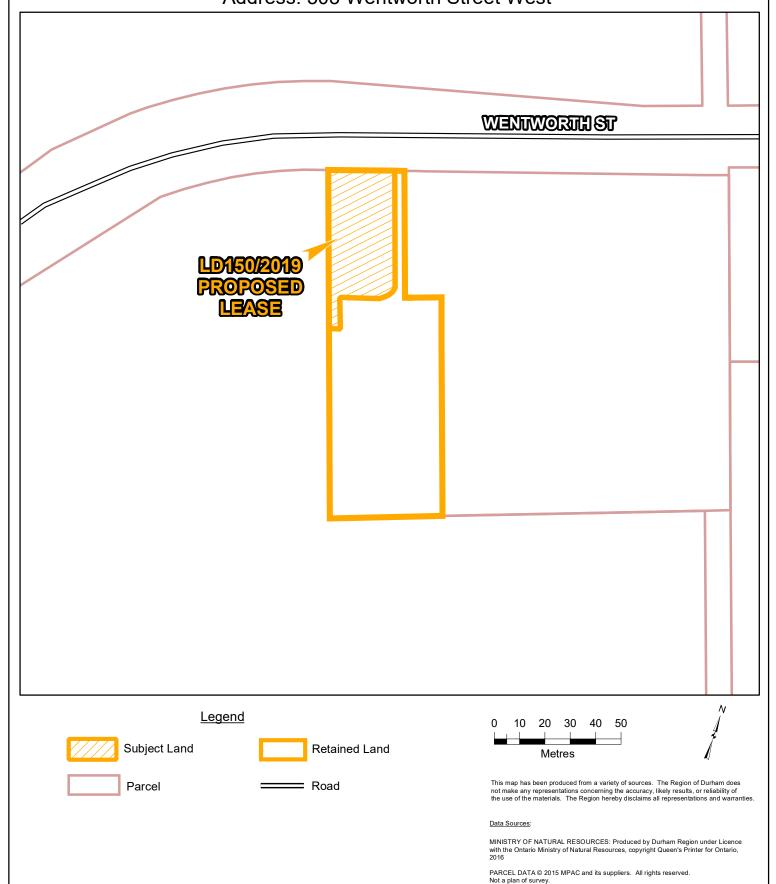
Owner: 2518246 Ontario Inc. Agent: Dillon Consulting Limited Location: Lot 12, Conc. BFC

City of Oshawa

Consent to grant a lease over 21 years over a 1,555.3 m2 commercial parcel of land,

retaining a 3,816.7 m2 commercial parcel of land.

Land Division Application No: LD150/2019
Nature of Application: Proposed Lease
Municipality: City of Oshawa
Address: 503 Wentworth Street West



16. File: LD 151/2019

Owner: Highmark (Pickering) Inc. Agent: The Biglieri group Ltd. Location: Lot 20, Conc. 1

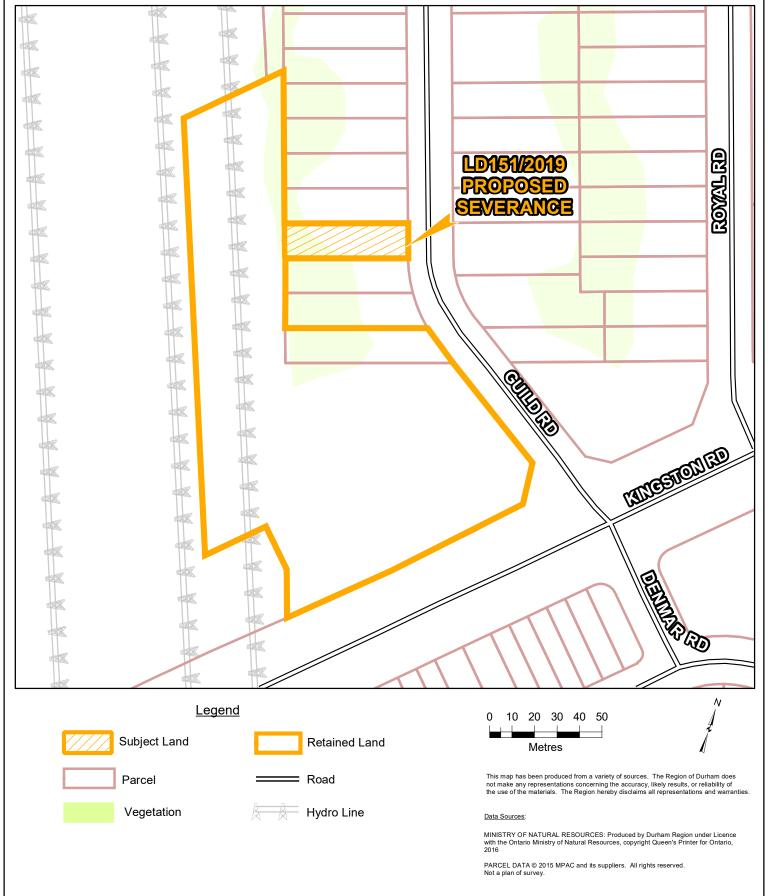
City of Pickering

Consent to sever a vacant 851.9 m2 commercial parcel of land, retaining a 18,012.75 m2

commercial parcel of land.

# Land Division Application No: LD151/2019 Nature of Application: Proposed Severance of Land Municipality: City of Pickering

Address: 1970 Guild Road



#### 17. File: LD 152/2019

Owner: Rudik, Victor

Rudik, Patricia

Agent: Marshall Homes

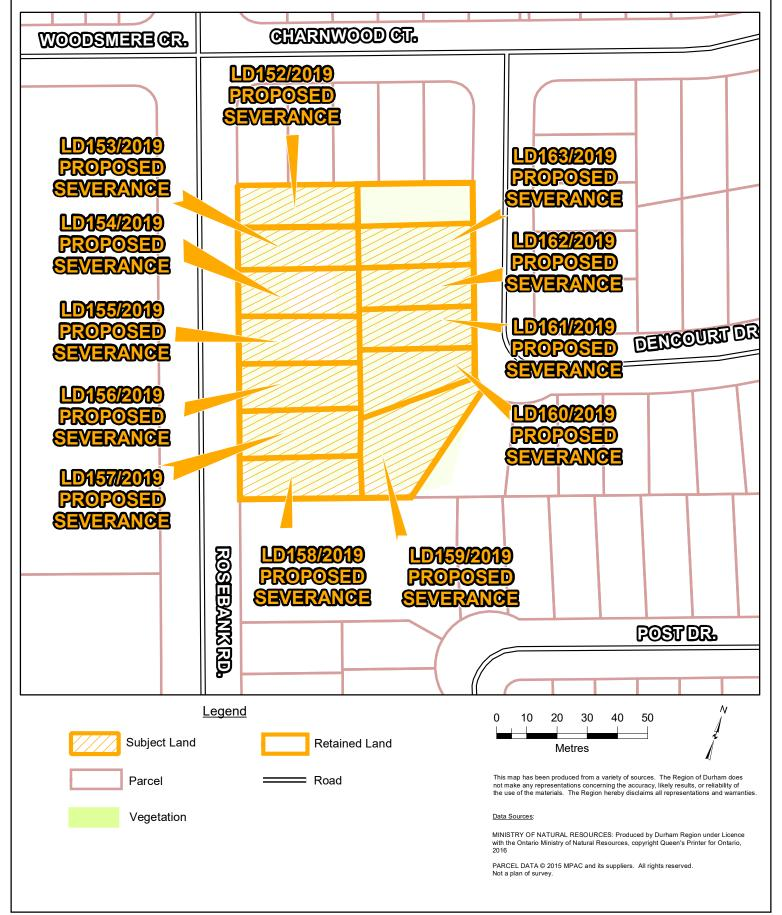
Location: Lot Pt Lt 30, Conc. 1

City of Pickering

Consent to sever 12 residential lots ranging in size from 532.2 m2 to 1,003.8 m2, retaining a 522.5 m2 residential parcel of land.

### Land Division Application No: LD152/2019 through LD163/2019 Nature of Application: Proposed Severances of Land

Municipality: City of Pickering Address: 1855 Rosebank Road



18. File: LD 153/2019

Owner: Rudik, Victor

Rudik, Patricia


Agent: Marshall Homes

Location: Lot Pt Lt 30, Conc. 1

City of Pickering

Consent to sever 12 residential lots ranging in size from 532.2 m2 to 1,003.8 m2,

retaining a 522.5 m2 residential parcel of land.



19. File: LD 154/2019

Owner: Rudik, Victor

Rudik, Patricia


Agent: Marshall Homes

Location: Lot Pt Lt 30, Conc. 1

City of Pickering

Consent to sever 12 residential lots ranging in size from 532.2 m2 to 1,003.8 m2,

retaining a 522.5 m2 residential parcel of land.



20. File: LD 155/2019

Owner: Rudik, Victor

Rudik, Patricia


Agent: Marshall Homes

Location: Lot Pt Lt 30, Conc. 1

City of Pickering

Consent to sever 12 residential lots ranging in size from 532.2 m2 to 1,003.8 m2,

retaining a 522.5 m2 residential parcel of land.



#### 21. File: LD 156/2019

Owner: Rudik, Victor


Rudik, Patricia

Agent: Marshall Homes

Location: Lot Pt Lt 30, Conc. 1

City of Pickering

Consent to sever 12 residential lots ranging in size from 532.2 m2 to 1,003.8 m2, retaining a 522.5 m2 residential parcel of land.



22. File: LD 157/2019

Owner: Rudik, Victor

Rudik, Patricia


Agent: Marshall Homes

Location: Lot Pt Lt 30, Conc. 1

City of Pickering

Consent to sever 12 residential lots ranging in size from 532.2 m2 to 1,003.8 m2,

retaining a 522.5 m2 residential parcel of land.



#### 23. File: LD 158/2019

Owner: Rudik, Victor


Rudik, Patricia

Agent: Marshall Homes

Location: Lot Pt Lt 30, Conc. 1

City of Pickering

Consent to sever 12 residential lots ranging in size from 532.2 m2 to 1,003.8 m2, retaining a 522.5 m2 residential parcel of land.



#### 24. File: LD 159/2019

Owner: Rudik, Victor


Rudik, Patricia

Agent: Marshall Homes

Location: Lot Pt Lt 30, Conc. 1

City of Pickering

Consent to sever 12 residential lots ranging in size from 532.2 m2 to 1,003.8 m2, retaining a 522.5 m2 residential parcel of land.



25. File: LD 160/2019

Owner: Rudik, Victor

Rudik, Patricia


Agent: Marshall Homes

Location: Lot Pt Lt 30, Conc. 1

City of Pickering

Consent to sever 12 residential lots ranging in size from 532.2 m2 to 1,003.8 m2,

retaining a 522.5 m2 residential parcel of land.



26. File: LD 161/2019

Owner: Rudik, Patricia


Rudik, Victor

Agent: Marshall Homes

Location: Lot Pt Lt 30, Conc. 1

City of Pickering

Consent to sever 12 residential lots ranging in size from 532.2 m2 to 1,003.8 m2, retaining a 522.5 m2 residential parcel of land.



#### 27. File: LD 162/2019

Owner: Rudik, Patricia


Rudik, Victor

Agent: Marshall Homes

Location: Lot Pt Lt 30, Conc. 1

City of Pickering

Consent to sever 12 residential lots ranging in size from 532.2 m2 to 1,003.8 m2, retaining a 522.5 m2 residential parcel of land.



28. File: LD 163/2019

Owner: Rudik, Victor

Rudik, Patricia


Agent: Marshall Homes

Location: Lot Pt Lt 30, Conc. 1

City of Pickering

Consent to sever 12 residential lots ranging in size from 532.2 m2 to 1,003.8 m2,

retaining a 522.5 m2 residential parcel of land.



\_\_\_\_\_\_

29. File: LD 164/2019

Owner: Purdue Pharma Inc.

Agent: Borden Ladner Gervais LLP Location: Lot Pt Lt 30, Conc. BFC

City of Pickering

Consent to sever a 2.026 ha of industrial parcel of land, retaining a 1.006 ha industrial

parcel of land.

# Land Division Application No: LD164/2019 Nature of Application: Proposed Severance of Land Municipality: City of Pickering Address: 575 Granite Court **ब्हर्स्याम्ब**र् Legend 100 Subject Land Retained Land Metres This map has been produced from a variety of sources. The Region of Durham does not make any representations concerning the accuracy, likely results, or reliability of the use of the materials. The Region hereby disclaims all representations and warranties. Parcel = Road Vegetation Data Sources: Creek MINISTRY OF NATURAL RESOURCES: Produced by Durham Region under Licence with the Ontario Ministry of Natural Resources, copyright Queen's Printer for Ontario, 2016 Railway PARCEL DATA © 2015 MPAC and its suppliers. All rights reserved. Not a plan of survey.

\_\_\_\_\_

6. Date of Next Meeting: January 13, 2020

#### 7. Adjournment