

# The Regional Municipality of Durham Land Division Committee Meeting Monday, January 13, 2020

# 1:00 P.M

# Lower Level Boardroom (LL-C) Regional Headquarters Building 605 Rossland Road East, Whitby

Notice to Individuals Regarding the Collection, Use and Disclosure of Personal Information:

Written correspondence submitted in paper copy or electronically to Regional Council or Committees, including personal information such as home address, telephone number and email address, will become part of the public record. It will be collected and maintained for the purposes of creating a record and may be available to the general public pursuant to the Municipal Act, 2001 and any other relevant Acts. References in oral submissions made by delegations will also become part of the public record. Questions about this collection of information should be addressed to the Regional Clerk - Director of Legislative Services, Corporate Services Department.

## 1. Adoption of Minutes

Land Division Committee meeting held on December 9, 2019

## 2. Review Consent Application/Correspondence

Public Deputations and consideration of consent applications will begin at 1:00 P.M

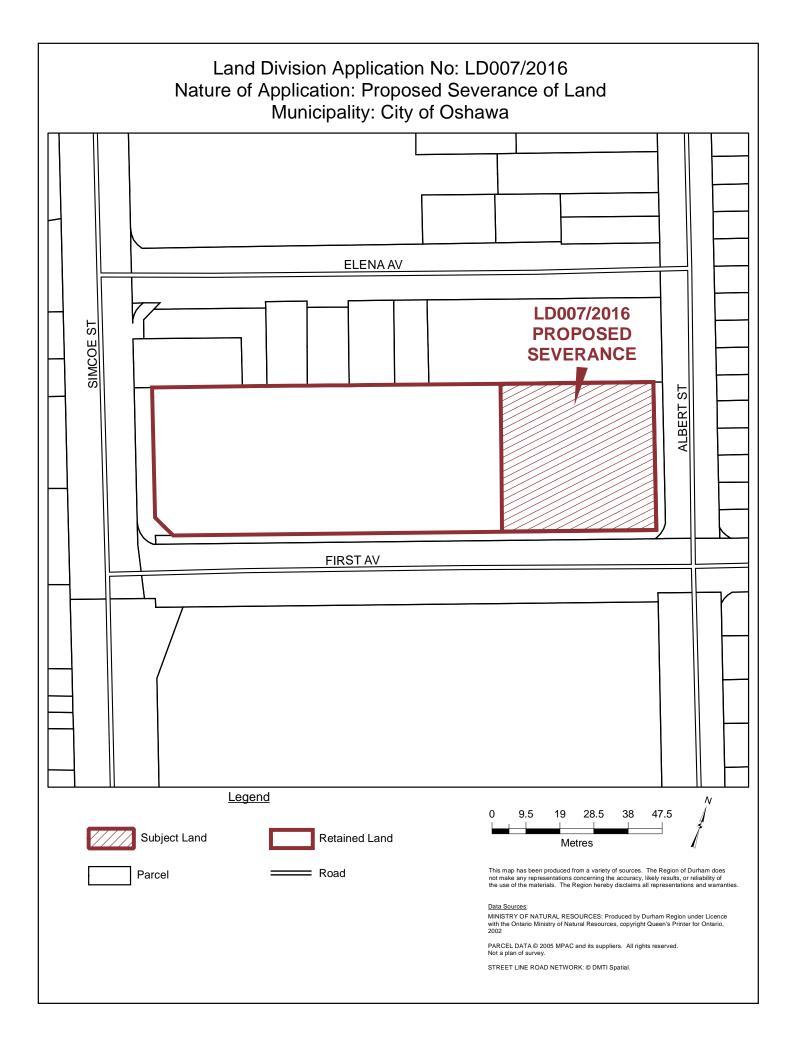
#### 3. Other Business

4. Recess

### 5. Consideration of Consent Applications

## 1. File: LD 007/2016

**Tabled: January 15, 2018** Owner: 1929572 Ontario Ltd. c/o Ali Mirkarimi Agent: The Biglieri Group Ltd. Location: Lot 10, Conc. 1 City of Oshawa Consent to sever a 1,882.86 m2 vacant residential parcel of land, retaining a 3,887.4 m2 residential parcel of land with an existing building.

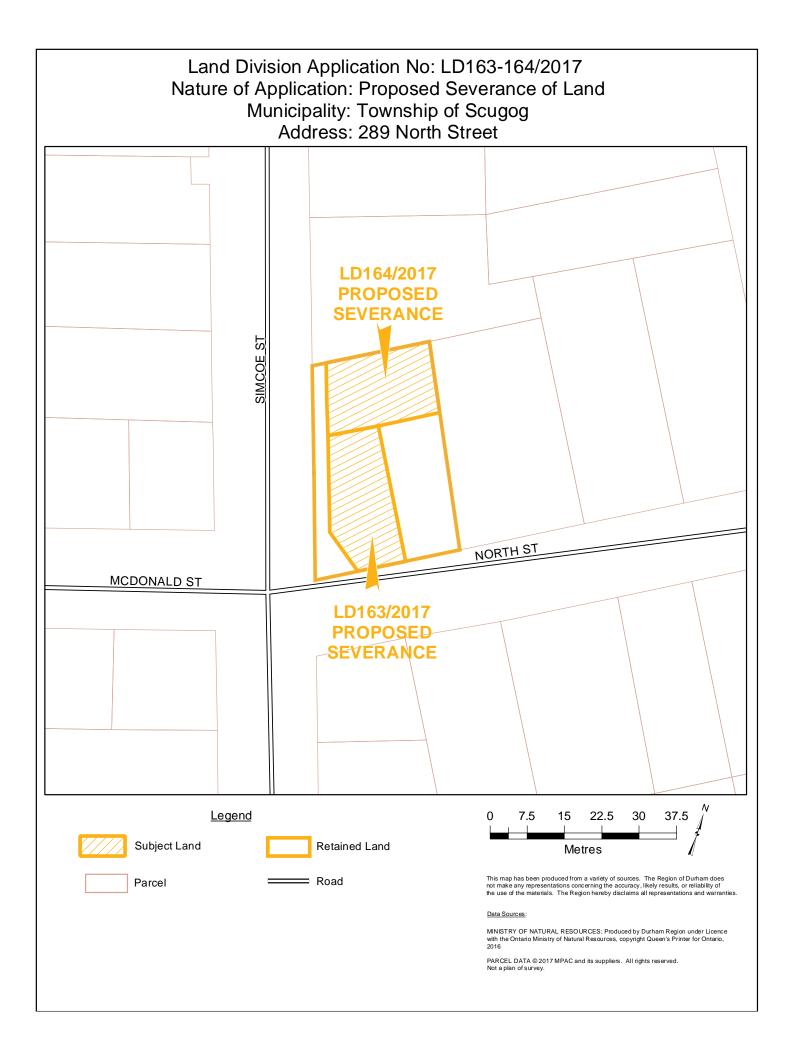


2. File: LD 163/2017

#### Tabled: January 15, 2018

Owner: 2565072 Ontario Ltd. Agent: Sol-Arch Location: Lot 19, Conc. 6 Twp. of Scugog (former Scugog Island)

Consent to sever a 338 m2 vacant residential parcel of land, retaining a 327.4 m2 residential parcel of land with an existing dwelling to be relocated. **Note: Location Map on next page** 




3. File: LD 164/2017

#### Tabled: January 15, 2018

Owner: 2565072 Ontario Ltd. Agent: Sol-Arch Location: Lot 19, Conc. 6 Twp. of Scugog (former Scugog Island)

Consent to sever a 321.8 m2 vacant residential parcel of land, retaining a 327.4 m2 residential parcel of land with an existing dwelling to be relocated. **Note: Location Map on next page** 

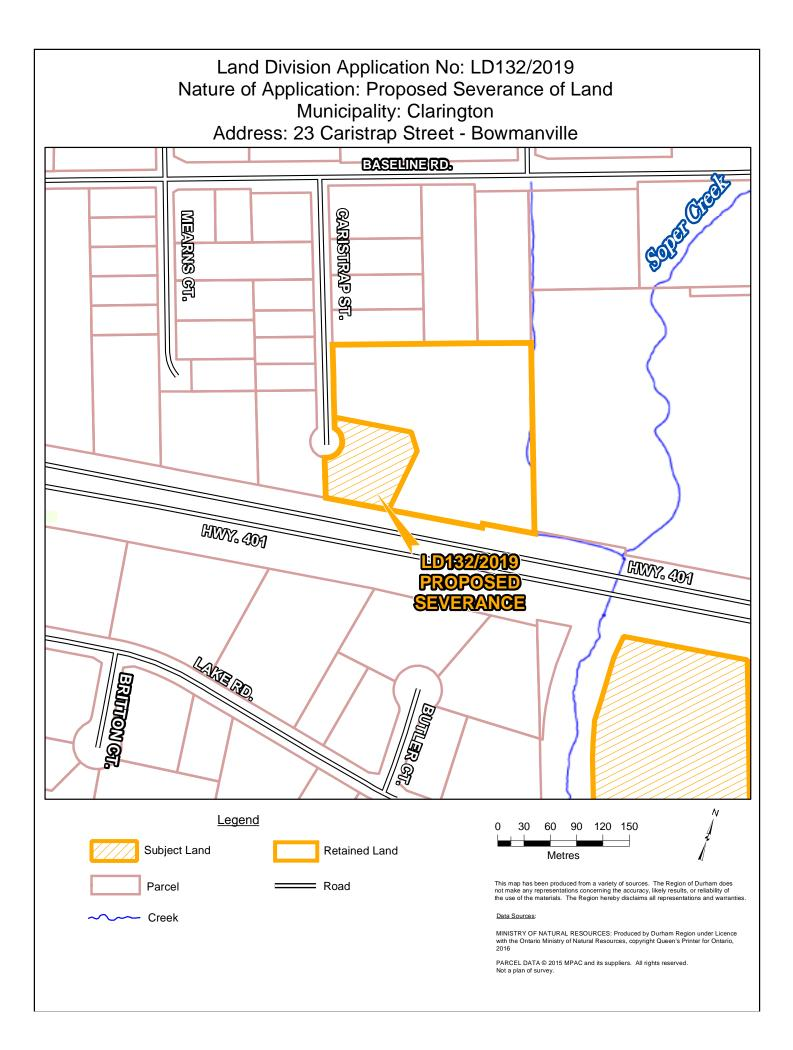


4. File: LD 132/2019

### Tabled: November 4, 2019

Owner: Abzac Canada Inc. Agent: The Biglieri Group Ltd. Location: Lot 8, Conc. BFC Mun. of Clarington

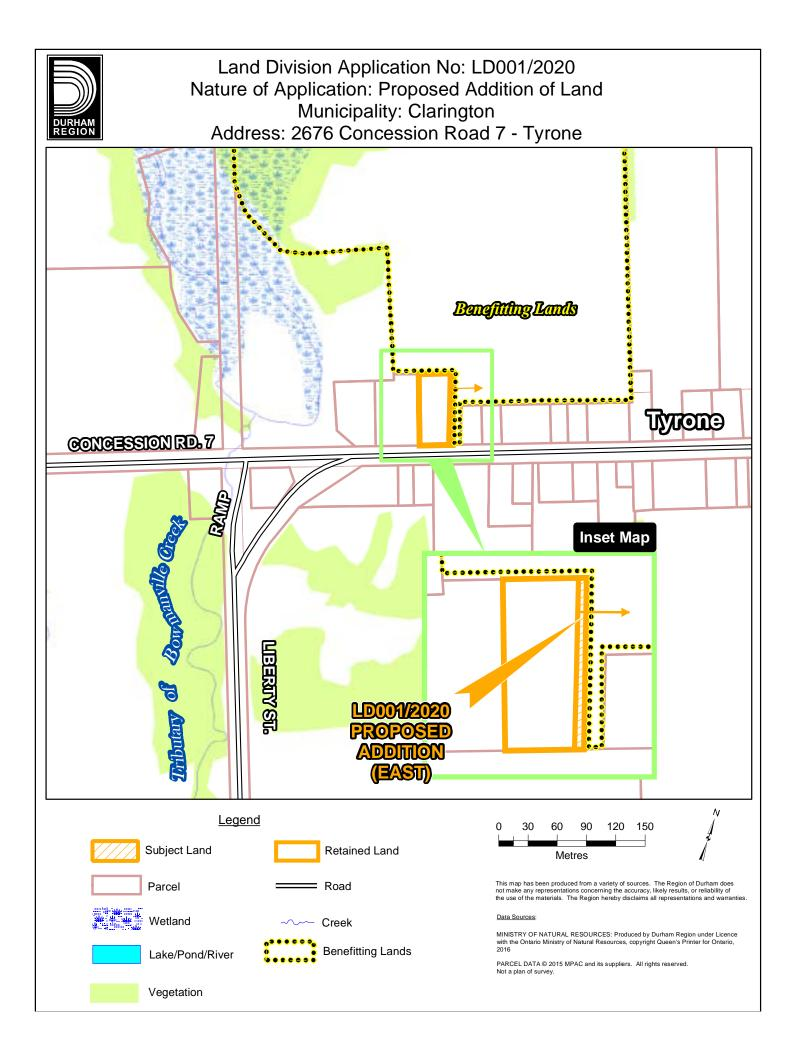
Consent to sever an 8,070.1 m2 industrial parcel of land, retaining a 37.052.7 m2 industrial parcel of land.



5. File: LD 001/2020

Owner: 1983215 Ontario Ltd. Agent: Kabir, Hena Location: Lot Pt Lt 10, Conc. 7 Mun. of Clarington

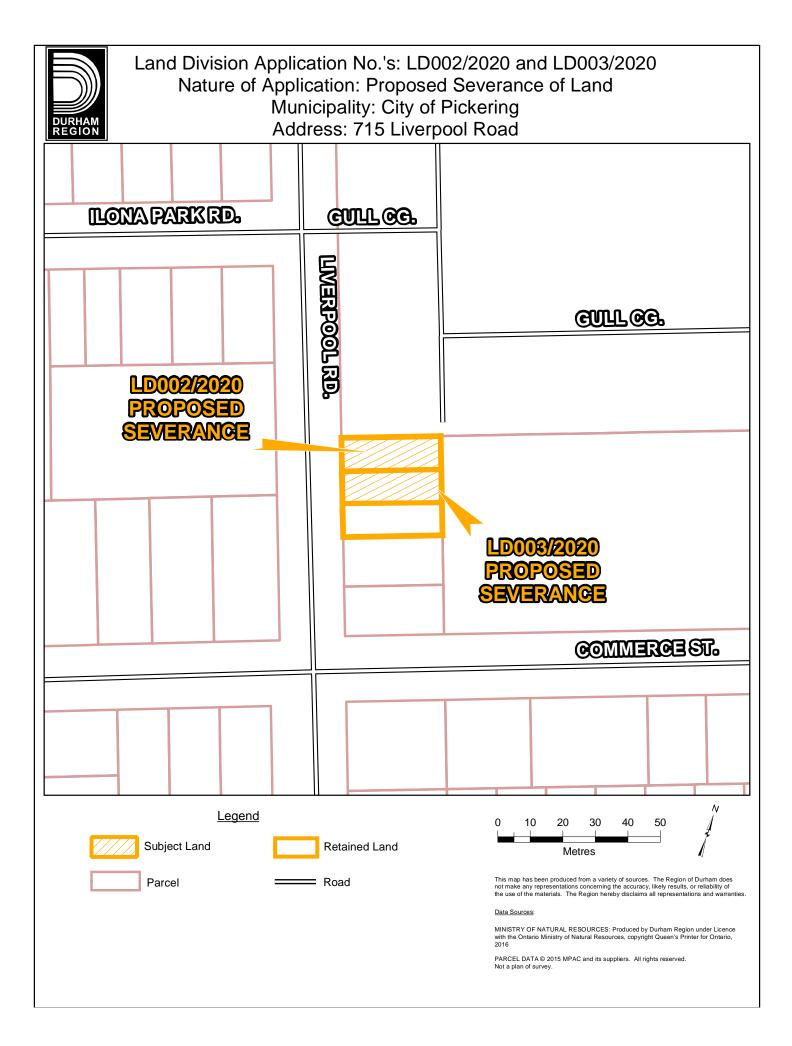
Conset to add a vacant 292 m2 hamlet loy to the east, retaining a 2,247 m2 hamlet lot with an existing dwelling.



6. File: LD 002/2020

Owner: Cameron, Allan Kent Agent: Santos, Adam Location: Lot 22, Conc. Range 3 City of Pickering


Consent to sever a 309.68 m2 commercial parcel of land, retaining a 619.36 m2 commercial parcel of land with and existing dwelling to be demolished. **Note: Location Map on next page** 



7. File: LD 003/2020

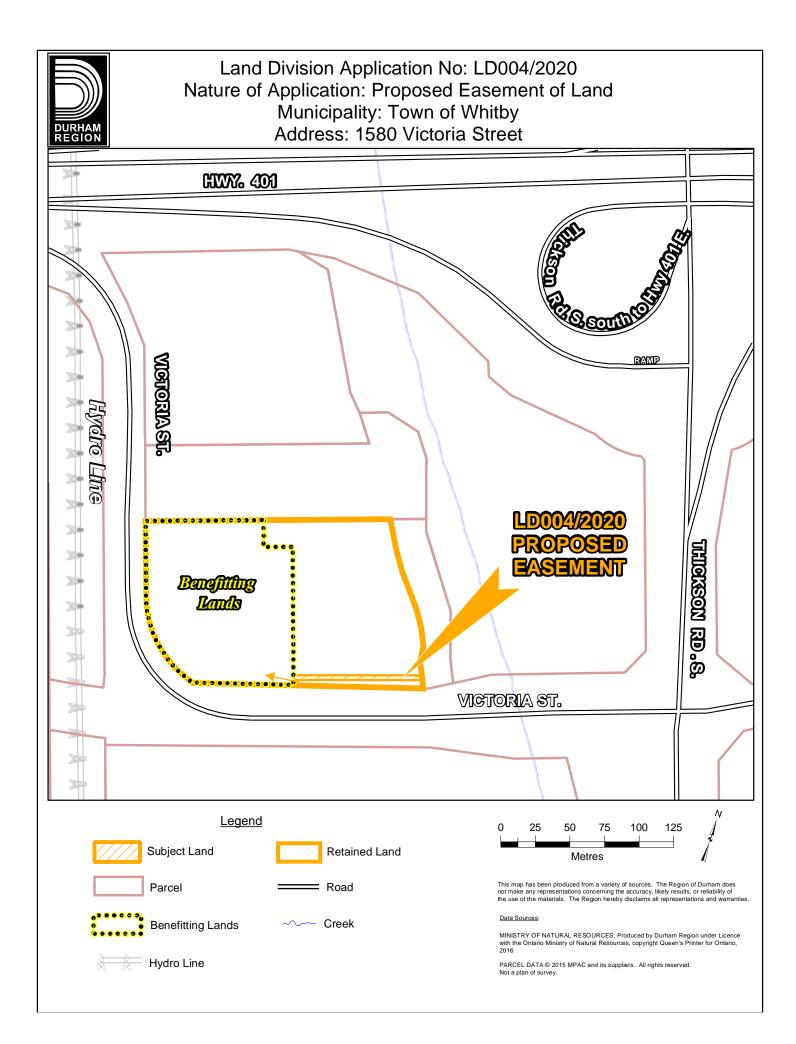
Owner: Cameron, Allan Kent Agent: Santos, Adam Location: Lot 22, Conc. Range 3 City of Pickering

Consent to sever a 309.68 m2 commercial parcel of land, retaining a 619.36 m2 commercial parcel of land with and existing dwelling to be demolished. **Note: Location Map on next page** 



Owner: Victoria Street Strorage Corp Agent: Glen Schnarr & Associates Inc. Location: Town of Whitby

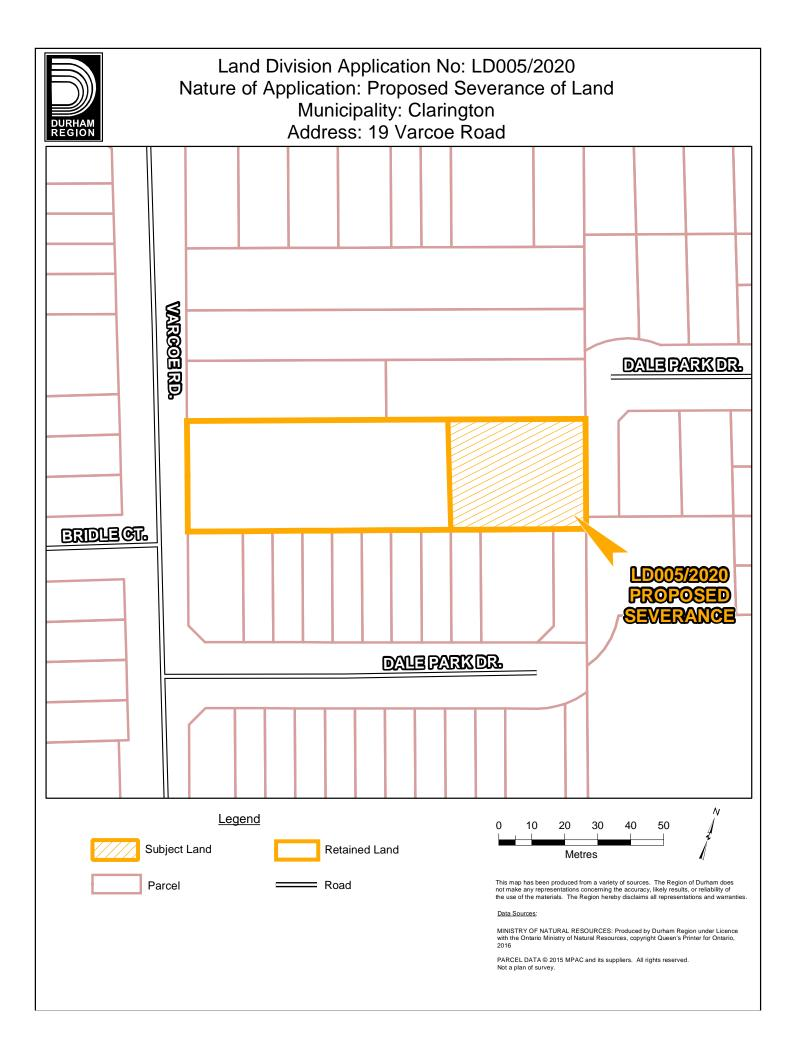
Consent to grant a servicing easement over a 1.123 ha commercial parcel of land in favour of the property to the west, retaining a 1.057 ha commercial parcel of land. **Note: Location Map on next page** 



9. File: LD 005/2020

Owner: Santos, Troyhann Agent: D.G Biddle and Associates Ltd. Location: Mun. of Clarington

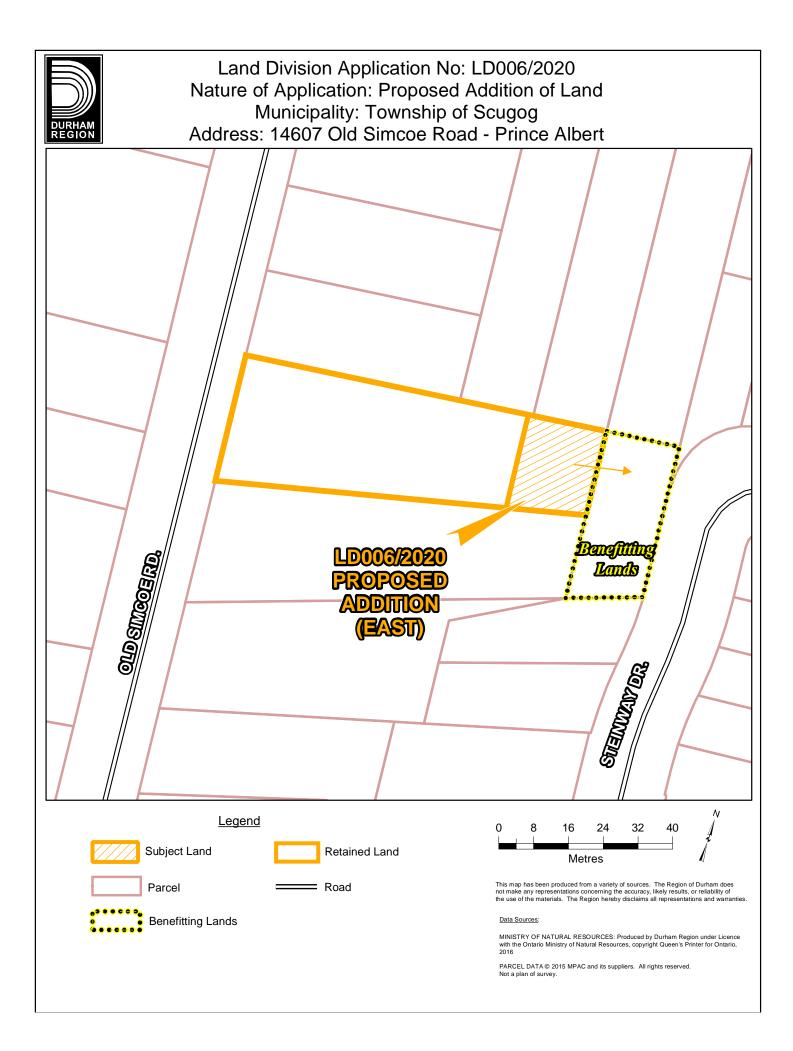
Consent to sever a vacant 0.141 ha residential parcel of land, retaining a 0.246 ha residential parcel of land with an existing dwelling to remain. **Note: Location Map on next page** 



#### 10.File: LD 006/2020

Owner: Froats, Jordan Froats, Katy Location: Twp. of Scugog

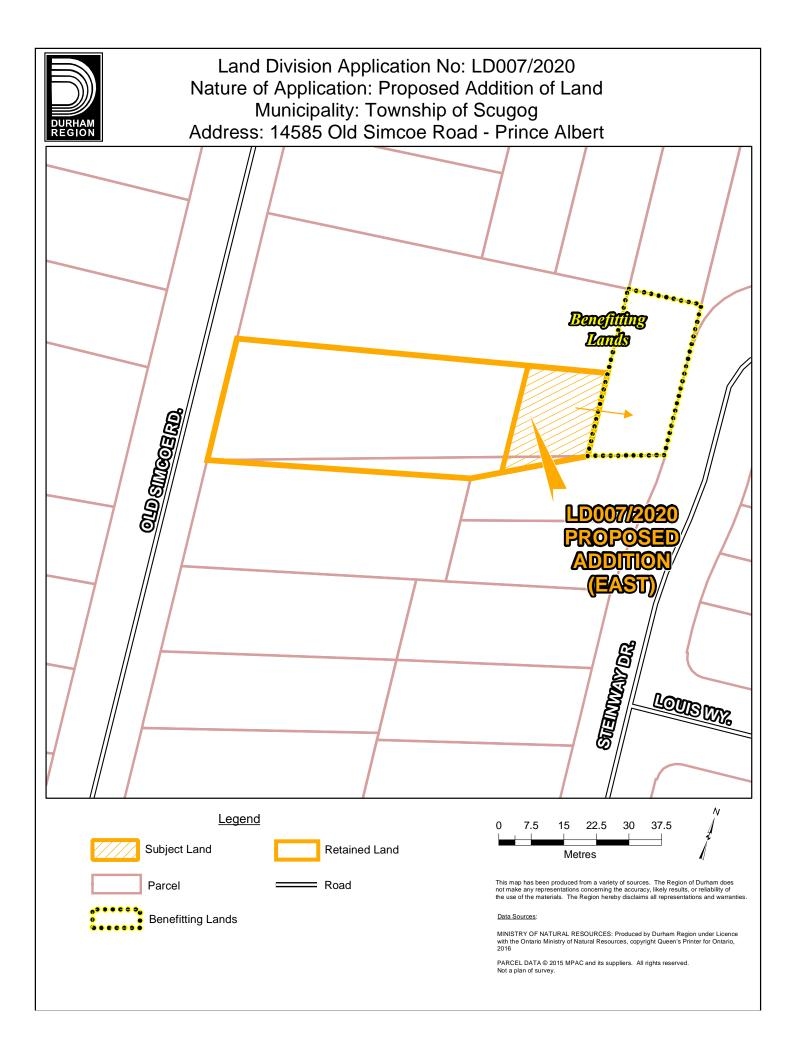
Consent to add a vacant 412 m2 residential parcel of land to the East, retaining a 1,887 m2 residential parcel of land.



#### 11.File: LD 007/2020

Owner: Gardiner, Brian Gardiner, Jennifer Location: Lot 17, Conc. 5 Twp. of Scugog

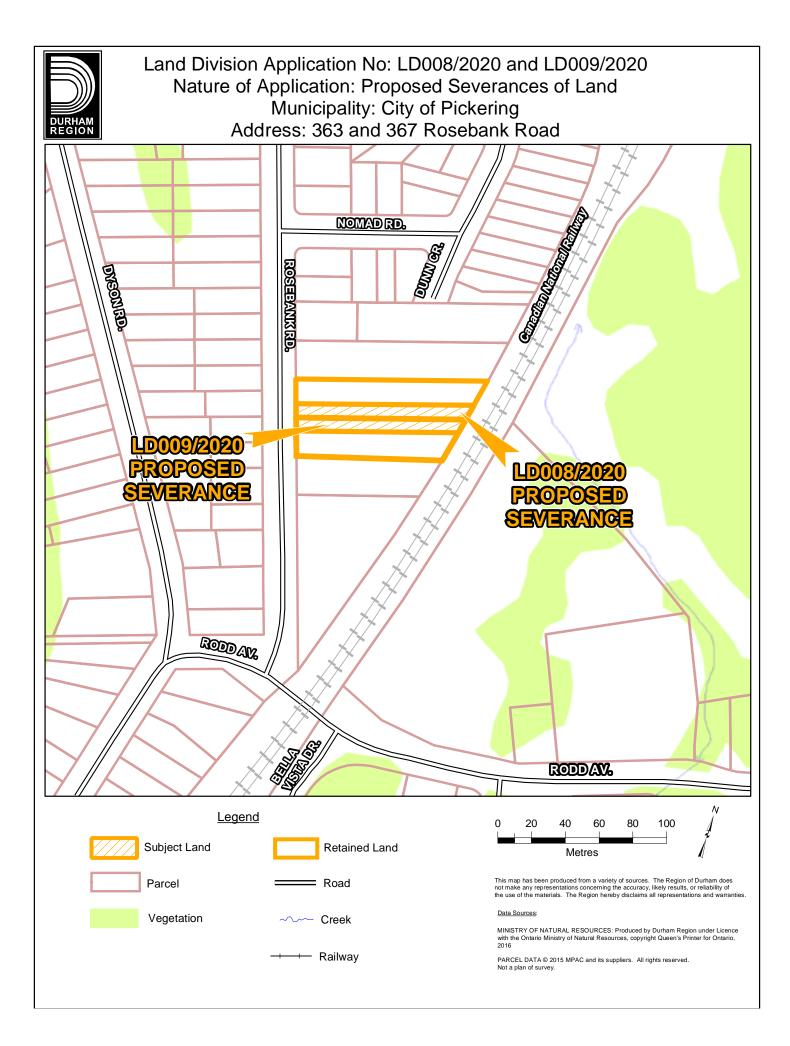
Consent to add a vacant 412 m2 residential parcel of land t the east, retaining a 1,887 m2 residential parcel of land with an existing dwelling to be retained. **Note: Location Map on next page** 



#### 12. File: LD 008/2020

Owner: Plentitude Inc. Pare, Judith Lynn Agent: Harris, Candace Location: Lot 30, Conc. Range 2 City of Pickering


Consent to add a vacant 781.4 m2 residential parcel of land to the south, retaining a 1,671.8 m2 residential parcel of land with an existing dwelling to be demolished. **Note: Location Map on next page** 



13. File: LD 009/2020

Owner: Plentitude Inc. Agent: Harris, Candace Location: Lot 30, Conc. Range 2 City of Pickering

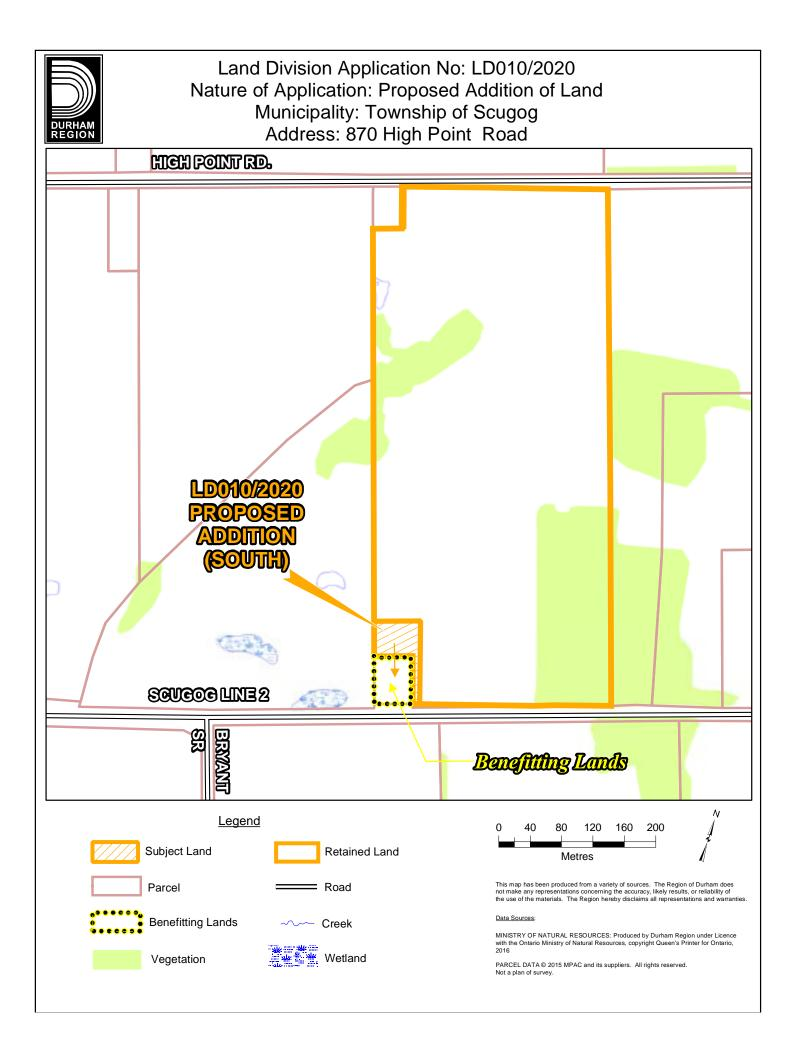
Consent to sever a 1,529 m2 residential parcel of land, retaining a 1,397.3 m2 residential parcel of land with an existing dwelling to be demolished. **Note: Location Map on next page** 



14. File: LD 010/2020

Owner: Smith, Colleen Maggie Smith, Robert Norman Agent: H F Grander Co. Ltd. Location: Lot 9, Conc. 2 Twp. of Scugog (former Reach)

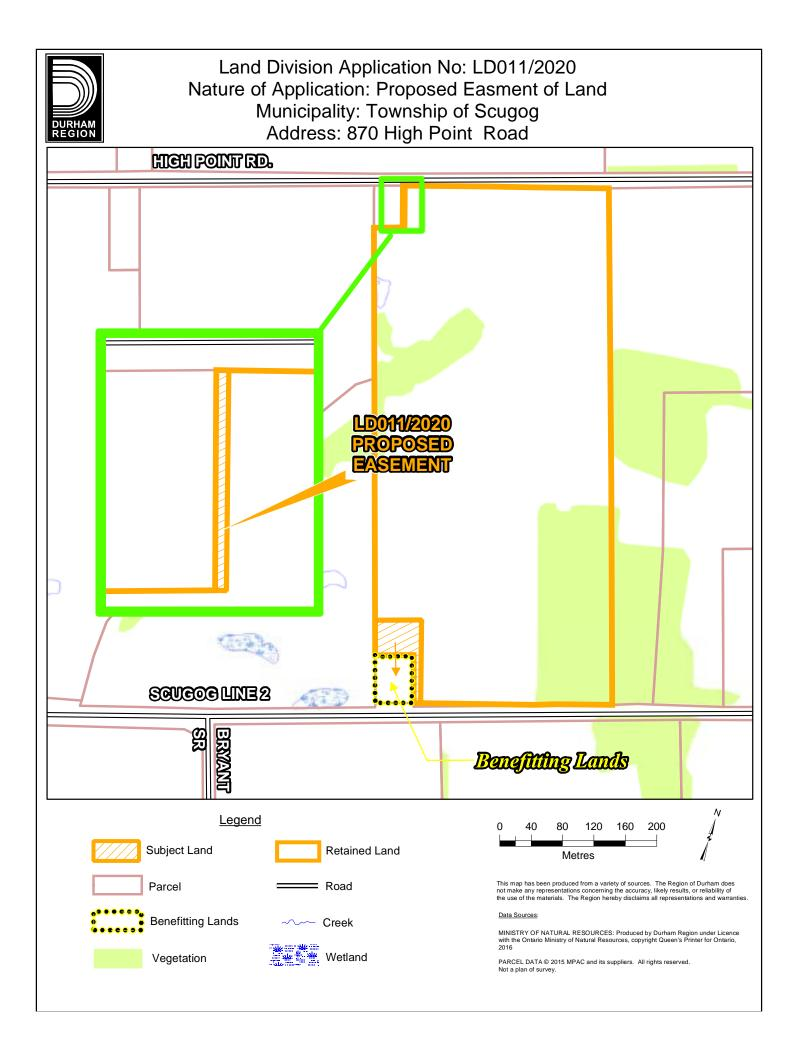
Consent to add a vacant 0.310 ha agricultural parcel of land to the south, retaining a 19.067 ha agricultural parcel of land. **Note: Location Map on next page** 



#### 15. File: LD 011/2020

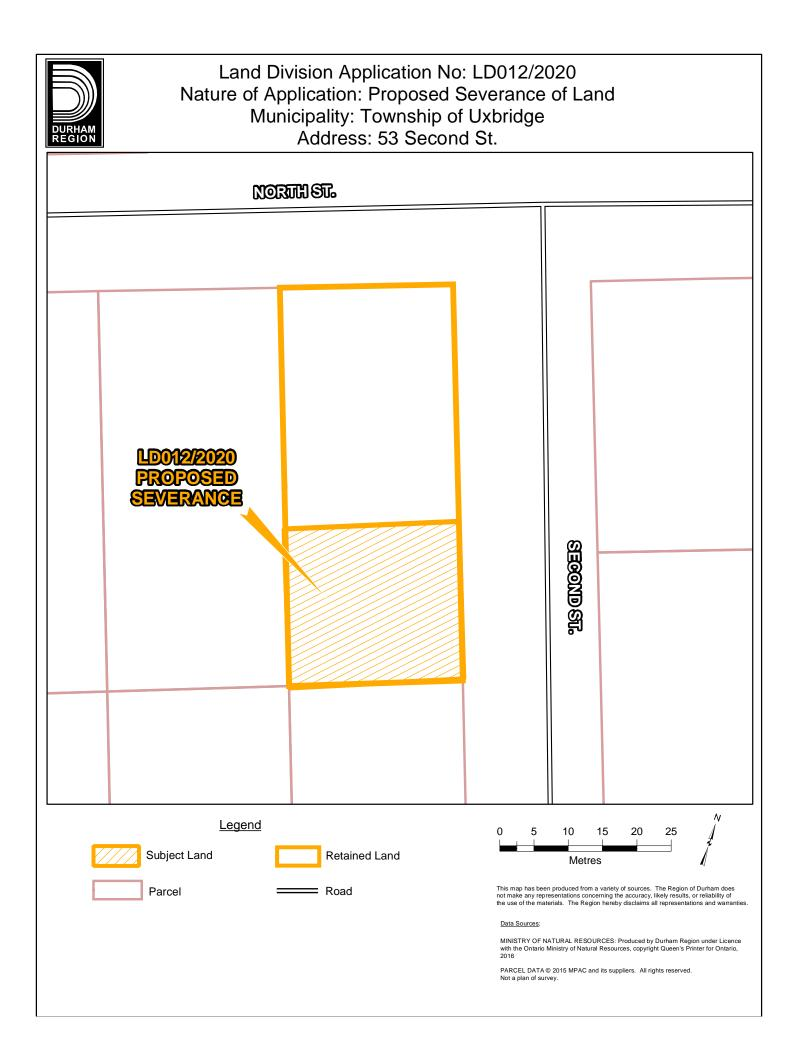
Owner: Smith, Robert Norman Agent: H F Grander Co. Ltd. Location: Lot 9, Conc. 2 Twp. of Scugog (former Reach)

Consent to grant a 0.013 ha servicing easement in favour of the property to the north retaining a 19.054 ha agricultural parcel of land. **Note: Location Map on next page** 



Owner: Eden, Kimberly Eden, Kyle Agent: H F Grander Co. Ltd. Location: Lot 32, Conc. 6 Twp. of Uxbridge

Consent to sever a 625 m2 residential parcel of land, retaining a 951 m2 residential parcel of land.



# 6. Date of Next Meeting

# 7. Adjournment