

# The Regional Municipality of Durham

# Planning & Economic Development Committee Agenda

Council Chambers Regional Headquarters Building 605 Rossland Road East, Whitby

# Tuesday, September 7, 2021

9:30 AM

Please note: In an effort to help mitigate the spread of COVID-19, and to generally comply with the directions from the Government of Ontario, it is requested in the strongest terms that Members participate in the meeting electronically. Regional Headquarters is closed to the public, all members of the public may view the Committee meeting via live streaming, instead of attending the meeting in person. If you wish to register as a delegate regarding an agenda item, you may register in advance of the meeting by noon on the day prior to the meeting by emailing delegations@durham.ca and will be provided with the details to delegate electronically.

- 1. Roll Call
- 2. **Declarations of Interest**
- 3. **Adoption of Minutes** 
  - Planning & Economic Development Committee meeting - June 1, 2021

Pages 6 - 25

#### **Statutory Public Meetings** 4.

4.1 Application to Amend the Durham Regional Official Plan, submitted by Vissers Sod Farm to permit the severance of a dwelling rendered surplus to a farming operation as a result of the consolidation of nonabutting farm parcels in the Municipality of Clarington, File: OPA 2021-007 (2021-P-18)

26 - 34

- Presentation A)
  - Ashley Yearwood, Project Planner

- 3 -		,,	
	B)	Public Input	
	C)	Report	
4.2	Application to Amend the Durham Regional Official Plan, submitted by Wichcoron Holding Limited, to permit the establishment of a golf course in the Town of Whitby, File: OPA 2021-006 (2021-P-19)		
	A)	Presentation	
		1. Lori Riviere-Doersam, Principal Planner	
	B)	Public Input	
	C)	Report	
4.3	App by E #6 t sub (202	45 - 54	
	A)	Presentation	
		1. Lori Riviere-Doersam, Principal Planner	
	B)	Public Input	
		<ol> <li>Matthew Cory, Mark Flowers, John Spina, Brian Henshaw, Steve Schaefer and Christine Hill, on behalf of Bridgebrook Corp.</li> </ol>	
	C)	Correspondence	
		1. Kathy Givelas	55
		2. Cathy McArthur	56 - 58
		3. Cade Holter	59
		4. George Kydd	60 - 64
		5. Andrew Creary	65 - 67
		6. Melinda Winter	68 - 69
		7. Javier Moreno	70
		8. Ashley Fedrigo	71 - 72
		9. Jack Ballinger	73
		10. Lee Cooper	74 - 77

-	_			1
1 1 1	ке	n	nr	Г
$\boldsymbol{\omega}$	· \C	יט	91	L

4.4 Envision Durham: Proposed Regional Official Plan Amendment – Policies and Delineations for Protected Major Transit Station Areas, File: OPA 2021-003 (2021-P-21)

78 - 215

#### A) Presentation

 Colleen Goodchild, Manager, Policy Planning and Special Studies

# B) Public Input

- 1. Adrian Litavski, Johnston Litavski Ltd., on behalf of Alpa Pre-Engineered Panel Systems Inc.
- 2. Jae Truesdell, Director, Corporate Affairs, SmartCentres REIT
- 3. Billy Tung, KLM Planning Partners Inc., on behalf of 1044971 Ontario Limited
- 4. Emma West, Bousfields Inc.

# C) Correspondence

1. Maurizio Rogato, Blackthorn Development Corp., on behalf of 2400245 Ontario Inc.

216 - 219

 Jonathan Rodger, Zelinka Priamo Ltd., on behalf of CP REIT Ontario Properties Limited

220 - 223

3. Billy Tung, KLM Planning Partners Inc., on behalf of 1044971 Ontario Limited

224 - 226

# D) Report

# 5. Delegations

There are no delegations

## 6. Presentations

6.1 Gary Muller, Director of Planning; Melanie Hare, Urban Strategies; and Jamie Cook, Watson and Associates, re: Envision Durham, Growth Management Study and Land Needs Assessment Update

# 7. Planning

- 7.1 Correspondence
- 7.2 Reports
  - A) Durham Environmental Advisory Committee (DEAC) Post-Secondary Student Membership Appointment (2021-P-22)

227 - 228

# 8. Economic Development

- 8.1 Correspondence
- 8.2 Reports

There are no Economic Development Reports to be considered

# 9. Advisory Committee Resolutions

- 9.1 Durham Environmental Advisory Committee
  - A) Appointment of DEAC Representative on the Friends of Second Marsh Board of Directors

229 - 230

Recommendation: For approval and subsequent recommendation to Regional Council

## 10. Confidential Matters

There are no confidential matters to be considered

## 11. Other Business

11.1 Introduction of Paul Frizado, Director, Broadband Services

# 12. Date of Next Meeting

Tuesday, October 5, 2021 at 9:30 AM

# 13. Adjournment

Notice regarding collection, use and disclosure of personal information:

Written information (either paper or electronic) that you send to Durham Regional Council or Committees, including home address, phone numbers and email addresses, will become part of the public record. This also includes oral submissions at meetings. If you have any questions about the collection of information, please contact the Regional Clerk/Director of Legislative Services.

If this information is required in an accessible format, please contact 1-800-372-1102 ext. 2097.

# The Regional Municipality of Durham

#### **MINUTES**

#### PLANNING & ECONOMIC DEVELOPMENT COMMITTEE

# Tuesday, June 1, 2021

A regular meeting of the Planning & Economic Development Committee was held on Tuesday, June 1, 2021 in the Council Chambers, Regional Headquarters Building, 605 Rossland Road East, Whitby, Ontario at 9:30 AM. Electronic participation was offered for this meeting.

#### 1. Roll Call

Present: Councillor Ryan, Chair

Councillor Joe Neal, Vice-Chair

Councillor Grant
Councillor Highet
Councillor Kerr
Councillor Lee
Councillor Yamada
Regional Chair Henry

\* all members of Committee participated electronically

Also

Present: Councillor Ashe attended for part of the meeting

Councillor Crawford attended for part of the meeting

Councillor Dies Councillor Smith Councillor Wotten

Staff

Present: E. Baxter-Trahair, Chief Administrative Officer

- B. Bridgeman, Commissioner of Planning and Economic Development
- B. Anderson, Principal Planner
- C. Boyd, Solicitor, Corporate Services Legal Services
- H. Finlay, Senior Planner
- S. Gill, Director, Economic Development and Tourism
- C. Goodchild, Manager, Policy Planning & Special Studies
- R. Inacio, Systems Support Specialist, Corporate Services IT
- S. Jibb, Manager, Economic Development, Agriculture and Rural Affairs
- G. Muller, Director of Planning
- G. Pereira, Manager, Transportation Planning
- D. Perkins, Planner
- N. Prasad, Committee Clerk, Corporate Services Legislative Services
- L. Riviere-Doersam, Principal Planner
- K. Ryan, Senior Solicitor, Corporate Services Legal Services

- S. Salomone, Manager, Economic Development, Business Development and Investment
- J. Severs, Manager, Economic Development, Marketing and Cluster Development
- L. Trombino, Manager, Plan Implementation
- T. Fraser, Committee Clerk, Corporate Services Legislative Services

A moment of silence was observed in recognition of National Indigenous History Month and for the 215 children whose remains were found at a former residential school on the land of the Tk'emlúps te Secwépemc First Nation in Kamloops, British Columbia.

#### 2. Declarations of Interest

There were no declarations of interest.

# 3. Adoption of Minutes

Moved by Regional Chair Henry, Seconded by Councillor Lee, (36) That the minutes of the following meetings be adopted:

- Regular Planning & Economic Development Committee meeting held on May 4, 2021; and
- Special Planning & Economic Development Committee meeting held on May 7, 2021.

## **CARRIED**

# 4. Statutory Public Meetings

4.1 Application to Amend the Durham Regional Official Plan, submitted by 1725596 Ontario Limited to permit the severance of a dwelling rendered surplus to a farming operation as a result of the consolidation of non-abutting farm parcels, in the Municipality of Clarington, File: OPA 2021-001 (2021-P-10)

The Chair advised that this portion of the Planning & Economic Development Committee meeting constitutes the Statutory Public Information meeting under the Planning Act for a proposed amendment to the Durham Regional Official Plan. He noted that the purpose of the public meeting is to provide the public with information about the proposed amendment and to hear any submissions.

# A) Presentation

Lori Riviere-Doersam, Principal Planner, Planning Division, provided a presentation outlining the details of Report #2021-P-10 of the Commissioner of Planning and Economic Development. She advised that an application has been submitted by Clark Consulting Services, on behalf of 1725596 Ontario Limited, to permit the severance of a dwelling rendered surplus as a result of the

consolidation of non-abutting farms. The subject site is municipally known as 40 Station Street in the Municipality of Clarington and is located on the north side of Station Street, east of Highway 35/115. She provided an overview of the application and land use policy considerations. She also advised that to date there has been no objections from circulated agencies and no public submissions have been received related to the proposed amendment.

The Chair asked if there were any persons in attendance who wished to make a submission or ask any questions.

# B) <u>Delegations</u>

1. Jacqueline Mann, Clark Consulting Services

Jacqueline Mann, participating electronically, appeared with respect to the application to amend the Durham Regional Official Plan submitted on behalf of 1725596 Ontario Limited. She advised that she is the applicants' agent and was present to answer any questions on Report #2021-P-10.

# C) Report

Moved by Councillor Kerr, Seconded by Regional Chair Henry,

- (37) A) That Report #2021-P-10 of the Commissioner of Planning and Economic Development be received for information; and
  - B) That all submissions received be referred to the Planning Division for consideration.

## **CARRIED**

4.2 Application to Amend the Durham Regional Official Plan, submitted by Johnston Litavski Ltd. for Sunrise International Investments Inc. to permit the redevelopment of Bunker Hill Golf Course (formerly Kinsale Golf Course), in the City of Pickering, File: OPA 2021-002 (2021-P-11)

The Chair advised that this portion of the Planning & Economic Development Committee meeting constitutes the Statutory Public Information meeting under the Planning Act for a proposed amendment to the Durham Regional Official Plan. He noted that the purpose of the public meeting is to provide the public with information about the proposed amendment and to hear any submissions.

# A) <u>Presentation</u>

Heather Finlay, Senior Planner, Planning Division, provided a presentation outlining the details of Report #2021-P-11 of the Commissioner of Planning and Economic Development. She advised that an application has been submitted by Johnston Litavski Ltd., on behalf of Sunrise International Investments Inc., to redevelop the Bunker Hill Golf Course in the City of Pickering. She also advised

that the existing Bunker Hill golf course was approved by Regional Council in 2009 for a 12-hole golf course, with maintenance buildings and a club house with limited food service. She further advised that the proposed amendment seeks to redesignate the subject site from "Prime Agricultural Areas" to "Major Open Space Areas" to permit a 9-hole golf course, a clubhouse with banquet facility, a golf dome for an indoor driving range, a maintenance structure, putting green and associated golf cart routes, surface parking areas, stormwater management ponds and landscaped open space.

The subject site is municipally known as 3695 Sideline 4 in the City of Pickering and is located on the north side of Highway 7, east of Sideline 4. She provided an overview of the application and land use policy considerations. She advised that the application has been circulated to various agencies and that the Health Department has flagged that the approvals for private water systems will likely require approval by the Ministry of Environment, Conservation and Parks and the Durham Agricultural Advisory Committee has voted to not support the application. She further advised to date one phone call and two emails have been received from residents owning the property to the east of the proposed development.

H. Finlay responded to questions with respect to the comments received from neighbouring residents, and the concerns of the Durham Agricultural Advisory Committee.

The Chair asked if there were any persons in attendance who wished to make a submission or ask any questions.

# B) <u>Delegations</u>

1. Adrian Litavski, Brandon Stevens, Jun Li and Mengdi Zhen, on behalf of Sunrise International Investments Inc.

Brandon Stevens, participating electronically, appeared with respect to the application to amend the Durham Regional Official Plan submitted on behalf of Sunrise International Investments Inc. He provided a presentation on the revitalization of the Bunker Hill Golf Course, including an overview of the project and renderings. He advised that a golf course, clubhouse and golf simulator are already approved for the site. He also advised that the proposal is to revitalize and improve the existing golf course by building a larger clubhouse and golf dome. He stated that these changes will facilitate year-round recreation opportunities and provide increased and diversified employment opportunities for the community. He briefly reviewed the clubhouse rendering and site plans.

# C) <u>Correspondence</u>

1. Stefan Woloszczuk

#### 2. Barbara Woloszczuk

# D) Report

Moved by Councillor Lee, Seconded by Councillor Kerr,

- (38) A) That Report #2021-P-11 of the Commissioner of Planning and Economic Development be received for information; and
  - B) That all submissions received be referred to the Planning Division for consideration.

## **CARRIED**

4.3 Application to Amend the Durham Regional Official Plan, submitted by Kyle Petrovich on behalf of Grainboys Holdings Inc. to permit the development of a dry grain processing facility in the Township of Uxbridge, File: OPA 2021-004 (2021-P-15)

The Chair advised that this portion of the Planning & Economic Development Committee meeting constitutes the Statutory Public Information meeting under the Planning Act for a proposed amendment to the Durham Regional Official Plan. He noted that the purpose of the public meeting is to provide the public with information about the proposed amendment and to hear any submissions.

# A) <u>Presentation</u>

David Perkins, Planner, Planning Division, provided a presentation outlining the details of Report #2021-P-15 of the Commissioner of Planning and Economic Development. He advised that an application has been submitted by Kyle Petrovich, on behalf of Grainboys Holdings Inc., to permit the development of a dry grain processing facility. The subject site is located on the east side of York Durham Line (Regional Road 30), south of Regional Highway 47, in the Township of Uxbridge. He provided an overview of the application and land use policy considerations. He also advised that to date there has been no objections from circulated agencies and one public submission has been received related to the application.

The Chair asked if there were any persons in attendance who wished to make a submission or ask any questions.

# B) <u>Delegations</u>

1. Kyle Petrovich and Steve Edwards, on behalf of Grainboys Holdings Inc.

Kyle Petrovich and Steve Edwards, participating electronically, appeared with respect to the application to amend the Durham Regional Official Plan submitted on behalf of Grainboys Holdings Inc. K. Petrovich advised that

Grainboys Holdings and Port Royal Mills is a Canadian owned company focused on promotion of Ontario grain consumption and provides whole grains to the baking industry across Canada. He also advised that the proposed facility would provide an outlet for local and regional farmers to clean and mill various crops and will be a clean operation with no use of water or chemicals. He added that the proposed location is ideal as it is in a rural setting and next to a large scale grain processor.

S. Edwards advised in June 2020 the Township of Uxbridge adopted a zoning by-law amendment to permit the proposed uses and the by-law was appealed to the Local Planning Appeal Tribunal (LPAT). He referenced section 2.3 of Report #2021-P-15 and stated that the reason for the Regional Official Plan Amendment is to ensure conformity, as wording from the new Provincial Policy Statement is not currently in place as the Regional Official Plan is being updated. He added this is being done out of an abundance of caution because of the appeal of the zoning by-law.

# C) <u>Correspondence</u>

1. William Pearce

# D) Report

Moved by Councillor Highet, Seconded by Councillor Grant,

- (39) A) That Report #2021-P-15 of the Commissioner of Planning and Economic Development be received for information; and
  - B) That all submissions received be referred to the Planning Division for consideration.

#### CARRIED

The Committee recessed at 10:03 AM and reconvened at 10:18 AM.

The Committee Clerk conducted a roll call following the recess and all members of Committee were present.

# 5. Delegations

5.1 Rob Alexander and Tracey Werry, Durham Farm Fresh Marketing Association, re: Annual Update on Durham Farm Fresh Marketing Association Activities and 2021 Workplan (2021-EDT-4)

Rob Alexander, participating electronically, appeared before the Committee with respect to the Durham Farm Fresh Marketing Association 2020 Review and 2021 Workplan. He highlighted the various activities and initiatives of the Durham Farm Fresh Marketing Association in 2020 and provided an overview of their 2021 workplan. He advised that many of their members saw a boost in sales and foot

traffic in the past year. He also advised that Durham Farm Fresh remains committed to supporting its members through the pandemic and is actively recruiting new members. He concluded by thanking staff in the Economic Development and Tourism Division, members of the Durham Farm Fresh Marketing Association, and individuals for buying and supporting local this past year.

Chair Ryan thanked R. Alexander and the Durham Farm Fresh Marketing Association for their contributions.

With the consensus of the Committee, the order of the agenda was altered to consider Report #2021-EDT-4 at this time.

# 8.2 Reports

A) Local Food in Durham Region: Durham Farm Fresh Marketing Association 2021 Workplan and Ontario Local Food Week (2021-EDT-4)

Report #2021-EDT-4 from B. Bridgeman, Commissioner of Planning and Economic Development, was received.

Moved by Councillor Lee, Seconded by Regional Chair Henry,
(40) That Report #2021-EDT-4 of the Commissioner of Planning and
Economic Development be received for information.

CARRIED

# 5. Delegations

5.2 Phil Pothen, Ontario Environment Program Manager, Environmental Defence, re: Carruthers Creek Watershed Plan Update (2021-P-16)

Phil Pothen, participating electronically, appeared before the Committee with respect to the Carruthers Creek Watershed Plan Update. He advised that he is the Ontario Environment Program Manager with Environmental Defence and is a land use planning and environmental lawyer.

- P. Pothen stated that the only reasonable and ethical response to the Carruthers Creek Watershed Plan and the analysis of the future watershed conditions and scenarios is for Durham to keep the existing settlement area boundaries of the Carruthers Creek Watershed in the current Regional Official Plan.
- P. Pothen also stated that the Watershed Plan makes it clear that the aquatic ecosystem is sensitive and already near the level of land use development it can sustain long-term, and if development is permitted beyond the existing approved settlement area boundaries in the headwaters of the Carruthers Creek, there will be an intolerable increase in suspended solids, an increase in regional storm flows and associated flood risks, all four subwatersheds will have fair to poor

aquatic conditions, and the endangered Redside dace will likely be extirpated from the Carruthers Creek Watershed. He further stated that Durham Region cannot simply extend its boundaries and trust that mitigation will prevent the potentially catastrophic outcomes associated with Scenario 3.

- P. Pothen further stated that Durham Region can accommodate projected population growth and demand for new workplaces and comply with the land needs assessment methodology for the Greater Golden Horseshoe without expanding its settlement area boundaries. He stated that Durham Region can meet projected demand for housing and workplaces within existing neighbourhoods by adjusting the zoning.
- P. Pothen responded to questions of the Committee.
- 5.3 Andrew McCammon, Executive Director, Ontario Headwaters Institute, re: Carruthers Creek Watershed Plan Update (2021-P-16)

Andrew McCammon, participating electronically, appeared before the Committee with respect to the Carruthers Creek Watershed Plan Update. He advised that he is present to express support for Scenario 2 and to urge the Committee to embrace integrated watershed and land use planning.

A. McCammon provided a brief overview of the Ontario Headwaters Institute and outlined their perspective on the issue. He advised that they believe the major reason that Carruthers Creek and its contiguous watersheds have the positive characteristics they do is due to the extent of natural heritage and quality of water from their headwater areas. He added that they believe continuing to develop in headwater areas in the same fashion as to date would be detrimental.

A. McCammon stated that the Carruthers Creek Watershed Plan bears out their perspective and any further development will likely result in the loss of the Redside dace. He also stated that they find Scenarios 1 and 3 to be business as usual and will result in significant negative ecological, social and economic outcomes in the future. He further stated that they believe Scenario 2 is the best option and the only option that would allow the Region to adhere to article 2.2 a) of the Provincial Policy Statement. He expressed concern that comments in sections 2.4 and 6.5 of Report #2021-P-16 represent a resistance to change. He urged Durham to embrace sustainable land use planning and in particular to integrate watershed management with the current land needs assessment and other land use planning protocols.

A. McCammon concluded by requesting that the Committee retain the current recommendations in Report #2021-P-16 as parts A) and D) and insert the following new recommendations:

B) That the Committee endorse Scenario 2 of the Carruthers Creek Watershed Plan; and

C) That the Committee recommend that Durham Region embrace and direct staff to develop plans to implement integrated watershed and land use planning, balancing the quantitative framework of Land Needs Assessment with the qualitative framework of watershed planning.

# 5.4 <u>Helen Brenner re: Carruthers Creek Watershed Plan Update (2021-P-16)</u>

Helen Brenner, participating electronically, appeared before the Committee with respect to the Carruthers Creek Watershed Plan Update. She advised that she is speaking today as a resident of Durham to state that she is adamantly opposed to any expansion into the Carruthers Creek Watershed.

- H. Brenner stated that she is puzzled as to why the 10-year Carruthers Creek Watershed Plan includes Scenario 3 that assumes post-2031 development in the headwaters of the Carruthers Creek. She also stated after some research she became aware the Ontario government has taken the step of mandating municipalities to lock in growth for the next thirty years to 2051. She further stated that while COVID-19 has been our highest priority for the last year and a half, running parallel are twin crises accelerating climate change and wildlife loss. She added in 2010 Canada and 200 other countries entered into a Global Diversity Treaty with the United Nations to protect 17% of the planet's land and inland waters by 2020 with the goal of achieving 30% by 2030. She stated that Ontario is lagging behind and she encouraged members to learn more.
- H. Brenner also stated that as a municipality we must resist the pressures of the Ontario Government and in keeping with the Global Diversity Treaty, seek new and innovative ways to protect Durham's existing natural heritage systems, watersheds, waterways and agricultural land, and to expand and build on biodiversity of our land to help prevent ecosystem collapse.
- H. Brenner requested that the Committee support settlement area boundaries that are in keeping with Scenario 2 as set out in the Carruthers Creek Watershed Plan. She also requested that the Committee resist pressures from the Ontario Government and reject any settlement area boundary expansion plans beyond 2031.
- 5.5 Aidan Dahlin Nolan, Ajax resident, re: Carruthers Creek Watershed Plan Update (2021-P-16)

Aidan Dahlin Nolan, participating electronically, appeared before the Committee with respect to the Carruthers Creek Watershed Plan Update. He advised that he is speaking today to encourage Regional Council to protect the watershed of his local creek by ensuring the Region sticks to the current settlement area boundaries outlined in the Regional Official Plan and includes the enhanced natural heritage system outlined in Scenario 2 of the Carruthers Creek Watershed Plan.

A. Dahlin Nolan stated that the future conditions in the Watershed Plan have implications for residents when it comes to increased costs associated with flood risks and he questioned why we would consider further threatening an endangered species like the Redside dace. He also stated in the context of climate change he feels it would be irresponsible to think about pursuing Scenarios 1 and 3, when Scenario 2 offers improved environmental conditions and more protection with regards to flood risk. He further stated that those advocating for other scenarios may suggest that mitigating measures might alleviate some impacts, however the Watershed Plan does not state that sufficient mitigation is even possible to prevent the outcomes. He also questioned who will pay for the mitigation measures.

A. Dahlin Nolan concluded by advising that one of the reasons he moved to Durham was the Region's green spaces. He also stated that new residents and the businesses they bring can be accommodated within the current Official Plan boundaries and to diminish green spaces would be to diminish the long-term potential as a Region.

5.6 Mark Flowers, North East Pickering Landowners Group Inc., re: Carruthers Creek Watershed Plan Update (2021-P-16)

Mark Flowers, participating electronically, appeared before the Committee with respect to the Carruthers Creek Watershed Plan Update. He advised that he is a lawyer with Davies Howe and is counsel to the North East Pickering Landowners Group. He also advised that members of the North East Pickering Landowners Group own approximately 755 hectares, or roughly half of the whitebelt lands, in northeast Pickering that form part of the headwaters of the Carruthers Creek Watershed.

M. Flowers also advised that a written submission has been submitted by Delta Urban in response to Report #2021-P-16 and the current version of the Carruthers Creek Watershed Plan. He advised that they are pleased to see that Regional staff has confirmed that the Watershed Plan is not a land use plan and have responded to earlier comments submitted by the North East Pickering Landowners Group.

M. Flowers further advised that one item they believe warrants comments is the scenarios modelled, specifically Scenario 3. He stated that they are concerned that Scenario 3 gives a misleading impression as to the effects of urban development within northeast Pickering on the Watershed, as the scenario reflects an unmitigated condition. He also stated that contemporary urban development within northeast Pickering would require mandatory minimum measures to be employed to mitigate potential adverse environmental effects, particularly flooding.

M. Flowers also advised that the North East Pickering Landowners Group is actively participating in the Region's Municipal Comprehensive Review process and has submitted a request for settlement area boundary expansion to include the northeast Pickering lands. He referenced policy 7.3.11 p) in the Regional Official Plan and he stated that if the northeast Pickering lands are added to the urban area through the Municipal Comprehensive Review process, the North East Pickering Landowners Group is committed to working with the Region, Toronto and Region Conservation Authority, City of Pickering and Town of Ajax to achieve the objectives of the Watershed Plan.

M. Flowers responded to questions of the Committee.

#### 6. Presentations

- 6.1 Brad Anderson, Principal Planner, re: Carruthers Creek Watershed Plan Update (2021-P-16)
  - B. Anderson and T. Morris provided a PowerPoint presentation outlining the details of Report #2021-P-16 of the Commissioner of Planning and Economic Development. B. Anderson advised that Tony Morris and Laura Del Guidice of the Toronto and Region Conservation Authority, were participating electronically for the presentation. Highlights of their presentation included:
  - Why Update the Carruthers Creek Watershed Plan?
  - Carruthers Creek Watershed Plan Project Recap
  - Carruthers Creek Watershed Plan (CCWP) Overview
  - Section 3: Existing Watershed Conditions
  - Section 4: Future Watershed Conditions
  - Section 5: Management Framework
  - Public Review of Draft CCWP
  - Public Review of Draft CCWP Comment Themes and how they were addressed
  - Carruthers Creek Headwaters
  - Next Steps

# 7. Planning

# 7.1 <u>Correspondence</u>

A) Correspondence from Eleanor Nash, Pickering resident, regarding the Carruthers Creek Watershed and expressing concern that Durham Region may be expanding settlement into areas not included in Scenario 2 of the Watershed Plan and in so doing compromising the health and viability of the Carruthers Creek Watershed

(41) That correspondence from Eleanor Nash, Pickering resident, regarding the Carruthers Creek Watershed, be referred to consideration of Report #2021-P-16 of the Commissioner of Planning and Economic Development.

#### **CARRIED**

B) Correspondence from Donna Bell, Pickering resident, regarding the Carruthers Creek Watershed and expressing support of settlement area boundaries that are in keeping with Scenario 2 set out in the Watershed Plan and asking that the Committee reject any settlement area boundary expansion

Moved by Councillor Lee, Seconded by Regional Chair Henry,

(42) That correspondence from Donna Bell, Pickering resident, regarding the Carruthers Creek Watershed, be referred to consideration of Report #2021-P-16 of the Commissioner of Planning and Economic Development.

## **CARRIED**

C) Correspondence from Michael Mossman requesting to stop the sprawl and expressing the need to protect the environment and save our watersheds

Moved by Councillor Lee, Seconded by Regional Chair Henry,

(43) That correspondence from Michael Mossman, be referred to consideration of Report #2021-P-16 of the Commissioner of Planning and Economic Development.

#### **CARRIED**

D) Correspondence from Peter Voth, Ajax resident, regarding the Carruthers Creek Watershed and opposing expansion of the settlement areas in the Carruthers Creek Watershed

Moved by Councillor Lee, Seconded by Regional Chair Henry,

(44) That correspondence from Peter Voth, Ajax resident, regarding the Carruthers Creek Watershed, be referred to consideration of Report #2021-P-16 of the Commissioner of Planning and Economic Development.

#### CARRIED

E) Correspondence from Susie Healy, Ajax resident, regarding the Carruthers Creek Watershed and expressing support of the settlement area boundaries that are in keeping with Scenario 2 set out in the Watershed Plan and asking that any discussion of settlement area boundary expansion be rejected

(45) That correspondence from Susie Healy, Ajax resident, regarding the Carruthers Creek Watershed, be referred to consideration of Report #2021-P-16 of the Commissioner of Planning and Economic Development.

#### CARRIED

F) Correspondence from Ayelen Barrios, Ajax resident, regarding the Carruthers Creek Watershed and expressing support of the settlement area boundaries that are in keeping with Scenario 2 set out in the Watershed Plan and asking that the Committee reject any settlement area boundary expansion

Moved by Councillor Lee, Seconded by Regional Chair Henry,

(46) That correspondence from Ayelen Barrios, Ajax resident, regarding the Carruthers Creek Watershed, be referred to consideration of Report #2021-P-16 of the Commissioner of Planning and Economic Development.

## **CARRIED**

G) Correspondence from George Olson asking "which part of leave the wet lands alone do you not understand?"

Moved by Councillor Lee, Seconded by Regional Chair Henry,

(47) That correspondence from George Olsen be referred to consideration of Report #2021-P-16 of the Commissioner of Planning and Economic Development.

#### CARRIED

H) Correspondence from David Baxter, Ajax resident, regarding the Carruthers Creek Watershed and expressing support of the settlement area boundaries that are in keeping with Scenario 2 set out in the Watershed Plan and rejection of any settlement area boundary expansion

Moved by Councillor Lee, Seconded by Regional Chair Henry,

(48) That correspondence from David Baxter, Ajax resident, regarding the Carruthers Creek Watershed, be referred to consideration of Report #2021-P-16 of the Commissioner of Planning and Economic Development.

# **CARRIED**

Correspondence from Lynn Taylor, Durham resident, expressing disbelief that there are plans to alter the Carruthers Creek Watershed and requesting the Committee stop considering this ill fated plan

(49) That correspondence from Lynn Taylor, Durham resident, regarding the Carruthers Creek Watershed, be referred to consideration of Report #2021-P-16 of the Commissioner of Planning and Economic Development.

#### **CARRIED**

J) Correspondence from Doug Moffatt, Uxbridge resident, requesting the Committee not pass the resolution to adjust the boundaries and to preserve the river system

Moved by Councillor Lee, Seconded by Regional Chair Henry,

(50) That correspondence from Doug Moffatt, Uxbridge resident, be referred to consideration of Report #2021-P-16 of the Commissioner of Planning and Economic Development.

## **CARRIED**

K) Correspondence from Helen Brenner regarding the Carruthers Creek Watershed and expressing support of the settlement area boundaries that are in keeping with Scenario 2 set out in the Watershed Plan and asking the Committee to reject any settlement area boundary expansion

Moved by Councillor Lee, Seconded by Regional Chair Henry,

(51) That correspondence from Helen Brenner regarding the Carruthers Creek Watershed, be referred to consideration of Report #2021-P-16 of the Commissioner of Planning and Economic Development.

# **CARRIED**

Correspondence from Edward Tait, Pickering resident, regarding the Carruthers Creek Watershed and expressing concerns regarding the proposed inclusion of the Carruthers Creek headwaters and eco system into the Pickering city limits

Moved by Councillor Lee, Seconded by Regional Chair Henry,

(52) That correspondence from Edward Tait, Pickering resident, regarding the Carruthers Creek Watershed, be referred to consideration of Report #2021-P-16 of the Commissioner of Planning and Economic Development.

#### CARRIED

M) Correspondence from Van Saberton, Pickering resident, regarding the Carruthers Creek Watershed and expressing support of the settlement area boundaries that are in keeping with Scenario 2 and asking the Committee not to allow plans to build more urban areas into Carruthers Creek

(53) That correspondence from Van Saberton, Pickering resident, regarding the Carruthers Creek Watershed, be referred to consideration of Report #2021-P-16 of the Commissioner of Planning and Economic Development.

#### **CARRIED**

N) Correspondence from Tony Pinto requesting the stop of developments whose purpose is exclusively motivated by financial profits while ignoring the safety of the environment

Moved by Councillor Lee, Seconded by Regional Chair Henry,

(54) That correspondence from Tony Pinto be referred to consideration of Report #2021-P-16 of the Commissioner of Planning and Economic Development.

#### CARRIED

O) Correspondence from Carmen Huber, Pickering resident, regarding the Carruthers Creek Watershed and expressing the need to take the consequences for Carruthers Creek very seriously and stating that it is critical that we protect Carruthers Creek to protect our waterways, farmland and endangered species' habitats

Moved by Councillor Lee, Seconded by Regional Chair Henry,

(55) That correspondence from Carmen Huber, Pickering resident, regarding the Carruthers Creek Watershed, be referred to consideration of Report #2021-P-16 of the Commissioner of Planning and Economic Development.

#### CARRIED

P) Correspondence from Manjit Binning, Pickering resident, regarding the Carruthers Creek Watershed and expressing concern that there may be a plan in the works to eradicate the Carruthers Creek Watershed area and replace it with a concrete built up area

Moved by Councillor Lee, Seconded by Regional Chair Henry,

(56) That correspondence from Manjit Binning, Pickering resident, regarding the Carruthers Creek Watershed, be referred to consideration of Report #2021-P-16 of the Commissioner of Planning and Economic Development.

#### CARRIED

Q) Correspondence from Jennifer Longo, Ajax resident, regarding the Carruthers Creek Watershed and expressing support of the settlement area boundaries that are in keeping with Scenario 2 set out in the watershed plan and asking the Region to reject any expansion of the settlement boundaries

(57) That correspondence from Jennifer Longo, Ajax resident, regarding the Carruthers Creek Watershed, be referred to consideration of Report #2021-P-16 of the Commissioner of Planning and Economic Development.

#### CARRIED

R) Correspondence from Mary Ibbott-Stone, Ajax resident, regarding the Carruthers Creek Watershed Plan and expressing support for keeping the settlement area boundaries in Scenario 2

Moved by Councillor Lee, Seconded by Regional Chair Henry,

(58) That correspondence from Mary Ibbott-Stone, Ajax resident, regarding the Carruthers Creek Watershed Plan, be referred to consideration of Report #2021-P-16 of the Commissioner of Planning and Economic Development.

#### CARRIED

S) Correspondence from Carol Pryce, Ajax resident, regarding the Carruthers Creek Watershed and expressing support of the settlement area boundaries that are in keeping with Scenario 2 set out in the Watershed Plan and asking the Committee to reject any settlement area boundary expansion

Moved by Councillor Lee, Seconded by Regional Chair Henry,

(59) That correspondence from Carol Pryce, Ajax resident, regarding the Carruthers Creek Watershed, be referred to consideration of Report #2021-P-16 of the Commissioner of Planning and Economic Development.

#### **CARRIED**

T) Correspondence from Tammy Atkinson, Durham resident, regarding the Carruthers Creek Watershed and asking the Committee to advocate for Scenario 2 in the Watershed Plan and reject and settlement area boundary expansion

Moved by Councillor Lee, Seconded by Regional Chair Henry,

(60) That correspondence from Tammy Atkinson, Durham resident, regarding the Carruthers Creek Watershed, be referred to consideration of Report #2021-P-16 of the Commissioner of Planning and Economic Development.

#### CARRIED

U) Correspondence from Darlene Bahlmann-Huber, Pickering resident, regarding the Carruthers Creek Watershed and expressing support of the settlement area boundaries that are in keeping with Scenario 2 set out in the Watershed Plan and asking the Committee to reject any settlement area boundary expansion

(61) That correspondence from Darlene Bahlmann-Huber, Pickering resident, regarding the Carruthers Creek Watershed, be referred to consideration of Report #2021-P-16 of the Commissioner of Planning and Economic Development.

#### **CARRIED**

V) Correspondence from Norman Mole, Pickering resident, writing to say no to more urban sprawl and yes to protecting watershed, waterways, endangered species, habitat and farmland

Moved by Councillor Lee, Seconded by Regional Chair Henry,

(62) That correspondence from Norman Mole, Pickering resident, be referred to consideration of Report #2021-P-16 of the Commissioner of Planning and Economic Development.

#### CARRIED

W) Correspondence from Michelle Pace, Ajax/Pickering resident, regarding the Carruthers Creek Watershed Plan and expressing support of the settlement area boundaries that are in keeping with Scenario 2 set out in the Watershed Plan and asking the Committee to reject any settlement area boundary expansion

Moved by Councillor Lee, Seconded by Regional Chair Henry,

(63) That correspondence from Michelle Pace, Ajax/Pickering resident, regarding the Carruthers Creek Watershed Plan, be referred to consideration of Report #2021-P-16 of the Commissioner of Planning and Economic Development.

#### CARRIED

X) Correspondence from Bonnie Thomson, Pickering resident, regarding the Carruthers Creek Watershed Plan and asking the Committee to support the settlement area boundaries that are in keeping with Scenario 2 and to reject any boundary expansion

Moved by Councillor Lee, Seconded by Regional Chair Henry,

(64) That correspondence from Bonnie Thomson, Pickering resident, regarding the Carruthers Creek Watershed Plan, be referred to consideration of Report #2021-P-16 of the Commissioner of Planning and Economic Development.

#### **CARRIED**

Y) Correspondence from Land Over Landings, providing a summary of their March 19, 2021 submission to the TRCA Planning Team for the Carruthers Creek Watershed Plan, which expresses support for the vision and goals in the Watershed Plan and their opinion that only Scenario 2 supports achievement of the Watershed Plan's vision and goals

(65) That correspondence from Land Over Landings be referred to consideration of Report #2021-P-16 of the Commissioner of Planning and Economic Development.

#### CARRIED

Z) Correspondence from Russel White, Vice President, Fieldgate Developments, regarding the Carruthers Creek Watershed Plan and providing comments from TFP Pickering Developments Limited regarding the Natural Heritage System and referencing background section 2.4 of Report #2021-P-16

Moved by Councillor Lee, Seconded by Regional Chair Henry,

(66) That correspondence from Russel White, Vice President, Fieldgate Developments, regarding the Carruthers Creek Watershed Plan, be referred to consideration of Report #2021-P-16 of the Commissioner of Planning and Economic Development.

## **CARRIED**

# 7.2 Reports

A) <u>Carruthers Creek Watershed Plan Update (2021-P-16)</u>

Report #2021-P-16 from B. Bridgeman, Commissioner of Planning and Economic Development, was received.

B. Bridgeman responded to questions with respect to the recommendation to endorse the Carruthers Creek Watershed Plan; the possibility of future urban area expansion in northeast Pickering; if comments received are part of the Municipal Comprehensive Review process; whether future studies could include modifications to the Natural Heritage System; and how the Watershed Plan and enhanced Natural Heritage System will impact the Municipal Comprehensive Review process.

Moved by Councillor Lee, Seconded by Regional Chair Henry,

- (67) That we recommend to Council:
- A) That the Carruthers Creek Watershed Plan contained in Attachment #2 to Report #2021-P-16 of the Commissioner of Planning and Economic Development be endorsed; and
- B) That a copy of Report #2021-P-16 be forwarded to the City of Pickering, the Town of Ajax, the Ministry of Municipal Affairs and Housing, and the Toronto and Region Conservation Authority for further distribution to the Carruthers Creek Watershed Plan Update interested parties list.

#### **CARRIED**

# B) Planning Application Processing Fees and Charges (2021-P-17)

Report #2021-P-17 from B. Bridgeman, Commissioner of Planning and Economic Development, was received.

Moved by Councillor Highet, Seconded by Councillor Lee,

- (68) That we recommend to Council:
- A) That the Region's Planning Fees and Charges By-law be updated in accordance with the proposed fee schedule within Attachment 1 to Report #2021-P-17 of the Commissioner of Planning and Economic Development;
- B) That the Regional Solicitor be authorized to prepare the necessary by-law to incorporate amendments to the Planning Application Fee By-law;
- C) That the new Planning Application Fee By-law come into effect on July 1, 2021; and
- D) That a copy of Report #2021-P-17 be forwarded to the Area Municipalities, the Conservation Authorities, the Building Industry and Land Development Association (BILD), and The Durham Region Homebuilders' Association, for their information.

CARRIED

# 8. Economic Development

# 8.1 Correspondence

There were no communications to consider.

# 8.2 Reports

A) Local Food in Durham Region: Durham Farm Fresh Marketing Association 2021 Workplan and Ontario Local Food Week (2021-EDT-4)

This item was considered earlier in the meeting. Refer to page 7 of these minutes.

# 9. Advisory Committee Resolutions

There were no advisory committee resolutions to be considered.

### 10. Confidential Matters

There were no confidential matters to be considered.

#### 11. Other Business

- 11.1 Presentation by Simon Gill, Director, Economic Development and Tourism, re: Reopening Update: Update on the Provincial Reopening Framework and Activities to Support Business Reopening
  - S. Gill provided a PowerPoint presentation with an update on the Provincial Reopening Framework and activities to support business reopening. Highlights of his presentation included:
  - Ontario Reopening Framework
  - Business Community Feedback/Reception
  - Activities to Support Reopening
  - Additional Planned Activities of Region & Durham Economic Task Force (DETF)
  - Look-Ahead
  - Potential Economic Development Opportunities Through Recovery

# 12. Date of Next Meeting

The next regularly scheduled Planning & Economic Development Committee meeting will be held on Tuesday, September 7, 2021 at 9:30 AM in the Council Chambers, Regional Headquarters Building, 605 Rossland Road East, Whitby.

# 13. Adjournment

Moved by Councillor Kerr, Seconded by Councillor Highet (69) That the meeting be adjourned.  CARRIED
The meeting adjourned at 11:35 AM
Respectfully submitted,
D. Ryan, Chair
T. Fraser. Committee Clerk

If this information is required in an accessible format, please contact 1-800-372-1102 ext. 2564



# The Regional Municipality of Durham Report

To: Planning and Economic Development Committee

From: Commissioner of Planning and Economic Development

Report: #2021-P-18

Date: September 7, 2021

# Subject:

## Public Meeting Report

Application to Amend the Durham Regional Official Plan, submitted by Vissers Sod Farm to permit the severance of a dwelling rendered surplus to a farming operation as a result of the consolidation of non-abutting farm parcels in the Municipality of Clarington File: OPA 2021-007.

#### Recommendation:

That the Planning and Economic Development Committee recommends to Regional Council:

- A) That Commissioner's Report #2021-P-18 be received for information; and
- B) That all submissions received be referred to the Planning Division for consideration.

#### Report:

## 1. Purpose

- 1.1 On July 8, 2021, Clark Consulting Services Ltd. (CCS), on behalf of Antonius Vissers and Theodora Vissers (Vissers Sod Farm), submitted an application to amend the Regional Official Plan (ROP) to permit the following:
  - a. the severance of a dwelling rendered surplus as a result of the consolidation of non-abutting farm parcels in the Municipality of Clarington; and

- b. that the proposed retained farm parcel be provided frontage onto a yearround publicly maintained road by way of a future access easement from the surplus farm dwelling parcel.
- 1.2 The applicant has submitted concurrent Official Plan and Zoning By-law Amendment applications to the Municipality of Clarington to request a reduction in the lot size of the future farm parcel, to prohibit further severances, and to allow the establishment of a dwelling on the future farm parcel.
- 1.3 If Regional Council adopts the proposed amendment, the applicant intends to submit a future Consent application with the Region's Land Division Committee to sever the proposed surplus farm dwelling parcel from the existing lot.
- 1.4 A "Notice of Complete Application and Public Meeting" regarding the application was advertised in the "Clarington This Week" newspaper. Notice of this meeting was also mailed to those who own land within 120 metres (400 feet) of the subject site. The report was made available to the public prior to the meeting.

# 2. Site Description

- 2.1 The subject site is located south of Taunton Road (Regional Road 4) between Green Road and Maple Grove Road. The site is municipally known as 4382 Green Road and is legally described as Part of Lots 17 and 18, Concession 4 in the former Township of Darlington. The site is located northwest of the Bowmanville Urban Area (refer to Attachment 1).
- 2.2 The subject site totals 37.1 hectares (ha) or 91.8 acres (ac) in size with approximately 28 ha (70 ac) of workable farmland.
- 2.3 Green Road is an annually maintained public road, whereas the segment of Maple Grove Road that abuts the western limit of the subject site is a seasonally maintained public road and provides access to the farm parcel during the spring, summer and fall seasons.
- 2.4 The existing lot is irregular in shape and contains an existing two-storey dwelling and no accessory buildings. The southern portion of the subject site contains natural heritage features associated with the Harmony-Farewell Iroquois Beach Wetland Complex.
- 2.5 Existing land uses surrounding the subject site include:
  - a. North agricultural lands, wetlands, and woodlands;

- b. East Green Road, residential uses, woodlands and valleylands;
- c. South An unopened road allowance between Concessions 3 and 4, residential uses, wetlands, and woodlands; and
- d. West Maple Grove Road (a seasonally maintained public road), agricultural lands, wetlands, and woodlands.
- 2.6 The proposed amendment to the ROP would permit the severance of a 0.607 ha (1.5 acre) parcel of land containing a farm dwelling from a 36.5 ha (90.3 acre) agricultural parcel (refer to Attachment 2). The dwelling on the subject site is not utilized by a farm employee and is currently rented. The retained agricultural parcel will continue to be farmed.

# 3. Reports Submitted in Support of the Application

- 3.1 A Planning Justification Report prepared by Clark Consulting Services Ltd. (CCS) was submitted in support of the application. The report concludes that the proposed amendment meets the objectives and requirements of the Provincial Policy Statement, the Greenbelt Plan and the ROP. The report also concludes the proposed severance will comply with Minimum Distance Separation (MDS) requirements.
- 3.2 A Farm Holdings Inventory Report prepared by CCS, indicates that Vissers Sod Farm Ltd. is a private farm corporation owned by Tony Vissers. Excluding the principals, the business presently employs 32 full-time staff.
- 3.3 The farm corporation (Vissers Sod Farm Ltd., or individual family members of the business) owns 10 farm properties throughout the Municipality of Clarington that encompass approximately 397 ha (981 ac) of land, primarily comprised of sod farms. Approximately 341 ha (842 ac) of the holdings are actively farmed (refer to Attachment 3). The company acquired the subject site in September 2019. The existing configuration reflects the consolidation of the two abutting parcels, which occurred in April 2021.
- 3.4 The Farm Holdings Inventory Report also states that there are five houses within the corporation's land holdings, three of which are occupied by family tenants, and the remaining two are occupied by persons unrelated to the farm. The dwelling on the subject site is currently rented by a non-farm employee. The proposed retained parcel will continue to be farmed by the corporation.
- 3.5 The Site Screening Questionnaire completed by GHD indicated that there are no significant environmental site contamination concerns on the subject site.

#### 4. Provincial Plans and Policies

4.1 The subject site is located within the "Protected Countryside" designation of the Greenbelt Plan. A subject site also includes a "Natural Heritage System" overlay in this designation. The Provincial Policy Statement as well as the Greenbelt Plan may permit the severance of a residence surplus to a farming operation as a result of farm consultation. Severances of surplus farm dwellings are allowed provided the planning authority ensures that a residential dwelling is not permitted in the future on the proposed retained farm lot created by the severance.

# 5. Durham Regional Official Plan (ROP) Context

- 5.1 The subject site is designated "Major Open Space Areas" in the ROP. There are also Key Natural Heritage/Key Hydrologic Features identified on the south portion of the subject site. Severance applications for agricultural uses within the Major Open Space Area designation may be considered in accordance with the relevant policies of Sub-Section 9A of the ROP.
- 5.2 Policy 9A.2.10 of the ROP permits the severance of a farm dwelling rendered surplus as a result of a farmer acquiring a non-abutting farm, provided that:
  - a. The dwelling is not needed for a farm employee;
  - b. The farm parcel is a size which is viable for farming operations;
  - c. For sites within the Protected Countryside of the Greenbelt Plan, the dwelling was in existence as of December 16, 2004; and
  - d. The farm parcel is zoned to prohibit any further severances or the establishment of any residential dwelling.
- 5.3 Policy 14.8.5 of the ROP requires all proposed lots to have frontage upon, and access to, a public road which is maintained by the appropriate authority as open to traffic on a year-round basis and is of a standard construction adequate to provide for the additional traffic generated by the proposed development.

#### 6. Consultation

6.1 The ROP Amendment has been circulated to a variety of agencies, including Ministry of Municipal Affairs and Housing; the Municipality of Clarington; the Regional Health Department; Central Lake Ontario Conservation Authority; and the Durham Agricultural Advisory Committee.

#### 7. Public Consultation

- 7.1 Anyone who attends the public meeting may present an oral submission and/or provide a written submission to the Planning and Economic Development Committee on the proposed amendment. Also, any person may make written submissions at any time before Regional Council makes a decision.
- 7.2 If a person or public body does not make oral submissions at a public meeting or does not make written submissions before the proposed official plan amendment is adopted, the person or public body:
  - a. is not entitled to appeal the decision of the Region of Durham to the Ontario Land Tribunal (OLT) (formerly the Local Planning Appeal Tribunal); and
  - b. may not be added as a party to the hearing of an appeal before the OLT, as appropriate, unless in the opinion of the Tribunal, there are reasonable grounds to add the person or public body as a party.
- 7.3 Anyone who wants to be notified of Regional Council's decision on the proposed ROP Amendment must submit a written request to:

Brian Bridgeman, MCIP, RPP
Commissioner of Planning and Economic Development
Planning and Economic Development Department
Regional Municipality of Durham
Durham Regional Headquarters
605 Rossland Road East
Whitby, ON, L1N 6A3
planning@durham.ca

# 8. Future Regional Council Decision

- 8.1 The Planning and Economic Development Committee will consider the proposed ROP Amendment at a future meeting and will make a recommendation to Regional Council. Council's decision will be final unless appealed.
- 8.2 All persons who make oral submissions, or have requested notification in writing, will be given notice of the future meeting of the Planning and Economic Development Committee and Regional Council at which the subject application will be considered.

# 9. Previous Reports and Decisions

9.1 There are no previous reports on this matter.

## 10. Relationship to Strategic Plan

- 10.1 This report aligns with/addresses the following strategic goals and priorities in the Durham Region Strategic Plan:
  - a. Economic Prosperity, Goal 3.5 provide a supportive environment for agriculture and agri-food industries.

#### 11. Attachments

Attachment #1: Location Sketch

Attachment #2: Proposed Severance Sketch

Attachment #3: Agricultural Land Holdings

Respectfully submitted,

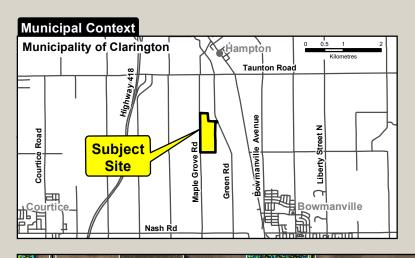
Original signed by

Brian Bridgeman, MCIP, RPP
Commissioner of Planning and
Economic Development


Recommended for Presentation to Committee

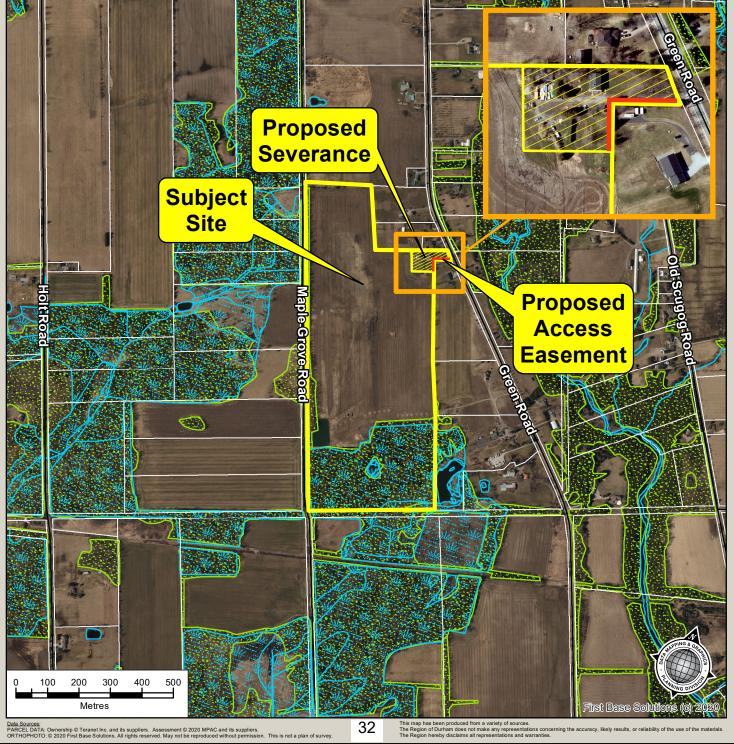
Original signed by

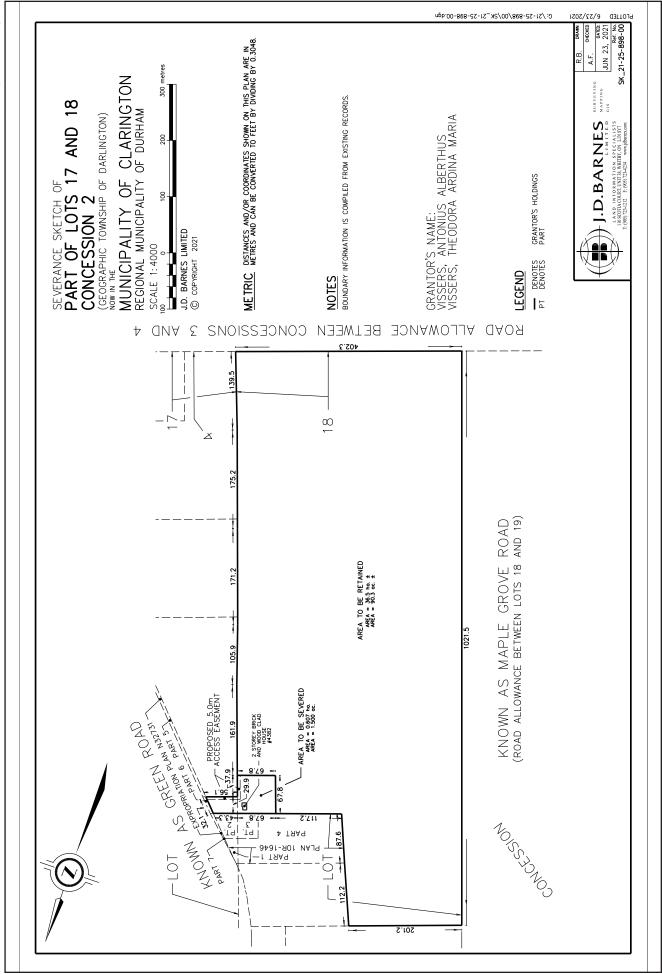
Elaine C. Baxter-Trahair Chief Administrative Officer



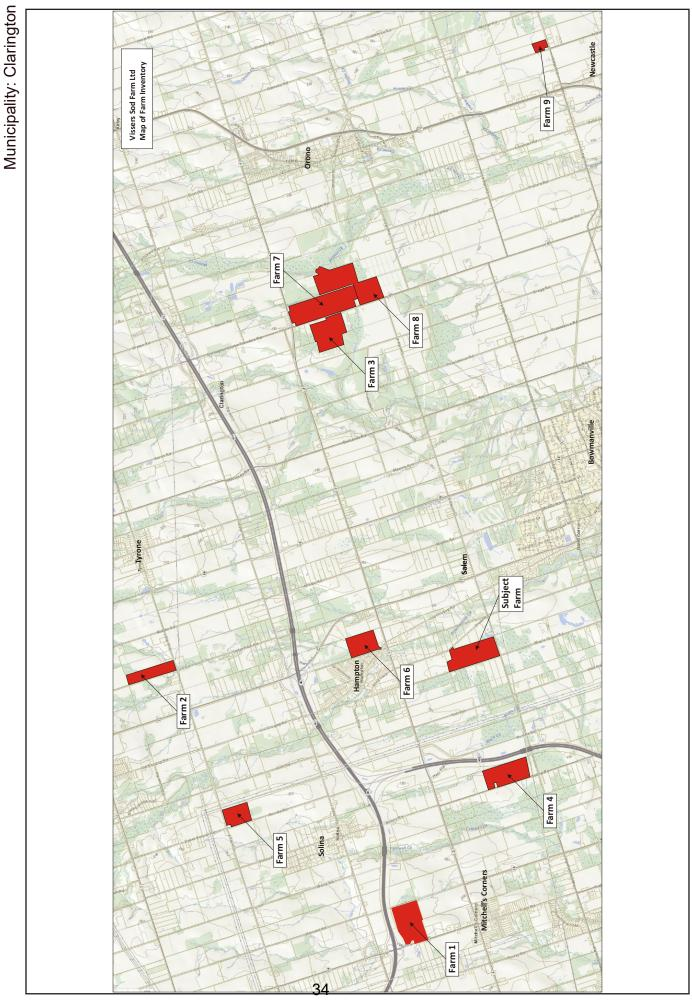
Attachment:1
Commissioner's Report: 2021-P-18
File: OPA 2021-007
Municipality: Clarington
egend
Subject Site
River or Stream







Attachment:3
Commissioner's Report: 2021-P-18
File: OPA 2021-007
Municipality: Clarington



If this information is required in an accessible format, please contact 1-800-372-1102 ext. 2564



# The Regional Municipality of Durham Report

To: Planning and Economic Development Committee

From: Commissioner of Planning and Economic Development

Report: #2021-P-19

Date: September 7, 2021

# Subject:

Public Meeting Report

Application to Amend the Durham Regional Official Plan, submitted by Wichcoron Holding Limited, to permit the establishment of a golf course in the Town of Whitby, File: OPA 2021-006.

#### Recommendation:

That the Planning and Economic Development Committee recommends:

- A) That Commissioner's Report #2021-P-19 be received for information; and
- B) That all submissions received be referred to the Planning Division for consideration.

#### Report:

#### 1. Purpose

- 1.1 On June 2, 2021, The Biglieri Group, on behalf of Wichcoron Holdings Ltd. submitted an application to amend the Regional Official Plan (ROP) to permit the development of a golf course in the Town of Whitby. The application was deemed complete on July 2<sup>nd</sup>, 2021.
- 1.2 A Notice of Complete Application" and "Notice of Public Meeting" regarding this application was advertised in the Whitby this Week newspaper. Notice of this meeting has also been mailed out to those who own land within 120 metres (400

feet) of the subject site and notice was posted on the Region's website. The report was made available to the public prior to the meeting.

# 2. Background

- 2.1 In 2016, Amendment No. 165 (ROPA 165) to the ROP was adopted by Regional Council to permit an 18-hole golf course (known as Devil's Den), with a clubhouse and maintenance building on the adjacent property to the west of the subject lands. The Town of Whitby is currently processing a site plan application for Phase One of the proposed golf course.
- 2.2 The proposed amendment represents Phase Two of the Devil's Den Golf Course development and would allow seven additional golf holes. The amendment also proposes a partial reconfiguration of the golf course approved through ROPA 165 by expanding Holes 1 and 9 within the Phase One lands partially onto the Phase Two lands, and by adding two additional holes on the Phase One lands. If approved, the proposed amendment would permit the Phase One and Phase Two areas of the golf course to function together as a 27-hole golf course, with a shared clubhouse, proshop, parking and maintenance facilities.

# 3. Previous Reports and Decisions

- 3.1 On February 21, 2012 Planning Committee received Public Meeting Report 2012-P-16 which proposed the 18-hole golf course in the Town of Whitby on the adjacent property.
- 3.2 On September 14, 2016 Regional Council considered ROPA 165 through Commissioner's Report 2016-COW-9.

#### 4. Site Description

- 4.1 The subject site is located on the south side of Winchester Road, east of Coronation Road. The parcel is municipally known as 605 Winchester Road West, Lot 30, Concession 5, in the Town of Whitby (refer to Attachment 1).
- 4.2 The subject site is generally square in shape and is 19.5 ha (48.2 acres) in size. The site is currently under active agricultural use with a wooded area and a valleyland associated with Lynde Creek on the southern portion of the parcel. There is also a single-detached dwelling and several ancillary agricultural dwellings located on-site.
- 4.3 Surrounding land uses located adjacent to the subject site include:

- a. North Winchester Road West (Highway 7), rural residential uses, agricultural lands, and Highway 407;
- b. East wooded valleylands, a tributary of Lynde Creek, agricultural lands, and Highway 407;
- c. South Lynde Creek, wooded valleylands, and the Heber Down Conservation Area; and
- d. West beach and volleyball centre, Lynde Creek, rural lands with golf course permissions as approved by ROPA 165, Coronation Road, and Highway 412.
- 4.4 The subject site is designated Major Open Space Areas in the ROP but is identified as Prime Agricultural Area in the Province's Agricultural System.

# 5. Proposed Amendment

5.1 The proposed amendment to the ROP is seeking to permit a golf course on the subject site. A copy of the proposed site plan is included in Attachment 2.

# 6. Reports submitted in Support of the Application

- 6.1 The applicant has submitted the following reports in support of the application:
  - Planning Rationale Report, prepared by The Biglieri Group (May 2021);
  - Environmental Impact Study, prepared by GHD (March 2021);
  - Phase One Environmental Site Assessment, prepared by Soil Engineers Ltd. (December 2020);
  - Hydrogeological Assessment, prepared by Soil Engineers Ltd. (January 2021);
  - Tree Inventory and Preservation Plan, prepared by Kuntz Forestry Inc. (December 2020);
  - Stormwater Management Report, prepared by C.F. Crozier & Associates (December 2020);
  - Archaeological Assessment, prepared by Archaeoworks Inc. (December 2020); and
  - Agricultural Impact Assessment, prepared by Colville Consulting Inc. (February 2021).

### 7. Provincial Plans and Policies

Provincial Policy Statement, 2020

- 7.1 Policy 1.1.4.1 of the Provincial Policy Statement (PPS) states that healthy, integrated and viable rural areas should be supported by building upon rural character, and leveraging rural amenities and assets; promoting diversification of the economic base and employment opportunities through goods and services, including value-added products and the sustainable management or use of resources; and providing opportunities for sustainable and diversified tourism, including leveraging historical, cultural, and natural assets.
- 7.2 Section 2 of the PPS speaks to Natural Heritage. As per Policy 2.1.5 of the PPS, development and site alteration are not permitted in significant woodlands, wetlands, valleylands, wildlife habitats, areas of natural and scientific interest and coastal wetlands.
- 7.3 The PPS states that prime agricultural areas shall be protected for long-term agricultural uses.
- 7.4 Policy 2.3.6.1 of the PPS enables some non-agricultural uses in prime agricultural areas. Such uses include the extraction of minerals, petroleum resources and mineral aggregate resources; or limited non-residential uses. Limited non-residential uses are permitted provided that the following are demonstrated:
  - 1. the land does not comprise a specialty crop area;
  - 2. the proposed use complies with the minimum distance separation formulae;
  - 3. there is an identified need within the planning horizon provided for in policy 1.1.2 for additional land to accommodate the proposed use; and
  - 4. alternative locations have been evaluated, and
    - there are no reasonable alternative locations which avoid prime agricultural areas; and
    - ii. there are no reasonable alternative locations in prime agricultural areas with lower priority agricultural lands.

A Place to Grow, Growth Plan for the Greater Golden Horseshoe, 2020

7.5 In accordance with Policy 4.2.6.1 an agricultural system has been identified for the Greater Golden Horseshoe by the Province, and the subject site is within a Prime Agricultural Area.

7.6 As per Policy 4.2.6.9, upper-tier municipalities may refine the provincial mapping of the agricultural system at the time it is implemented in the Official Plan, as per the Province's Implementation Guidelines.

The Greenbelt Plan, 2017

- 7.7 The subject site is designated as Protected Countryside in the Greenbelt Plan and is a part of the Greenbelt Plan Natural Heritage System.
- 7.8 As per Policy 3.1.3.2 of the Greenbelt Plan, lands shall not be redesignated in official plans for non-agricultural uses except for:
  - a. Refinements to the prime agricultural area and rural lands designations, subject to the policies of section 5.3 (municipal conformity amendments); or
  - b. Settlement area boundary expansions, subject to the policies of section 3.4.
- 7.9 Major Open Space Areas in the ROP are subject to the "rural lands" policies of the Greenbelt Plan. As per Policy 3.1.4.1, rural lands support and provide the primary locations for a range of recreational, tourism, institutional (including cemetery) and resource based commercial/industrial uses. They also contain many historic highway commercial, non-farm residential and other uses which, in more recent times, would be generally directed to settlement areas but which are recognized as existing uses by this Plan and allowed to continue and expand subject to the policies of section 4.5.

Implementation Procedures for Ontario's Agricultural System in Ontario's Greater Golden Horseshoe ("Implementation Procedures")

- 7.10 The subject site is designated Major Open Space Areas in the ROP but is identified as Prime Agricultural Area in the Province's Agricultural System. In accordance with Section 3.2 of the Implementation Procedures, within the Greenbelt Plan Area the Provincial mapping came into effect in February 2018. Land use planning decisions must conform to the provincial mapping.
- 7.11 Refinements to the Provincial Agricultural System may be permitted. As per Section 3.3.1 of the Implementation Procedures, refinements can be made in advance of, or during the municipal comprehensive review process.

# Regional Official Plan

- 7.12 As per Policy 10A.2.8 of the ROP, new and expanding major recreational uses, such as a golf course, may be permitted in Major Open Space Areas by amendment.
- 7.13 In accordance with Policy 10A.2.4 of the ROP where non-agricultural uses are contemplated within Major Open Space Areas and/or the Greenbelt Natural Heritage System, applicants shall demonstrate that:
  - a. At least 30 percent of the total developable area of the site will remain or be returned to natural self-sustaining vegetation. This does not apply to new or expanding Aggregate Resource Extraction Areas;
  - b. Connectivity along the system and between key natural heritage or hydrologic features located within 240 metres of each other is maintained or enhanced, or in the case of aggregate extraction, rehabilitated;
  - c. Buildings or structures do not occupy more than 25 percent of the total developable area, and are planned to optimize the compatibility of the development with the natural surroundings; and
  - d. With the exception of recreational uses, the use is small in scale and serves the resources and agricultural sectors.
- 7.14 Prime Agricultural Areas consist of areas where prime agricultural lands predominate. They also include areas of better agricultural significance and additional areas where there is a local concentration of farms which exhibit characteristics of ongoing agriculture.
- 7.15 As per policy 9A.2.2 within Prime Agricultural Areas, a full range of agriculture, agricultural-related and secondary uses shall be permitted. The establishment of non-agricultural uses in Prime Agricultural Areas shall be strictly limited to forest, fish and wildlife management, conservation, infrastructure, aggregate extraction and existing uses.

#### 8. Consultation

8.1 The ROP amendment has been circulated to a variety of agencies, including the Ministry of Municipal Affairs and Housing, the Town of Whitby, Central Lake Ontario Conservation Authority, the Regional Works Department, the Regional Health Department and the Durham Agricultural Advisory Committee.

8.2 At the time of writing this report, comments were received from Trans Canada Pipeline, Trans-Northern Pipelines Inc. and Enbridge Gas who advised they had no concerns.

### 9. Public Consultation

- 9.1 Anyone who attends the public meeting may present an oral submission, and/or provide a written submission to the Planning and Economic Development Committee on the proposed amendment. Also, any person may make written submissions at any time before Regional Council makes a decision.
- 9.2 If a person or public body does not make oral submissions at a public meeting, or does not make written submissions before the proposed official plan amendment is adopted, the person or public body:
  - a. Is not entitled to appeal the decision of the Region of Durham to the Ontario Land Tribunal (OLT); and
  - b. May not be added as a party to the hearing of an appeal before the OLT, as appropriate, unless in the opinion of the Tribunal, there are reasonable grounds to add the person or public body as a party.
- 9.3 Anyone who wants to be notified of Regional Council's decision on the proposed ROP Amendment must submit a written request to:

Brian Bridgeman, MCIP, RPP
Commissioner of Planning and Economic Development
Planning and Economic Development Department
Regional Municipality of Durham
Durham Regional Headquarters
605 Rossland Road East
Whitby, ON L1N 6A3
planning@durham.ca

# 10. Future Regional Council Decision

- 10.1 The Planning and Economic Development Committee will consider the proposed ROP Amendment at a future meeting and will make a recommendation to Regional Council. Council's decision will be final unless appealed.
- 10.2 All persons who make oral submissions, or have requested notification in writing, will be given notice of the future meeting of the Planning and Economic

Development Committee and Regional Council at which the subject application will be considered.

# 11. Relationship to Strategic Plan

11.1 In the processing of ROP Amendment applications, the objective is to ensure responsive, effective and fiscally sustainable service delivery.

# 12. Attachments

Attachment #1: Location Sketch

Attachment #2: Golf Course Site Plan

Respectfully submitted,

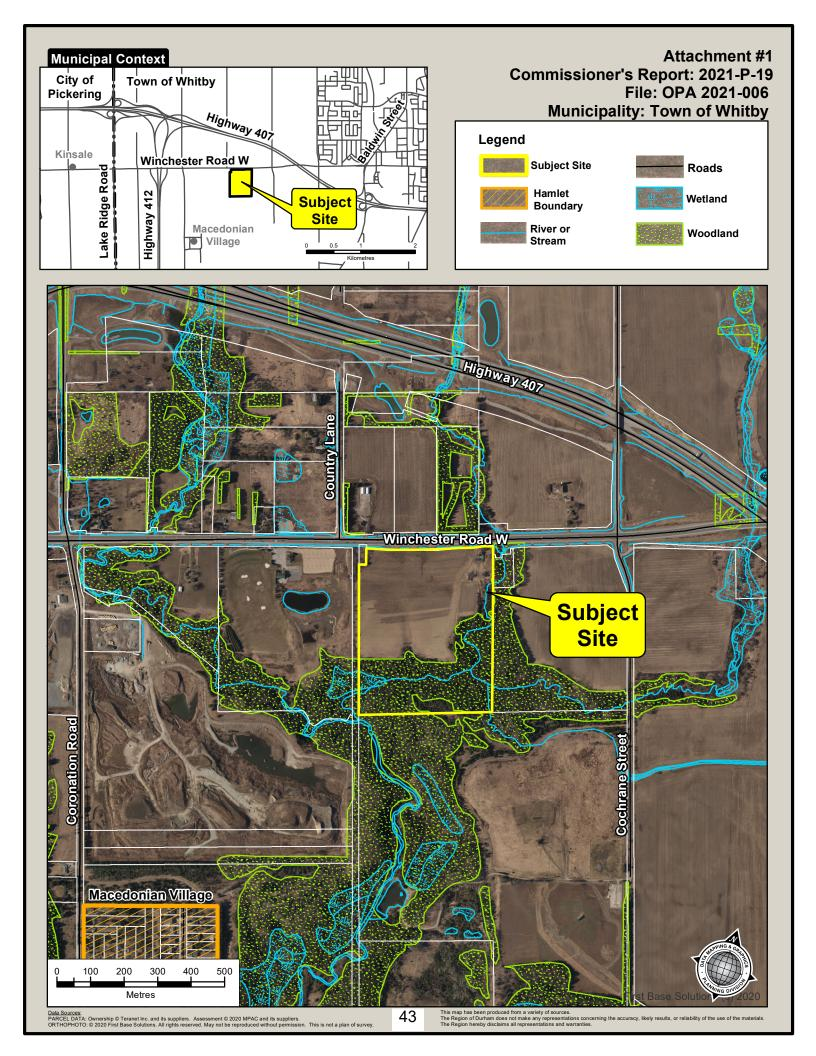
Original signed by

Brian Bridgeman, MCIP, RPP Commissioner of Planning and Economic Development

Recommended for Presentation to Committee

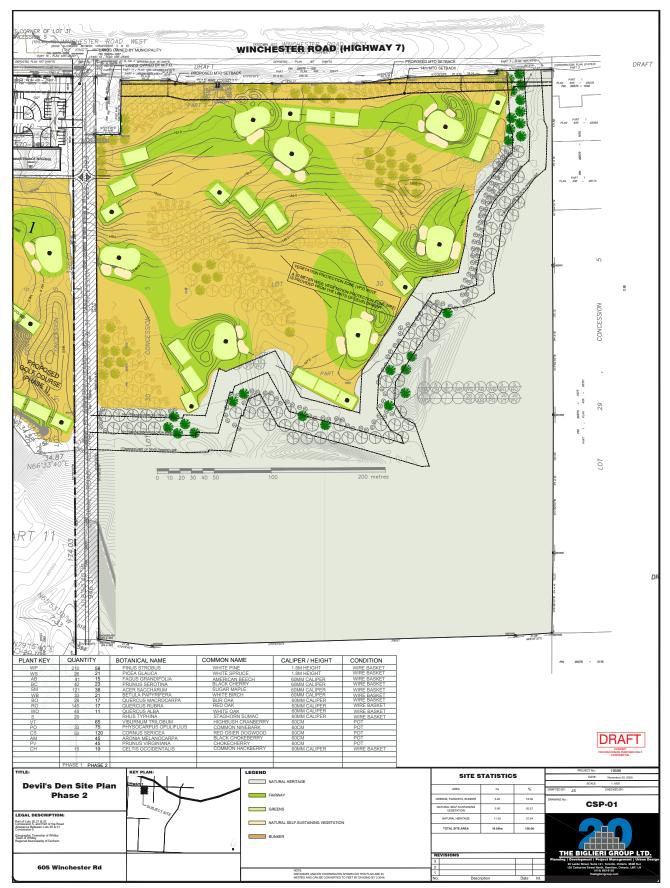
Original signed by

Elaine C. Baxter-Trahair Chief Administrative Officer



File: OPA 2021-006

Municipality: Town of Whitby



If this information is required in an accessible format, please contact 1-800-372-1102 ext. 2564



# The Regional Municipality of Durham Report

To: Planning and Economic Development Committee

From: Commissioner of Planning and Economic Development

Report: #2021-P-20

Date: September 7, 2021

# Subject:

# Public Meeting Report

Application to Amend the Durham Regional Official Plan, submitted by Bridgebrook Corp. to redesignate lands from Special Study Area #6 to Living Areas to facilitate the development of a 588-unit plan of subdivision, in the Township of Uxbridge, File OPA 2021-005.

#### Recommendation:

That the Planning and Economic Development Committee recommends:

- A) That Commissioner's Report #2021-P-20 be received for information; and
- B) That all submissions received be referred to the Planning Division for consideration.

### Report:

# 1. Purpose

- 1.1 On April 9, 2021, Malone Given Parson, on behalf of Bridgebrook Corp. submitted an application to amend the Regional Official Plan (ROP) to redesignate lands from Special Study Area #6 to Living Areas in the Township of Uxbridge. The application was deemed a complete application on May 7, 2021.
- 1.2 A "Notice of Complete Application" and "Notice of Public Meeting" regarding this application was advertised in the Uxbridge Times Journal newspaper. Notice of this meeting has also been mailed out to those who own land within 120 metres (400

feet) of the subject site and notice was posted on the Region's website. The report was made available to the public prior to the meeting.

# 2. Site Description

- 2.1 The subject site is located on the west side of Centre Road, east of the 6<sup>th</sup> Concession Road, south of Ball Road. The subject site is known municipally as 7370 Centre Road, and legally described as Lot 33, Concession 6, Township of Uxbridge (refer to Attachment 1).
- 2.2 The subject site is approximately 40 hectares (99 acres) in size and is generally rectangular in shape. The majority of the subject site is under agricultural production. There are key natural heritage features located on site, and the Uxbridge Brook traverses the eastern portion of the site.
- 2.3 The subject site is also located within Special Study Area #6. Special Study Area #6 occupies an area of 54 hectares (133.5 acres) in the northern limits of the Uxbridge Urban Area.
- 2.4 Surrounding uses located adjacent to the subject site include:
  - a. North agricultural lands, tributary of Uxbridge Brook, Ball Road;
  - b. East Centre Road, Uxbridge Brook, single-detached dwellings;
  - c. South single-detached dwellings; and
  - d. West 6<sup>th</sup> Concession Road, rural residential, agricultural lands.

# 3. Proposed Amendment

3.1 The proposed amendment to the ROP would redesignate the lands from Special Study Area #6 to Living Areas (refer to Attachment 2). This would facilitate the development of a 588-unit plan of subdivision (refer to Attachment 3).

# 4. Reports Submitted in Support of the Application

- 4.1 The applicant has submitted the following reports in support of the application:
  - Planning Opinion Report, prepared by Malone Given Parsons (April 2021);
  - Phase 1 Environmental Site Assessment, prepared by EXP Services (October 2018);
  - Environmental Impact Study, prepared by Beacon Environmental (March 2021);

- Geomorphic Assessment, prepared by Beacon Environmental (March 2021);
- Geotechnical Investigation, Soil Engineers Ltd. (February 2018);
- Preliminary Hydrogeological Investigation, prepared by Beacon Environmental (March 2021);
- Functional Servicing and Stormwater Management Report, prepared by SCS Consulting Group (March 2021);
- Transportation Impact Study, Nextrans Consulting Engineers (April 2021);
- Minimum Distance Separation Statement of Conformity, prepared by Clark Consulting (November 2020); and
- Stages 1 3 Archaeological Assessment, prepared by Irvine Heritage Inc. (September 2019).

#### 5. Provincial Plans and Policies

# **Provincial Policy Statement, 2020**

- 5.1 Policy 11.3.1 of the Provincial Policy Statement (PPS) states that settlement areas shall be the focus of growth and development. Policy 1.1.3.6 of the PPS states that new development taking place in designated growth areas should occur adjacent to the existing built-up area and should have a compact form, mix of uses and densities that allow for the efficient use of land, infrastructure and public service facilities.
- 5.2 Policy 1.6.6.2 of the PPS states that municipal sewage services and municipal water services are the preferred form of servicing for settlement areas, to support protection of the environment and minimize potential risks to human health and safety. Policy 1.6.6.3 of the PPS states that where municipal sewage services and municipal water services are not available, planned or feasible, private communal sewage services and private communal water services are the preferred form of servicing for multi-unit/lot development, to support protection of the environment and minimize potential risks to human health and safety.

# A Place to Grow, Growth Plan for the Greater Golden Horseshoe

- 5.3 The subject site is identified as a designated greenfield area under the policies of A Place to Grow, Growth Plan for the Greater Golden Horseshoe (the Growth Plan). Policy 2.2.7.1 of the Growth Plan states new development taking place in designated greenfield areas will be planned, designated, zoned and designed in a manner that:
  - a. supports the achievement of complete communities;
  - b. supports active transportation; and
  - c. encourages the integration and sustained viability of transit services.
- 5.4 Policy 3.2.6.2 of the Growth Plan states that municipal water and wastewater systems and private communal water and wastewater systems will be planned, designed, constructed, or expanded in accordance with the following:
  - a. opportunities for optimization and improved efficiency within existing systems will be prioritized and supported by strategies for energy and water conservation and water demand management;
  - b. the system will serve growth in a manner that supports achievement of the minimum intensification and density targets in this Plan;
  - c. a comprehensive water or wastewater master plan or equivalent, informed by watershed planning or equivalent has been prepared to:
    - demonstrate that the effluent discharges and water takings associated with the system will not negatively impact the *quality and quantity of* water;
    - identify the preferred option for servicing growth and development, subject to the hierarchy of services provided in policies 1.6.6.2, 1.6.6.3, 1.6.6.4 and 1.6.6.5 of the PPS, 2020, which must not exceed the assimilative capacity of the effluent receivers and sustainable water supply for servicing, ecological, and other needs; and
    - identify the full life cycle costs of the system and develop options to pay for these costs over the long-term.
  - d. in the case of *large subsurface sewage disposal systems*, the proponent has demonstrated attenuation capacity; and
  - e. plans have been considered in the context of applicable inter-provincial, national, bi-national, or state-provincial Great Lakes Basin agreements or provincial legislation or strategies.

### **Lake Simcoe Protection Plan**

5.5 Policy 4.8 DP of the Lake Simcoe Protection Plan (LSPP) states that an application for major development shall be accompanied by a stormwater management plan that, amongst other matters, includes a water budget and a phosphorus budget.

# 6. Durham Regional Official Plan Context

- 6.1 The subject site is designated Special Study Area #6 in the ROP. Policy 12.1.3 of the ROP speaks to this Uxbridge Special Study Area and states that an amendment to the Plan is required to designate the lands for development. Any such amendment would be subject to consideration of the following:
  - a. The amount and rate of development that has occurred in the area designated "Living Area"; and
  - b. The availability of servicing capacity.

### 7. Consultation

- 7.1 The ROP Amendment application as been circulated to a variety of agencies, including the Ministry of Municipal Affairs and Housing; the Township of Uxbridge; the Lake Simcoe Region Conservation Authority (LSRCA); the Regional Works Department; and the school boards.
- 7.2 At the time of writing this report, comments have been received from Canada Post, Bell Canada, Enbridge Gas, and Durham Region Transit who all advised that they have no objection to the proposed development subject to meeting certain conditions.
- 7.3 Comments from the Regional Works Department advise that the Uxbridge Water Pollution Control Plant (WPCP) currently has a rated capacity of 5,221 m³/day, and the Region is permitting a service population of up to 15,000 people. The Works Department indicated that the proposed development would result in the population of Uxbridge exceeding the service population. Additionally, Regional Works further advised that the existing rated capacity of the Region's Water Supply System can currently provide water servicing up to the population of 15,000.
- 7.4 The Regional Works Department is currently working to address an operational restriction at one of the existing wells. An increase to the rated capacity of the water supply system will be required to provide service to the Official Plan projection of 16,480 population in 2031. Moreover, the subject site is located within Zone 2 of the

water supply system and will require upgrades to the existing Zone 2 pumping station.

7.5 The LSRCA also provided comments to the Region on the application from a natural environment, hydrogeology and engineering perspective. The LSRCA has identified questions regarding the meander belt mapping, stormwater management and the water balance analysis. The LSRCA recommended that a decision on the applications be deferred until their comments can be addressed by the applicant.

#### 8. Public Consultation

- 8.1 Anyone who attends the public meeting may present an oral submission, and/or provide a written submission to the Planning and Economic Development Committee on the proposed amendment. Also, any person may make written submissions at any time before Regional Council makes a decision.
- 8.2 If a person or public body does not make oral submissions at a public meeting, or does not make written submissions before the proposed official plan amendment is adopted, the person or public body:
  - Is not entitled to appeal the decision of the Region of Durham to the Ontario Land Tribunal (OLT); and
  - b. May not be added as a party to the hearing of an appeal before the OLT, as appropriate, unless in the opinion of the Tribunal, there are reasonable grounds to add the person or public body as a party.
- 8.3 Anyone who wants to be notified of Regional Council's decision on the proposed ROP Amendment must submit a written request to:

Brian Bridgeman, MCIP, RPP
Commissioner of Planning and Economic Development
Planning and Economic Development Department
Regional Municipality of Durham
Durham Regional Headquarters
605 Rossland Road East
Whitby, ON L1N 6A3
planning@durham.ca

# 9. Future Regional Council Decision

- 9.1 The Planning and Economic Development Committee will consider the proposed ROP Amendment at a future meeting and will make a recommendation to Regional Council. Council's decision will be final unless appealed.
- 9.2 All persons who make oral submissions, or have requested notification in writing, will be given notice of the future meeting of the Planning and Economic Development Committee and Regional Council at which the subject application will be considered.

# 10. Previous Reports and Decisions

10.1 There are no previous reports on this matter.

# 11. Relationship to Strategic Plan

11.1 In the processing of ROP Amendment applications, the objective is to ensure responsive, effective and fiscally sustainable service delivery.

#### 12. Attachments

Attachment #1: Location Sketch

Attachment #2: Proposed Amendment

Attachment #3: Proposed Subdivision Plan

Respectfully submitted,

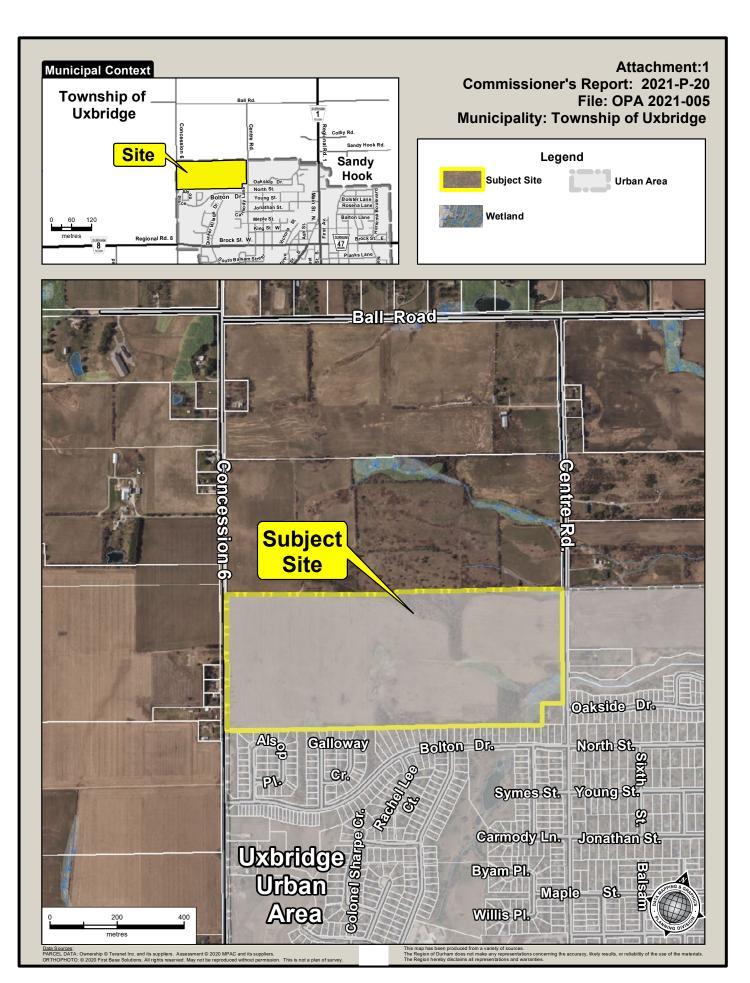
Original signed by

Brian Bridgeman, MCIP, RPP Commissioner of Planning and Economic Development

Recommended for Presentation to Committee

Original signed by

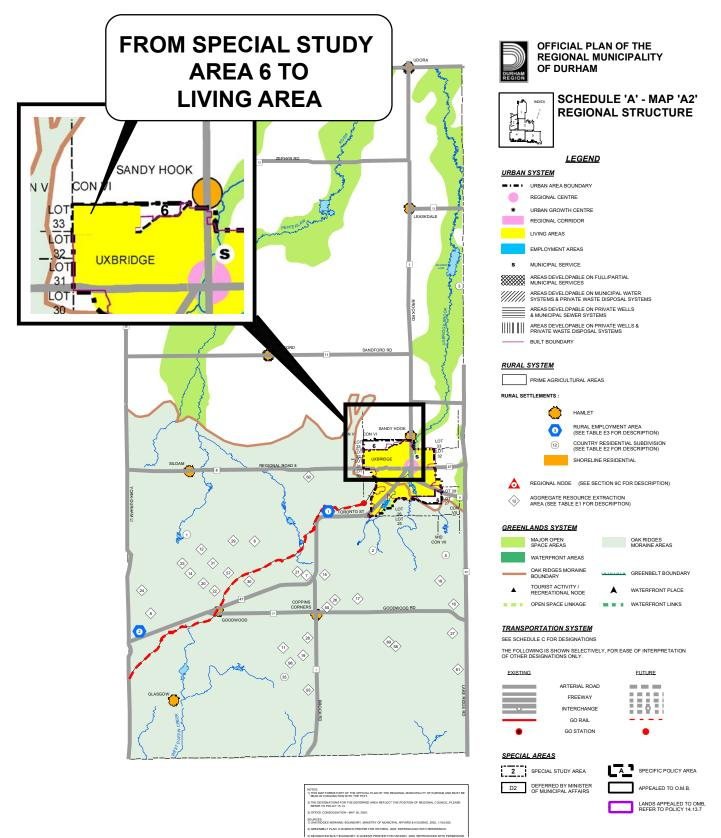
Elaine C. Baxter-Trahair Chief Administrative Officer



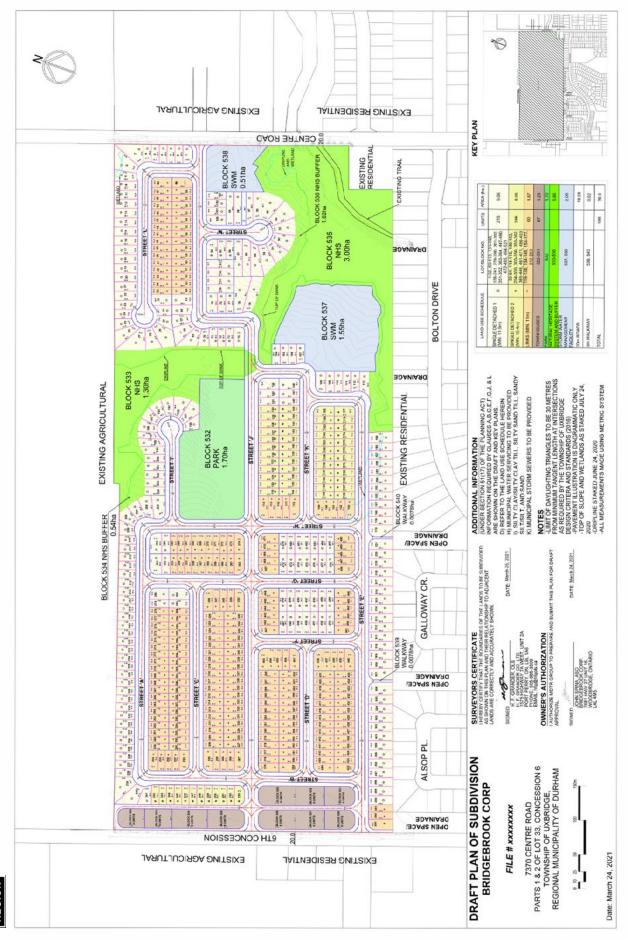


Attachment: 2 Commissioner's Report: 2021-P-20 File: OPA 2021-005

Municipality: Township of Uxbridge



Attachment:3 Commissioner's Report: 2021-P-20 File: OPA 2021-005 Municipality: Township of Uxbridge





# **Tiffany Fraser**

To:

Clerks; Brian Bridgeman

Subject:

RE: Plan amendment file no : OPA 2021-005

From: Kathy Givelas <kathy.givelas@gmail.com>

Sent: August 13, 2021 9:27 AM To: Clerks < Clerks@durham.ca>

Subject: Plan amendment file no : OPA 2021-005

Hello,

I wish to register my opposition to this proposed plan amendment on the following grounds:

1. Scale and scope - Uxbridge is a small historic town - 588 homes is too large to maintain small town community

2. Lack of infrastructure - including limited road space - there are already numerous problems with traffic congestion through main arteries ( Toronto St, Brock St )

- only one grocery store
- one small market
- 3. Limited downtown parking
- 4. Rapid development of new townhomes on Elgin Park Dr, Reach street and Brock St, Cemetary road, Mill street which will significantly impact congestion and increase strain on limited infrastructure
- 5. Water treatment and sewage capacity. Town water is already of poor quality
- 6. Noise pollution

As a 30 year resident of Uxbridge, I have watched this town expand and green space disappear. While I appreciate that development must move forward, we have accommodated many new developments in the past several years and at present. It is important to consider the impact a development of this size will have on the quality of life of existing residents and the ability for the town to absorb the influx of demand on existing services.

Sincerely,

Kathy Givelas 130 Collins St, Uxbridge, Ontario L9P 1G8 905-809-7177 From: c mc <ditchjump@gmail.com>

**Sent:** Wednesday, August 18, 2021 7:25 AM **To:** delegations <delegations@durham.ca>

Cc: Lori Riviere-Doersam < Lori.Riviere-Doersam@Durham.ca>; Clerks < Clerks@durham.ca>

Subject: Re: File number OPA 2021-005

One more question I would like to be a written submission is;

I am lucky at 7 Bolton to back onto the area designated as a Natural Heritage area. However there are other residences on Bolton that under this proposal would have new homes directly behind them. I feel I should ask for their benefit, if any consideration can be or was given to the possibility of eliminating the 43 units that are proposed directly behind them, thus retaining some green space behind them as well.

Regards, Cathy McArthur 7 Bolton Dr, Uxbridge, ON L9P 1A4, 905-852-5935

On Tue, Aug 17, 2021, 8:40 PM c mc, <ditchjump@gmail.com> wrote: Thank you very much for your prompt, thorough and informative response.

Also, thank you to Lori Riviere-Doersam for sending me the information report and answering my other questions.

I have a few more question/comments and would like this email to be included as a written submission. I plan to join the live stream.

I am pleased to see that the plan includes the Natural Heritage Blocks which are to remain as is and that the walking trail will be retained. There are many beautiful trees that I am happy will not be lost.

I see that the report indicates there are concerns with the projected population exceeding the capacity of the regions water pollution control plant and water supply. Is it safe to assume this will be sufficiently addressed before approval is granted?

I would also want the questions from the LSRCA to be sufficiently addressed by the applicant.

This is a large increase in population. Did the transortation study include study of the existing roads in town and are there any concern of excessive congestion on the streets in town?

Regards, Cathy McArthur 7 Bolton Dr, Uxbridge, ON, L9P 1A4, 905-852-5935 From: c mc <ditchjump@gmail.com> Sent: August 16, 2021 9:48 PM To: Clerks <Clerks@durham.ca>

Subject: Re: File number OPA 2021-005

One more question I hope will be answered at the Sept 7 meeting is

- will there be any parks and playgrounds in the proposed subdivision and if so, where?

Regards, Cathy McArthur 7 Bolton Dr, Uxbridge, ON L9P 1A4 905-852-5935

On Mon, Aug 16, 2021, 8:19 PM c mc, <ditchjump@gmail.com> wrote:

Hello,

I would like to electronically attend the meeting at 9:30 on Sept 9th.

I have a few questions I hope you can help me with.

I would like to receive an informational report with the details of the subject proposed amendment to the site at 7370 Centre Road in Uxbridge. The letter I received stated I should contact the Durham Region Planning Division to get the report. Is this how I make that contact and can the report be sent to my email address or do I need to call **Planning and Economic Development** at 905-668-7711 or how do I make this request?

I will include a few questions here and may send more. I am sure others will have similar questions and hope these will be answered at the meeting. I may have more or less questions if I receive the report.

- What is the proposed make up of the subdivision? That is will it be comprised of single family homes, duplexes, town homes, condos, apartments an/or other?
- Will Any buildings more than 4 storeys high? Is there a height restriction?
- Does the plan include any commercial business allowance and if so, where? Are any already in the proposal or in the works?.
- Similary, will there be any new schools/daycares in this subdivision?
- Will green space be preserved? In particular will the existing walking trail and creek and any of the trees that exist behind my property at 7 Bolton Drive be preserved or will homes or other development replace these?

Is the live stream interactive or does it just allow me to view the meeting? Do I need a password or anything to view the live stream. If more questions arise during the meeting, would I need to have submitted a request to delegation@durham.ca to pose such questions?

As stated in the letter, I will write to the Commissioner of Planning and Economic Development to request that I be notified of subsequent meetings and of the decisions made by Council with regards to this proposed amendment.

Could you clarify for me what a submission is and what it means to make the Oral or Written Submission needed to retain the right to appeal decisions or to added as a party to the hearing of an appeal?

This is a lot of questions as I am new to all of this. I hope you can help me or direct me on how to get answers.

Kind Regards, Cathy McArthur 7 Bolton Drive, Uxbridge, Ontario, L9P 1A4 905-852-5935

Re file number OPA 2021-005

To the Commissioner of Planning and Economic Development.

Hello, I am a long-time resident of Uxbridge who has recently become aware of an attempt to amend zoning by-law 81-19, which would allow a 558-unit subdivision to be built in 7370 Centre Road. I wish to make it known that I oppose this for both personal and practical reasons.

Firstly, relating to my personal reasons, the idea of more townhouses in Uxbridge is an idea I do not abide, as I find the vast majority of these kinds of construction projects to be either unpleasant to look at or incredibly invasive to other areas of the town. I don't enjoy the prospect of looking out my back window and seeing into someone else's bathroom, to put it bluntly.

On the topic of practical reasons, I feel that the added stress to the towns sewer systems that would come from these new buildings would either result in a complete renovation of the existing sewer system (meaning more construction costs), or a sewage overflow that would result in the renovation anyway. Furthermore, given Uxbridge's status as the Trail Capital of Canada, it would stand to reason that people coming to walk these trails would expect a great deal of natural beauty, something jeopardised by a new set of residential properties. I feel this would negatively impact tourism for the town, which, in turn, would also cause issue for the numerous local restaurants and businesses within the town, many of which rely on tourism to meet their yearly financial goal.

Overall, I feel that amending Zoning By-Law 81-19 for the sake of this construction project would cause long term damage to the township of Uxbridge as a whole, and that it should remain as it is for the foreseeable future.

Thank you for your time

Cade Holter/13A South Balsam Street/

905-862-0168/Cade27.ch@gmail.com/ Region of Durham File No: OPA 2021-005 & S-U-2021-01

# REGIONAL MUNCIPALITY OF DURHAM ALL MEMBERS OF REGIONAL COUNCIL

RE: REGIONAL FILE NUMBER: OPA 2021-005

September 7, 2021

The following comments, questions and suggestions are respectfully submitted for the consideration of all Members of Regional Council for the Regional Municipality of Durham at the regional council meeting scheduled for September 7th, 2021, in relation to Regional File Number: OPA-005:

#### **Mailing Of Notification**

The sketched in subject site on the small map of the notice received by mail on May 25, 2021, was insufficient, and I believe the Draft Plan Of Subdivision survey, as per the attached link and scanned in the attached file, should have also been enclosed.

https://www.uxbridge.ca/en/business-and-development/resources/Documents/Bridgebrook-7370-Centre-Rd/Uxbridge-Final-Subdivision-Draft-Plan-36x24-dated-dated-

<u>March\_2021.pdf?fbclid=IwAR14YVoPE5u4zm6U9\_RUNecs8Qc9kyb7D\_Vtg8SXu5vzurq-mfslv\_e7Lmo</u>

I realize that legislation only requires mailing notification be sent to property owners within a short distance of the subject site, however with the magnitude of this proposed housing development, I believe that all property owners on Alsop Place, Galloway Crescent and on the north side of Bolton Drive from Concession 6 to Centre Road, should have been notified. I have spoken to several residents on Galloway Crescent who did not receive a mail notification and were unaware of the proposed housing development.

### **Number of Residential Units**

When I downloaded an on-line copy of the draft plan of subdivision, I was frankly astounded at the number and congested placement of the 588 housing units consisting of Townhouses, Single Detached and Link Homes with property frontages ranging from 10.4 to 11.5 meters. There is no doubt that most residents on Alsop Place, Galloway Crescent and Bolton Drive realized that at some point in the future the subject site would be developed for housing. However through various media sources over recent years, it was often communicated that our sewage/ waste water facility is nearing capacity and any new development would be curtailed until this was addressed. It was also thought by many residents that the Mason Home Development extending west from Maple Brook Drive to Centre Road on the north side of the Maple Bridge Trail or the development situated south of Munro and Enzo Crescents would be the first housing developments approved when further sewage/waste water capacity was available. In fact the proposed Bridgebrook Corporation development of the property at 7370 Centre Road was not a consideration at this time by most as this property is currently producing agricultural crops.

The houses comprising Quaker Village is an idealistic family community, and I believe many residents believed that when the subject site was developed it would consist of upscale homes to enhance the pinnacle ridge that overlooks Uxbridge.

The developer is no doubt trying to compress the highest number possible of housing units into this subject site to generate the maximum revenue return on their investment. However I believe that any new housing development on such a highly visual part of our town, should be consistent with the housing architecture and streetscape of Quaker Village, and not the stark contrast the draft plan would appear to depict with high density housing.

#### **Draft Plan of Subdivision Survey**

The draft plan of subdivision survey appears to delineate a compressed symmetrical placement of housing units and streets that challenges the streetscape of a welcoming community. Driving southbound on Concession 6 from Ball Road, currently affords a panoramic view of Uxbridge, and the construction of Town Houses along Concession 6 will most certainly impede this magnificent view.

There appears to be two points of street access/egress onto Concession 6, and one onto Centre Road from the proposed housing development. Uxbridge Township Public Works and Operations Department together with Durham Region Works Department will have to ensure the roadway infrastructure of Concession 6 and Centre Street is sufficient to permit the safe and orderly flow of significant additional vehicular traffic. Concession 6 & Davis Drive is statistically a high collision intersection and Concession 6 and Highway 47 does not have a proper right hand turn lane, both of which in their current design will be a challenge for the orderly and safe movement of vehicle traffic.

At a time when our Uxbridge municipal council is exploring initiatives to promote the safe and orderly traffic flow within our township, there should be some roundabouts proposed in the draft plan of subdivision which are common place in new housing developments in surrounding municipalities.

### Nex Trans Consulting Engineers – Traffic Impact Study

In this traffic impact study report, excerpt states on page ii in this report:

"Walking/Cycling – Two sidewalk/cycling connections provided between Bolton Drive and proposed development to connect with the existing sidewalk on the south side of Bolton Drive and sidewalks on Quaker Village Drive"

The Draft Plan of Subdivision Survey shows "Block 539 Walkway 0.0078ha" to access "Open Space/Drainage" that is a woodlot zoned park on the west side of Galloway Crescent opposite #90, 92 & 94 Bolton Drive, and "Block 540 Walkway 0.0078ha" to access "Open Space/Drainage" which is woodlot zoned park on the east side Galloway Crescent opposite #52, 54 & 56. I assume these are the proposed "two sidewalk/cycling connections" being referred to.

These two municipal woodlots are zoned Park, and create green buffer woodlots providing a natural habitat and home to many small animals and songbirds. Any removal of trees on either of these zoned park woodlots would be of great consternation and strongly opposed.

The following are my questions /suggestions that I respectfully request regional council members to answer/consider:

#### **Questions:**

### **Underground Water Sources - Waste Water/Sewage Management**

A water pumping and reservoir station is operated by Durham Region on the east side of Concession 6, just south Bolton Drive, and north of the Uxbridge Historical Centre at #7239, and appears to be a main water supply for Uxbridge. Although one of the highest elevations of land in our municipally also known as Quaker Hill, it appears to be a main underground water source drawn from the natural underground water wells and springs in this high level land area.

- Have hydrologic tests performed to date been comprehensive enough to ensure the quantity and quality of natural underground water sources are present to support the additional proposed households in the draft plan of subdivision? and further,
- Do geologic tests confirm that natural underground aquifers will not be disturbed or compromised with excavations normally associated with housing development construction?

The Uxbridge Brook Water Pollution Control Plant operated by Durham Region situated on Concession 7 (Durham Regional Road #1), just south of #129, appears to be the only wastewater / sewage processing facility in Uxbridge. Our municipal and regional governments have long since communicated this facility is operating at near maximum capacity with minimal expansion capabilities.

• What mechanical enhancements or expansion has occurred at this water pollution control plant that would allow for an additional hookup of 588 household units without jeopardizing the efficiency and integrity of the current waste water/sewage processing facility?

#### **Number of Homes - Disproportionate**

If this proposed Plan of Subdivision proceeds unchanged, this will be the largest housing development that Uxbridge has experienced in its history. I realize that high density housing usually translates into more affordable housing.

Is it reasonable to allow such a high number of housing units to be compressed into an disproportionately small parcel of land which to me is the historical outlook over Uxbridge?

# Suggestions:

# Create An Open Natural Green Buffer Zone

As per the Draft Plan of Subdivision Survey, extend the open green space of Block 535 where it stops at Lot #189 on Street E, extending it in a westerly direction with the same width of approximately one building lot continuously up to Lot 431 on Street E at Concession 6.

This will create an open natural green buffer zone between the rear yards of the current homes on Alsop Place, Galloway Crescent and Bolton Drive where it abuts the proposed housing development, that will support and respect the mantra of Uxbridge being The Trail Capital of Canada.

#### **Relocate Townhouse Structures – Reduce Aesthetic Obliteration**

The western ridge of Concession 6 extending north from Brock Street to Ball Road, was named Quaker Hill by the first pioneers that settled in the Uxbridge area in the early 1800's. To me this area is the crowning pinnacle of our town as it affords a magnificent eastern panoramic view over Uxbridge and the vistas beyond. Please consider relocating the continuous structures of the Townhouses proposed to abut Concession 6 downgrade to Centre Road to reduce aesthetic obliteration of this elegant elevated area.

### Relocate One of the Two Sidewalk/Cycling Connections

The open lot on the north side of Bolton Drive at the intersection of Quaker Village Drive is visually, and was thought by most to be a road allowance to connect with any future housing development to the north, however it is delineated on the draft survey as "Drainage". Please consider eliminating Block 540 Walkway from the Open Space/Drainage through the zoned park woodlot on the east side of Galloway, and re-locate it to Block 535 NHS between Lots #113& 189, to create an alternate sidewalk/cycling connection onto the intersection of Bolton Drive & Quaker Village Drive, that leads directly south to two elementary schools.

# Region of Durham / Township of Uxbridge - Principal Planner Review

I have had the opportunity to serve terms on the City of Kawartha Lakes – Committee of Adjustment (Single Tier also hears Consent Applications), the Township of Uxbridge – Committee of Adjustment and Region of Durham – Land Division Committee. In my opinion Ms. Elizabeth Howson, Macaulay, Shiomi & Howson Ltd., has been exemplary in consulting as the Principal Planner to the Township of Uxbridge. I have always been impressed with Ms. Howson's thoroughness and comprehensive reports received as a member when serving for the Township of Uxbridge and the Durham Region committees.

It is my sincere hope that Ms. Lori Riviere-Doersam, Principal Planner, Region of Durham and Ms. Elizabeth Howson, consulting as the Principal Planner, Township of Uxbridge, will work collaboratively and cohesively to collectively determine -

- Does the proposed Bridgebrook Corporation Draft Plan of Subdivision, fulfill the criteria of "Good Planning" and does it complement the Quaint Idyllic Culture of Uxbridge, and further
- That regional council will truly consider their recommendations in this important matter.

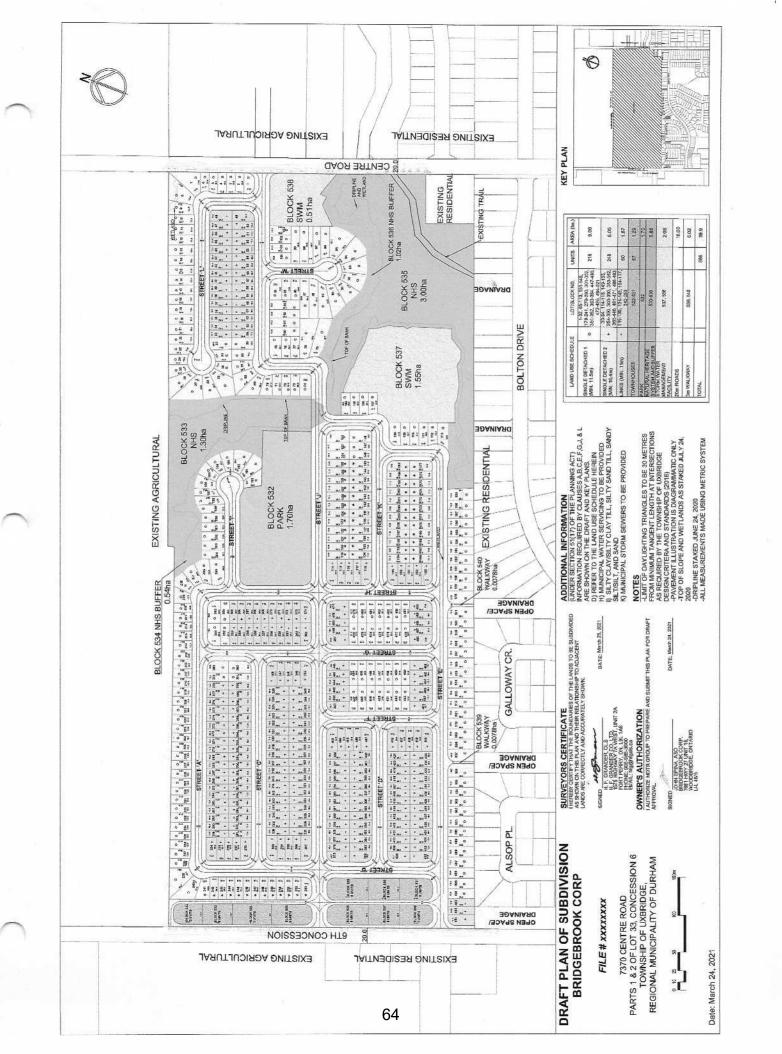
Thank You the opportunity to comment, ask questions and make suggestions,

George T. Kydd 36 Galloway Crescent Uxbridge, ON

Teorge T. Syad

gtkydd@gmail.com

905-862-3684



**From:** Andrew Creary < andrewcreary@gmail.com >

**Sent:** August 29, 2021 2:43 PM **To:** Clerks < Clerks@durham.ca>

Subject: Regional File # OPA 2021-005 Bridgebrook Corp Subdivision draft plan

Hi there. I just wanted to voice some concerns and displeasures regarding the Bridgebrook subdivision plan. I live at 8 Galloway Crescent and moved here in 2012. In 2012 I had contacted the town regarding the green space directly behind my home and inquired about any potential trails. They told me nothing will ever be going there but there was a proposed trail to be created at some point behind the houses on the east end of Galloway Crescent. We purchased this home because of the green space/privacy after learning this.

We knew at some point that a subdivision would be developed north of us and we had no issue then and now regarding this as long as things are done correctly. There is now currently a walkway proposed to go in behind our house, Block 539. This is also a very narrow section of green space and also on a steep hill. Trees would be removed and privacy would be lost with people looking into our properties. Security would now also be an issue. This would affect 19 homes with the creation of the block 539 walkway. The block 540 walkway has always been proposed and would only affect 6 homes and is a wider section of green space. There is no objection with this trail as we all have known about this for a long time. This has been laid out in the Town Of Uxbridge Active Transportation Plan dated January 2014.

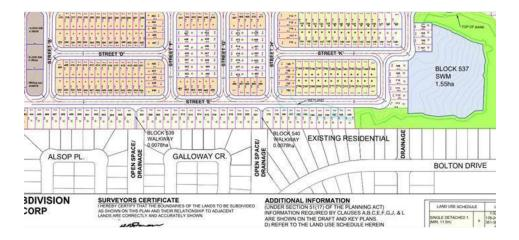
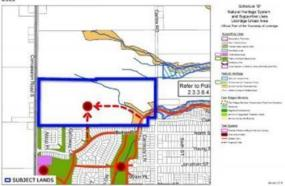


Figure 4: Township of Uxbridge Official Plan - Schedule B: Natural Heritage System and Supportive Uses



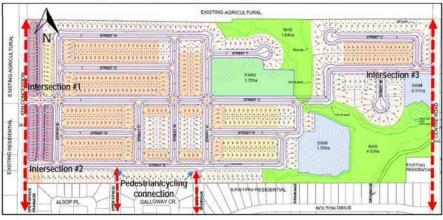
The Park and Open Space policies seek to provide for a full range of active and passive recreation facilities that serve the needs of residents and visitors. The TUOP establishes a parkland hierarchy to guide the development of a parks system in the Uxbridge Urban Area, as well as the Hamlet of Coppins Corners and adjacent lands. The hierarchy is organized according to four park typologies: local parks, community parks, natural open space areas and design features.

Applicable to the proposed development, Table 5.1 – Parkland Hierarchy provides that local parks are intended to be provided at a rate of 2 hectares (2.5 acres) per 1,000 people and shall be 1.2 hectares (3 acres) in size. Local parks are required to have continuous road frontages on two sides of the park, be adjacent to a collector road, and where possible, be adjacent to an elementary school or other open space lands. Typical facilities found in local parks include sports fields, play areas/structures and associated amenities.

The local park provided in the Draft Plan meets the size and locational requirements for local parks, as provided in Table 5.1. The proposed development provides a centrally located park, consistent with Schedule B, that is 1.70 hectares and is capable of accommodating a range of recreational and play facilities to be determined through discussions with the Township. Additionally, the local park has road frontages onto Street H and Street J and is proposed to be located adjacent to the NHS to create an integrated parks and open space network, thus meeting the locational requirements of the TUOP.

Nextrans transportation study has failed to recommend a better walkway than the ones proposed. There should be a trail installed between lots 189 and 113 and then goes through the drainage section to Bolton Dr. All residents assumed this would be a road but nothing has been proposed. It's ridiculous this space is not being used for a walkway. A trail should come through here and cross onto the east side of Quaker Village Dr. This would mean only one road crossing at this three way stop and a continuous walk with no more road crossing on the way to the two public elementary schools.

Figure 13 - Proposed Internal and External Sidewalk Connections



NT-20-058 (7370 Centre Road, Township of Uxbridge)

April 2021 / Page 18

to the area road network and intersections are required for this horizon year.

#### Active Transportation Mode Assessment

#### Walking

As indicated, currently, there are some sidewalks located on one side of the street along Centre Road, Bolton Drive and Oakside Drive. Sidewalks are located on both sides of the street along Brock Street W east of Quaker Village Drive/S Balsam Street through the downtown area. Sidewalks are generally in good conditions.

Based on Nextrans' review and assessment of the proposed draft plan of subdivision for the proposed development, the following recommendations are provided:

- Sidewalks be provided at least on one side of all internal streets. If possible, sidewalks be provided on both sides
  of the main east-west streets, if appropriate;
- Sidewalk be provided on the west side of Centre Road from the northerly limit of the proposed development to connect with the existing sidewalk on Bolton Drive and Centre Road south of Bolton Drive;
- Sidewalk be provided on the east side of Concession 6 from the northerly limit of the proposed development to connect with the existing sidewalk on the south side of Bolton Drive; and
- Two sidewalk/cycling connections provided between Bolton Drive and proposed development to connect with the
  existing sidewalk on the south side of Bolton Drive and sidewalks on Quaker Village Drive.

I realize this is only the planning stage but common sense needs to be used here. To have the block 539 walkway put in so close to the block 540 walkway and the sidewalks to be installed along 6th concession to connect Bolton Dr is a waste. This greenspace has never been proposed for a walkway and needs to be removed from this development plan.

Thanks for your time.

Andrew Creary 8 Galloway Crescent Uxbridge, On L9P 1W8 416-899-3456 From: Melinda Rowland <melinda\_rowland@hotmail.com>

Sent: August 31, 2021 3:55 PM

To: Lori Riviere-Doersam < Lori.Riviere-Doersam@Durham.ca>; Clerks < Clerks@durham.ca>

Subject: REGIONAL FILE NUMBER: OPA 2021-005

August 30, 2021

Melinda Winter 14 Galloway Cres., Uxbridge 905-809-2232 Melinda\_rowland@hotmail.com

Attn: Commissioner of Planning and Economic Development 605 Rossland Road East, Box 623 Whitby, ON L1N 6A3

REGIONAL FILE NUMBER: OPA 2021-005

# Good morning,

I am a resident of Uxbridge at 14 Galloway Cres. and I am writing to file my objection to the subject proposed zoning amendments on the following bases:

- Environmental we are adjacent to farm land on the west side of 6th Concession and Bolton and provide natural drainage to the farm acreage across the road. As a result, the water table is quite high, 6-inch holes will tap the water table on our property, which would be the same as any excavation in the adjacent property, causing harm and deviation of our water supply impacting the well systems of many residents adjacent to this land.
  - Prior reports done by the developer have even stated that the current waste water facility cannot accommodate this development.
- Density the proposed rezoning of the subject lands outlines a plan for 588 second and multiple density dwellings which will translate to at least 588 family units, 1176+ cars (x2), over 2300+ new residents utilizing sewage facilities and roads that would literally clog our roadways and our water treatment plant. This will be on top of the other developments already in progress in Uxbridge.
- Community Services overload Uxbridge is currently expanding with more than four different communities being built as we speak. With an addition of 588 more houses, is the region willing to step up and support a new elementary and high school to support the families? Is the region willing to increase the police presence to support the increase in crime that will

- come with a population increase? And is the region going to step up and support the increase demands placed on the cottage hospital?
- Proposed Pathways proposed pathways also have a direct impact on the homes in Quaker Village, particularly between Alsop and Galloway. This designated greenspace is a swale with vegetation that handles the rainwater to prevent erosion and mudslides between the two streets.
   Pathways in these areas would hinder the very reason they were created, potentially having devastating effects on all properties involved.

North Durham is not immune to the urban sprawl that is turning small Durham towns into gridlocked, high-density metropolises. Growth does help the economy but is the region going to step up to spend the many hundreds of millions it will take to help Durham North, specifically Uxbridge, with the sewage, environmental, health care, crime and education, etc., issues that comes at the expense of this growth. I trust the Region and Township to address these concerns prior to the consideration of the proposed rezoning.

Respectfully,

Melinda Winter

From: Javier Moreno <javier\_a\_moreno@hotmail.com>

Sent: Tuesday, August 31, 2021 4:27 PM

To: Clerks <Clerks@durham.ca>; delegations <delegations@durham.ca>

Subject: Fwd: Objection to Durham OPA 2031-005 & S-U-2021-01 and UXBRIDGE OPA 2021-66, ZBA

2021-03 & 2021-01

Hello my questions remain as noted in my prior mail. Will these be addressed or do I need to make a delegation to repeat these? Please advise.

Regards ... Javier iPhone 905-904-1659 Javier\_a\_moreno@hotmail.com

Begin forwarded message:

From: Javier Moreno < javier a moreno@hotmail.com>

Date: June 4, 2021 at 9:12:36 AM EDT

To: lori.riviere-doersam@durham.ca, jmerrick@uxbridge.ca, dleroux@uxbridge.ca

Subject: Objection to Durham OPA 2031-005 & S-U-2021-01 and UXBRIDGE OPA 2021-66, ZBA 2021-03

& 2021-01

Good morning

I am a resident of Uxbridge at 42 Galloway Cres (L9P1W8) and my contact info is noted below.

I am writing to file my objection to the subject proposed zoning amendments on the following bases:

- 1. Environmental we are adjacent to farm land on the west side of 6th concession and Bolton and provide natural drainage to the farm acreage across the road. As a result the water table is quite high, 6 inch holes will tap the water table on our property, which would be the same as any excavation in the adjacent property, causing harm and deviation of our water supply impacting the well systems of many residents adjacent to this land.
- 2. Density the proposed rezoning of the subject lands outlines a plan for 588 second and multiple density dwellings which will translate to at least 588 family units, 1176+ cars (x2), over 2300+ new residents utilizing sewage facilities and roads that would literally clog our roadways and our water treatment plant.

This is not a simple case of an individual selling farm property to profit from a developer's desire to build a new community to expand the tax base, as there are significant prerequisites that would need to be addressed on the environmental and density impacts to our community before this should be considered.

I trust the Region and Township to address these concerns prior to the consideration the proposed rezoning.

Respectfully,

Javier Moreno iPhone 905-904-1659 Javier\_a\_moreno@hotmail.com From: Ashley Fedrigo <ashley.fedrigo@gmail.com>

Sent: August 31, 2021 6:17 PM

To: Lori Riviere-Doersam < Lori.Riviere-Doersam @ Durham.ca >; Clerks < Clerks @ durham.ca >

Subject: REGIONAL FILE NUMBER: OPA 2021-005

Ashley Fedrigo 10 Galloway Cres., Uxbridge 647-296-5403 ashley.fedrigo@gmail.com

Attn: Commissioner of Planning and Economic Development 605 Rossland Road East, Box 623 Whitby, ON L1N 6A3

REGIONAL FILE NUMBER: OPA 2021-005

# Good afternoon,

I am a resident of Uxbridge at 10 Galloway Cres. and I am writing to file my objection to the subject proposed zoning amendments on the following bases:

- Environmental we are adjacent to farm land on the west side of 6th Concession and Bolton and provide natural drainage to the farm acreage across the road.
  - Prior reports done by the developer have even stated that the current waste water facility cannot accommodate this development.
- Density the proposed rezoning of the subject lands outlines a plan for 588 second and multiple density dwellings which will translate to at least 588 family units, 1176+ cars (x2), over 2300+ new residents utilizing sewage facilities and roads that would literally clog our roadways and our water treatment plant. This will be on top of the other developments already in progress in Uxbridge.
- Community Services overload Uxbridge is currently expanding with more than four different communities being built as we speak. With an addition of 588 more houses, is the region willing to step up and support a new elementary and high school to support the families? Is the region willing to increase the police presence to support the increase in crime that will come with a population increase? And is the region going to step up and support the increase demands placed on the cottage hospital?
- Proposed Pathways proposed pathways also have a direct impact on the homes in Quaker Village, particularly between Alsop and Galloway.

This designated greenspace is a swale with vegetation that handles the rainwater to prevent erosion and mudslides between the two streets. Pathways in these areas would hinder the very reason they were created, potentially having devastating effects on all properties involved.

North Durham is not immune to the urban sprawl that is turning small Durham towns into gridlocked, high-density metropolises. Growth does help the economy but is the region going to step up to spend the many hundreds of millions it will take to help Durham North, specifically Uxbridge, with the sewage, environmental, health care, crime and education, etc., issues that come at the expense of this growth. I trust the Region and Township to address these concerns prior to the consideration of the proposed rezoning.

Can you please send me all of the information regarding this development and keep me on the list for future updates?

Respectfully, Ashley Fedrigo From: Jack Ballinger < johnhballinger@gmail.com>

**Sent:** August 31, 2021 9:27 PM **To:** Clerks <Clerks@durham.ca>

Cc: Dave Barton <dbarton@uxbridge.ca>
Subject: Plan Amendment file OPA 2021-005

A: The subject site is rural. This site is farmland, the land grows crops every year. Our farmland is disappearing!

Where is the sewage going from 588 units?

Three years ago the town sewage allocation was at 600 units. 200 units were reserved for downtown. The other 400 were to be used for phase 1 developments and infill. As of right now houses are being built at Winding Trails development, south Cemetery Road, Montgomery Meadows, and two developments at Countryside Park on the east side of town. No more effluent can go into the Uxbridge Brook (Lake Simcoe Protection). Are we looking at the Big Pipe coming to Uxbridge? Is this development on Centre Road an MZO decision?

### B: Infrastructure (Roads)

Centre Road is already busy with traffic for Quaker Village, Mason Homes, Glen Acres, and the Ognibene homes from many years ago. The Arena is on the corner of Brock Street and Centre Road; try making a left turn from Centre Road to Brock Street! Ball Road and most of Centre Road have no shoulders. That leaves most of the traffic going onto the 6th Concession.

### C: If this development goes, the floodgates are open!

Uxbridge is surrounded by the Green Belt and the Oak Ridges Moraine, and sits in a valley. It is the Trail Capital of Canada. The signs at the entrances to Uxbridge say 'Welcome to Uxbridge -- a Green Belt Community.

People move out of cities to come to Uxbridge, they pay high taxes for a quality of life. We are farm country, agriculture is the largest business in Durham Region.

Are we looking to become a Stouffville or Newmarket?? This is not how you grow communities, this is how you ruin them.

When David Crombie heard of the new MZO, he resigned as Chair of the Ontario Green Belt Council. At a time we should be protecting the environment, we keep building - building in places that in my opinion we shouldn't be.

There are thirty six Conservation Authorities in Ontario; it appears that maybe the name Authority should be replaced by the word Consultant. As you can see I am not in favour of this development; I foresee that If this goes ahead on the west side of Centre Road, it will then go on the east side, and then north of Ball Road on both sides. So much for your Green Belt community, and so much for protecting the Green Belt, so much for supplying food, e.g.Farm to Table.

### **Jack Ballinger**

former Chair of Planning, Uxbridge Township, 2006-2010

retired Regional Councillor 2010-2018

Address: 15 Centre Road, Uxbridge, ON L9P 1A8

Email: johnhballinger@gmail.com

Phone: 905-852-8368

From: Lee <lee\_m\_cooper@hotmail.com>

**Sent:** September 1, 2021 8:03 AM **To:** Clerks < Clerks@durham.ca>

Subject: Regional File Number: OPA Public Meeting

### Good morning

I have for questions for the public meeting on Wednesday September 7 2021 regarding Regional File Number: OPA 2021-005

The Subject site 7370 Centre Road, Uxbridge is within Special study area number 6 which is mapped as Prime Agricultural Area in the rural system, Special Study Area in special areas and within the Urban area boundary in the urban system according to schedule A in the Region of Durham's official plan. The subject area is also located within the Greenbelt Belt.

As per the Durham Region official Plan. (Feel free to skip these excerpts if you have memorized them. My questions are to follow.)

The plans goals, to name a few are:

- 8B.1.2 Living Areas shall be developed in a compact form through higher densities and by intensifying and redeveloping existing areas, particularly along arterial roads
- 9.1.3 To protect and maintain agricultural land for future generations
- 9A.1.5 The intrusion of urban type land uses into Prime Agricultural Areas shall not be permitted
- 10.1.1 To establish a continuous Greenlands System of open spaces (on and off the Oak Ridges Moraine, including waterfront areas) that weave through and between the Urban and Rural Systems to ensure ecological health and renewal, and to assist in creating distinct Urban Areas.
- 10.2.2 The intrusion of urban type land uses into the Greenlands System shall not be permitted outside of Urban Areas.
- 10A.2.1 The predominant use of lands in the Major Open Space Areas shall be conservation, and a full range of agricultural, agricultural-related and secondary uses. In addition, the establishment of non-agricultural uses, including agri-business, major recreational uses, commercial kennels and landscape industry uses may be considered subject to the policies of this Plan, and the Greenbelt Plan. Area municipal official plans

may further distinguish between non-agricultural uses which are compatible with the character of the Major Open Space Areas in urban and rural areas

Section 12 Special Study Areas

- 12.1.1 Special Study Areas designated on Schedule 'A' require further study, after which appropriate designations shall be adopted by amendment to this Plan.
- 12.1.2 Until such time as appropriate amendments have been adopted for a Special Study Area, the existing zoning by-laws that apply to the Special Study Area may remain in force, or may be amended, provided that such by-laws allow only uses, such as agricultural and/or temporary uses, in accordance with the provisions of the Planning Act and this Plan, and provided that such uses, if developed, will not prejudice the conclusions and recommendations of the intended studies.
- 12.1.3 Special Study Areas 5 and 6 apply to lands located within the Uxbridge Urban Area. An amendment to this Plan to designate these lands for development shall be subject to the consideration of the following:
- a) the amount and rate of development that has occurred in the area designated "Living Area"; and
- b) the availability of servicing capacity.

### My Questions:

1. The afore cited excerpts of the Durham Region's official plan seem like a lot to be amended based on the third party documents submitted by the developer.

According to Beacon's Evironmental Impact Study section 4.2.1 Headwater Drainage Feature Assessment, Head Water Drainage Feature Number 1 is classified as followed:

Hydrology Classification- Valued
Riparian Classification- Important
Fish & Fish Habitat Classification- Contributing
Terrestrial Habitat Classification- Contributing
Management RecommendationConservation

Yet, HDF 1 is left off of Table 5. Summary of Key Functions and Attributes, but the table includes features that were assessed as

Riparian Classification- Limited Terrestrial Habitat Classification- Limited Management Recommendation-Mitigation

Why was HDF1 left off table 5?

2.

How can the natural heritage features present on the property be retained, protected and enhanced, with the exception of:

- The tributary HDF1 and associated wetland and treed areas at the southern limit of the property, which provides ephemeral drainage, is partially tiled, and drains to an existing catchbasin at the southern extent of the property. This drainage feature was assessed with a management recommendation of Conservation and is proposed for removal with replication of function? What's the point of recommending it be conserved just to propose it be removed?
- 3. According to the regions official plan.

Section 4 Housing

4.2.4 Regional Council shall require at least 25% of all new residential units produced within each area municipality, to be affordable to low and moderate income households.

What is the market price per unit that meets this criteria?

4.

From section 12.1.3 of The Regional Plan.

An amendment to this Plan to designate these lands for development shall be subject to the consideration of the following:

- a) the amount and rate of development that has occurred in the area designated "Living Area"; and
- b) the availability of servicing capacity.

Developments are already underway in Uxbridge on Brock St. East, Cemetery Rd., Reach St. and Elgin Park Dr. Given the rate of development already occurring in the designated "Living Area" does it not seem inappropriate to amend Special Study area 6 at this time?

I would like to possibly present more questions at the meeting of September 7.

Thanks Lee Cooper 49 Bolton Dr. Uxbridge If this information is required in an accessible format, please contact 1-800-372-1102 ext. 2564



### The Regional Municipality of Durham Report

To: Planning and Economic Development Committee

From: Commissioner of Planning and Economic Development

Report: #2021-P-21

Date: September 7, 2021

### Subject:

Public Meeting Report

Envision Durham: Proposed Regional Official Plan Amendment – Policies and Delineations for Protected Major Transit Station Areas, File: OPA 2021-003.

### Recommendation:

That the Planning and Economic Development Committee recommends to Regional Council:

- A) That Commissioner's Report #2021-P-21 be received for information; and
- B) That all submissions received be referred to the Planning Division for consideration.

### Report:

### 1. Purpose

- 1.1 Envision Durham is Durham's municipal comprehensive review of the Regional Official Plan, addressing a variety of strategic land use planning and development matters. Envision Durham also represents the Region's provincially mandated exercise to ensure that the ROP conforms with Provincial Plans or does not conflict with them; has regard to matters of Provincial interest; and is consistent with the Provincial Policy Statement.
- 1.2 This report provides information on a proposed amendment to the Durham Regional Official Plan (ROP) to introduce a policy framework and delineations for Protected

Major Transit Station Areas (PMTSAs) to support transit-oriented development. The proposed PMTSAs that are the subject of the proposed amendment are currently limited to locations in the vicinity of certain Commuter Stations and Transportation Hubs along the Lakeshore East GO Rail Line, and the proposed GO East Extension.

- 1.3 A "Notice of Public Open House" and "Notice of Public Meeting" regarding the application was advertised in the "Ajax-Pickering News Advertiser", the "Whitby This Week", the "Oshawa This Week" and the "Clarington This Week" newspapers on July 29, 2021.
- 1.4 A summary of the submissions received through the Major Transit Station Areas Proposed Policy Directions consultation, and staff response, are provided as Attachment #1.

### 2. Previous Reports and Decisions

- 2.1 The following previous reports relate to planning for PMTSAs in Durham:
  - a. Envision Durham Growth Management Urban System Discussion Paper, File D12-01, Report #2019-P-31;
  - b. Advancing Rapid Transit Implementation and Transit Oriented Development in Durham Region, Report #2019-COW-26; and
  - c. Major Transit Station Areas Proposed Policy Directions, Report #2020-P-27.

### 3. Proposed Amendment and PMTSA Delineations

3.1 Major Transit Station Areas are defined in the Provincial Growth Plan as "The area including and around any existing or planned higher order transit station or stop within a settlement area; or the area including and around a major bus depot in an urban core. Major transit station areas generally are defined as the area within an approximate 500 to 800 metre radius of a transit station, representing about a 10 minute walk." "Protected" Major Transit Station Areas are MTSAs that have been delineated by a municipality and subsequently approved by the Minister of Municipal Affairs and Housing, as "protected". There is no legislative requirement for municipalities to identify PMTSAs. However, if a municipality wants to implement inclusionary zoning within an MTSA area, then it must "protect" them through Ministerial approval. Once the amendment is approved by the Minister, it is not appealable.

- 3.2 Attachment #2 provides the proposed amendment to the Durham Regional Official Plan to implement the policy framework and delineations for Protected Major Transit Station Areas. For convenience, Attachment #3 is an annotated consolidation of the proposed amendment.
- 3.3 The proposed amendment is being undertaken to satisfy the requirements of the Growth Plan for the Greater Golden Horseshoe, and in accordance with subsection 16(16) of the Planning Act. The amendment is subject to Ministerial approval by the Minister of Municipal Affairs and Housing. Additional policies related to PMTSAs may be incorporated through the overall Envision Durham municipal comprehensive review through the new Regional Official Plan, in order to integrate PMTSAs into the new Regional Official Plan.
- 3.4 The proposed policies for PMTSAs would:
  - a. Establish a vision, goals and objectives for areas so designated;
  - b. Implement provincial policy as appropriate;
  - c. Delineate their geographic extent;
  - d. Identify housing types and built form that support intensification and Transit Oriented Development;
  - e. Recognize best practices for Transit-Oriented Development (TOD);
  - f. Enable a variety of transit-oriented land uses;
  - g. Prioritize active transportation;
  - h. Encourage optimization of parking;
  - i. Promote an inviting and pedestrian oriented public realm, to enhance connectivity, generate employment and guide residential growth; and
  - j. Provide clear policy guidance to local area municipalities for inclusion within their respective official plan updates.
- 3.5 The proposed amendment includes delineations for PMTSAs at the following locations (Attachment #4):
  - a. Pickering;
  - b. Ajax;
  - c. Whitby;
  - d. Thornton's Corners;
  - e. Central Oshawa;

- f. Courtice<sup>1;</sup> and
- g. Bowmanville.
- 3.6 Detailed land use designations will be prescribed by the respective area municipalities through their planning documents.
- 3.7 Previously, the existing Oshawa GO Station has been proposed as a Major Transit Station Area. Due to the industrial nature of the lands surrounding the existing Oshawa station, and the limited ability for intensification at this time, this area is not being put forward as a PMTSA through the proposed amendment.

### 4. Consultation

- 4.1 Over the course of 2019, area municipal staff were engaged in workshops to delineate the PMTSA boundaries that were presented in the Urban System: Growth Management Discussion Paper for Envision Durham.
- 4.2 In 2020/2021, area municipal staff were involved in the review of the intensification analysis undertaken by Urban Strategies that demonstrated the potential densities for each of the PMTSAs. Once released, the Housing Intensification Technical Report will be available on the Envision Durham project website.
- 4.3 In December 2020, the Region released the Proposed Policy Directions for Major Transit Station Areas with a 90-day review period. Agency and public submissions received, and a requisite response are provided in Attachment #1 to this report, as referenced earlier.
- 4.4 In June 2021, the Province was provided with the proposed amendment for PMTSAs for their review in advance of the statutory public open house and public meeting. As of the early release of this report, comments have yet to be received, but are anticipated well in advance of the finalization of the amendment.
- 4.5 The ROP Amendment has been circulated to a variety of agencies, including the Ministry of Municipal Affairs and Housing, Metrolinx, the area municipalities, conservation authorities, school boards and utility companies.

<sup>1</sup> The Municipality of Clarington has requested that the Courtice Protected Major Transit Station Area boundary include an area outside the urban area boundary east of Courtice Road. The broader Land Needs Assessment for the Growth Management Study being undertaken through Envision Durham will determine the need and location for any urban boundary expansions.

### 5. Public Consultation

- 5.1 Anyone who attends the public meeting may present an oral submission and/or provide a written submission to the Planning and Economic Development Committee on the proposed amendment. Also, any person may make written submissions at any time before Regional Council makes a decision on whether to adopt the proposed amendment.
- 5.2 If a person or public body does not make oral submissions at a public meeting or does not make written submissions before the proposed official plan amendment is adopted, the person or public body:
  - a. Is not entitled to appeal the decision of the Region of Durham to the Ontario Land Tribunal (formerly the Local Planning Appeal Tribunal, and formerly the Ontario Municipal Board); and
  - b. May not be added as a party to the hearing of an appeal before the LPAT, as appropriate, unless in the opinion of the Tribunal, there are reasonable grounds to add the person or public body as a party.
- 5.3 Following Council's consideration and adoption of the Regional Official Plan Amendment, it will be submitted to the Ministry of Municipal Affairs and Housing for approval under Section 16(16) of the Planning Act.
- 5.4 Anyone who wants to be notified of Regional Council's decision on the proposed ROP Amendment must submit a written request to:

Brian Bridgeman, MCIP, RPP
Commissioner of Planning and Economic Development
Planning and Economic Development Department
Regional Municipality of Durham
Durham Regional Headquarters
600 Rossland Road East
Whitby, ON, L1N 6A3
planning@durham.ca

### 6. Future Regional Council Decision

6.1 The Planning and Economic Development Committee will consider the proposed Regional Official Plan Amendment at a future meeting and will make a recommendation to Regional Council.

6.2 All persons who make oral submissions, or have requested notification in writing, will be given notice of the future meeting of the Planning and Economic Development Committee and Regional Council at which the proposed amendment will be considered.

### 7. Relationship to Strategic Plan

- 7.1 This report aligns with/addresses the following strategic goals and priorities in the Durham Region Strategic Plan:
  - a. Under the goal of Community Vitality, 2.1, Revitalize existing neighbourhoods and build complete communities that are walkable, well-connected, and have a mix of attainable housing; and
  - b. Under the goal of Economic Prosperity, 3.3, Enhance communication and transportation networks to better connect people and move goods more effectively.

### 8. Attachments

Attachment #1: MTSA Proposed Policy Directions Submissions

Attachment #2: Proposed Regional Official Plan Amendment (Technical

Amendment)

Attachment #3: Proposed Regional Official Plan Amendment (Annotated

Consolidation)

Attachment #4: Protected Major Transit Station Area Delineations (7 individual

maps)

Respectfully submitted,

Original signed by

Brian Bridgeman, MCIP, RPP Commissioner of Planning and Economic Development Recommended for Presentation to Committee

Original signed by

Elaine C. Baxter-Trahair Chief Administrative Officer

Attachment #1 to Report #2021-P-21

Major Transit Station Areas Proposed Policy Directions Submissions Compendium

### **Agency Comments**

Submission		
Number and	Description of Submission	Regional staff response
Name		
Toronto Region	<ul> <li>TRCA generally supports the proposed policy directions to help establish the vision.</li> </ul>	<ul> <li>Comment noted.</li> </ul>
Conservation	goals and objectives for MTSAs in Durham	
Authority	Region. Through effective implementation	
(TRCA)	they will help support more intensive, mixed-	
001-001	use development around higher-order	
	transit and promote connections to multi-	
	modal forms of active transportation. This	
	will help optimize infrastructure investments	
	while conserving greenspace and reducing	
	auto-related environmental and human	
	health impacts, each of which align with	
	TRCA's Living City vision.	
TRCA	<ul> <li>The document does not explicitly mention</li> </ul>	<ul> <li>Section 8 of the current Regional Official</li> </ul>
001-002	that natural hazards (e.g. flooding and	Plan includes a goal to protect key natural
	erosion) are unsuitable and should not be	heritage or hydrologic features and
	planned for significant intensification. The	functions located within or outside of Urban
	Region's previous approach (in June 2019)	Areas from the impacts of urbanization.
	to delineate MTSAs identified areas that	<ul> <li>The policies proposed for PMTSAs in this</li> </ul>
	were "unsuitable and unplanned for	Regional Official Plan Amendment direct
	significant intensification", such as "stable	area municipalities to identify specific land
	neighbourhoods intended to remain as low	use designations within the delineated
	density" and that, "this approach also	boundaries of MTSAs, and this would
	excluded areas not intended to be	include areas for environmental protection.
	redeveloped." As per Appendix C, TRCA	

# Major Transit Station Areas Proposed Policy Directions Submissions Compendium

## Major Transit Station Areas Proposed Policy Directions Submissions Compendium

 $^{\circ}$ 

Submission Number and Name	Description of Submission	Regional staff response
TRCA 001-004	8.3 – Land Use Policies: In addition to outlining permitted land uses, we suggest that this section be expanded to also describe areas where new growth and development is not to be directed (e.g. in natural features and hazards).	See response to TRCA 001-002.
	8.3.4 – Mobility and Active Transportation:     TRCA supports proposed policy that would establish MTSAs as areas where trail systems are to be planned and developed to facilitate direct connections and create regional opportunities. These policies align well with TRCA's Trail Strategy, which was developed in partnership with community groups and municipalities to provide for a publicly accessible regional trail network connecting our growing communities to nature, to culture, and to each other, contributing to active living and enhancing our conservation legacy. Trail alignments forming part of this regional system traverse sections of the draft MTSA boundaries within Pickering (Radom Street, Martins Drive) and Ajax (adjacent to Duffins Creek Branch). We would welcome the opportunity to work with the Region and its local municipalities to create connections with TRCA's trail systems, and recommend that the updated ROP policies facilitate	Comment noted. Through Envision Durham and the development of the new Regional Official Plan, consideration can be given to an overarching statement about collaboration with trail partners with regards to the Region's active transportation network.

က

Submission		
Number and Name	Description of Submission	Regional staff response
	collaboration among trail partners for its mobility and active transportation network.	
TRCA	Appendix A Best Practices Review:  Connections and Accessibility Sustainable	Proposed Policy 8.2.18 l) encourages the development of electropicable transportation
	Transportation: A strong emphasis has been	policies by the area municipalities for
	placed upon prominent connections to	PMTSAs.
	public transit and provision of pedestrian and cycling access around MTSAs. TRCA	
	recommends incorporating sustainable	
	design measures to help obtain the	
	Region's objective of improving multi-modal transit access and connectivity.	
TRCA	<ul> <li>Figure 1 – Context Map of MTSAs, The</li> </ul>	Comment noted. Future transit
001-006	Context Map of MTSAs shows a new	infrastructure improvements may be
	"Commuter Rail Future" within TRCA's	undertaken by Metrolinx, the Region, the
	jurisdiction of Durham Region. Please note	area municipality or private developers.
	that any transit infrastructure expansion or	Flood and erosion risk hazards will be
	improvements adjacent to erosion hazards	considered through future design
		processes.
	increased flood or erosion risk to the public	
	or private property upstream and downstream of any watercourses.	
TRCA	For any station improvements, TRCA	Comment noted. Future station
001-007	requires that the improvements be located	improvements may be undertaken by
	outside of any flood and/or erosion hazard	Metrolinx, the Region, or the area
	limits and associated buffers to reduce the	municipality. Stormwater management will
	risk to life and property. Further, given that	be considered through future design
	many stations currently do not incorporate	processes.
	stormwater management (SWM) facilities to	
	reduce runoff or pollutants from discharging	

Major Transit Station Areas Proposed Policy Directions Submissions Compendium

Submission Number and	Description of Submission	Regional staff response
	to watercourses, TRCA asks that any station improvements be accompanied with SWM plans to meet SWM Criteria targets set by TRCA staff.	
Ministry of Municipal Affairs and Housing (MMAH) 002-001	Commend the Region on its efforts to plan for and protect major transit station areas and for working closely with its lower-tier municipalities and public agencies to achieve this goal.	Comment noted.
MMAH 002-002	The Region should identify major transit station areas as "protected major transit station areas" and ensure the provisions of subsection 16(16) of the Planning Act are addressed, including appropriate policy direction to lower tier municipalities.	<ul> <li>Comment noted. References to MTSAs have been updated to PMTSAs throughout proposed amendment.</li> </ul>
002-003	While the Planning Act shelters the introduction of certain policies that establish protected major transit station areas from appeal, it may not shelter all proposed policies. Please review subsection 17(36.1.4) of the Planning Act. The Region may wish to consider a phased implementation approach where additional policies are incorporated into the ROP through its MCR.	Comment noted. Additional policies related to PMTSAs may come forward through a latter stage of Envision Durham through the new draft Regional Official Plan that ensures alignment with the overall policy framework.
MMAH 002-004	<ul> <li>Commend the Region for supporting the implementation of IZ and working with its</li> </ul>	<ul> <li>Comment noted. It is the Region's intent to identify four PMTSAs along the GO East</li> </ul>

Major Transit Station Areas Proposed Policy Directions Submissions Compendium

Submission		
Number and Name	Description of Submission	Regional staff response
	lower-tier municipalities. The identification of a major transit station area as "protected" enables municipalities to implement inclusionary zoning policies within these areas in accordance with subsection 16(5)a) of the Planning Act.	Extension through this proposed amendment.
	• It's important to note that the Region can identify any existing or planned higher order transit stop or station as a protected major transit station area. The Region is not limited to only those stations on priority transit corridors identified in A Place to Grow (i.e. the existing GO Stations). As such, the four future stations along the Bowmanville expansion line could be eligible for the consideration of inclusionary zoning, should they be identified as protected major transit station areas in the Regional Official Plan.	
MMAH 002-005	In section 8.3.7, the Region identifies an opportunity to develop an inclusionary zoning approach for MTSAs in Durham. The Region is offering to prepare the required assessment report and enabling policies for implementation by lower-tier municipalities. We are interested in learning more about this co-ordinated approach to the	The Region has engaged N. Barry Lyon Consultants to undertake the comprehensive housing assessment report to support consideration of Inclusionary Zoning. Once drafted, the Region would welcome further consultation with the province.

Major Transit Station Areas Proposed Policy Directions Submissions Compendium

Submission Number and Name	Description of Submission	Regional staff response
	implementation of inclusionary zoning in the Region.	
ММАН 002-006	• It is our understanding the Region is proposing to request an alternate density target for the Oshawa GO/VIA Station, citing significant development constraints. As part of this future request, the Region should demonstrate how the Oshawa GO/VIA Station meets the provisions set out in policy 2.2.4.4 of APTG. This information should be provided to the province as part of any future official plan amendment consultation process.	Further to the work undertaken for the Proposed Policy Directions Report, the proposed amendment does not include the existing Oshawa GO Station as a PMTSA.
002-007	Recognize that several proposed station area boundaries overlap with designated employment areas and provincially significant employment zones. The province is interested in learning more about the current status of employment area conversion requests in the Region, how they are being considered in the context of major transit station area delineations, and the timing of future implementation.	The proposed amendment delineates the boundaries of the Protected Major Transit Station Areas. Employment conversions that would occur as a result of these delineations are being considered through the Region's land needs assessment process that will be considered by Committee/Council in the fall of 2021. In keeping with the amendment, detailed land use designations and policies for PMTSAs will be subsequently developed by the area municipalities through their respective planning documents.
MMAH 002-008	<ul> <li>It is noted that the proposed Courtice major transit station area boundary extends</li> </ul>	<ul> <li>The Courtice Protected Major Transit Station Area delineation presented in the</li> </ul>

Major Transit Station Areas Proposed Policy Directions Submissions Compendium

/

Submission Number and Name	Description of Submission	Regional staff response
	beyond the settlement area boundary. Including this land as part of the delineated station area boundary would be contrary to the policies of APTG, which provides that major transit station areas are within a settlement area.	MTSA Proposed Policy Directions Report reflected a desire by Clarington Council to extend the settlement area boundary. This proposed amendment does not identify the area that would extend beyond the existing settlement area boundary. If the Region's land needs assessment identifies a need for a settlement area boundary expansion, this request will be considered at this time.
ММАН 002-009	In accordance with the Planning Act and APTG, only the Region can delineate the boundaries of major transit station areas. No further refinement of the boundary by lower tier municipalities should be considered. The Region can propose further refinements to the boundaries of its major transit station areas at the time of its MCR, if required.	Comment noted. Although this approach was seen as desirable by municipalities and in other public submissions, the proposed policy direction that contemplated flexibility for refining major transit station area boundaries by local area municipalities is not part of the proposed amendment based on this comment.
MMAH 002-010	The Region should consider including Metrolinx-owned properties that are within proximity to the proposed station area boundaries, where it is appropriate to do so.	<ul> <li>Comment noted. To the extent possible, in keeping with the Region's delineation methodology, properties owned by Metrolinx have been included in the proposed delineations.</li> </ul>
MMAH 002-011	<ul> <li>The Region should ensure it promotes and prioritizes regional transit connections within station areas and plans its future road network accordingly.</li> </ul>	Comment noted.

∞

Submission Number and Name	Description of Submission	Regional staff response
MMAH 002-012	The Region should include policies that recognize matters of accessibility for persons with disabilities within protected major transit station areas.	Policy 8A.2.12 in the proposed amendment includes reference to matters of accessibility.
MMAH 002-013	It is important to emphasize that Metrolinx does not own the rail corridor between Oshawa and Bowmanville. As such, rail service beyond Oshawa on the Lakeshore East corridor depends on the successful outcome of negotiations with freight rail partners. Metrolinx is currently engaged in negotiations with CP to determine the best course forward.	Comment noted. It is staff's understanding that the progress of negotiations between Metrolinx and CP has been positive. The Region appreciates the work being done to advance the commitment to the GO East Extension to date.
ММАН 002-014	The Region and lower-tier municipalities should refer to MTO's Transit-Supportive Guidelines when developing policies that support public transit by providing guidance on built form, complete streets, transit access and integration, and parking standards. These guidelines may also be helpful with respect to micro-transit and first/last mile considerations.	Comment noted.

Submission Number and Name	Description of Submission	Regional staff response
Canada Mortgage and Housing Corporation (CMHC), Asset Manager, Bryton, Fox Street, Oshawa 003-01	Future municipal by-laws should not regulate rail setbacks as these matters will be addressed through future development applications and approved by the appropriate Authority (CN/ CP Rail).	To ensure consistency in planning of development near railways, municipalities have prescribed minimum setback requirements to minimize noise, vibrations and safety issues for sensitive land uses. These standards offer guidance to regulators looking to minimize land use incompatibility caused by development near railway properties.
CMHC/ Bryton Fox Street, Oshawa 003-02	• Secondary Plan or Block Plans should not be required for MTSAs. The Secondary or Block Planning process can be cumbersome with the unwanted result of increased timelines and costs that impact development feasibility. With the Region and City's overarching objective to create a transit-oriented community in a City where higher-density forms of housing are underrepresented, Bryton will be in a position to achieve this following the completion of the Region's Official Plan. To support the efficient growth of this MTSA, we request the Region remove the requirement for a Secondary Plan/ Block Plan process	<ul> <li>Protected Major Transit Station Areas offer unique opportunities for mixed use communities in Durham.</li> <li>Secondary Plans would provide detailed policies and designations to ensure that the principles of transit-oriented development and pedestrian oriented design are provided while being responsive to the local context. Secondary Plans also provide an opportunity to establish a positive fit and compatibility between existing communities and PMTSAs.</li> </ul>
CMHC/ Bryton	<ul> <li>The Region should commit to undertaking the Stellar Drive Environmental Assessment and construction processes.</li> </ul>	The most recent proposed configuration for the connection from the CN rail corridor south of Highway 401 northerly to the CP

Major Transit Station Areas Proposed Policy Directions Submissions Compendium

a o i o o i cardino		
Number and Name	Description of Submission	Regional staff response
Fox Street, Oshawa	Preliminary concept plans for the subject site include the provision of a right-of-way	Rail corridor provides completely separate rail lines for GO trains and CP freight trains.
003-03	from Stellar Drive connecting to the Fox	The proposed configuration includes
	Street/ Laval Street intersection. We will	construction of a new bridge parallel to and
	work with the Region to ensure that	immediately east of the existing CP Rail
	appropriate lands are reserved for the future	bridge, as well as a grade-separated
	road extension.	crossing of the GO and CP lines north of the
		bridges. This additional rail infrastructure
		creates an additional barrier to
		implementation of the planned Stellar Drive-
		Laval Drive connection, which will further
		increase the costs and complexity of
		construction.
		<ul> <li>Metrolinx has agreed to protect a 30 m wide</li> </ul>
		corridor for the future road connection
		across the rail corridor, so there would be
		no structures in the way of future
		construction of a Stellar-Laval underpass
		under the rail lines. The location of this
		corridor will be confirmed through the on-
		going design work for the rail lines, and may
		require adjustment to the alignment of the
		corridor for the Laval Drive extension that
		was identified through previous Site Plan
		review work on the CMHC lands in 2016.
		<ul> <li>The Stellar Drive-Laval Drive connection</li> </ul>
		was added to the Regional Official Plan in
		2018, but it is not yet included in the
		Region's current DC or Capital Program.
		The Region does not have current plans to

Major Transit Station Areas Proposed Policy Directions Submissions Compendium 11

Submission		
Number and Name	Description of Submission	Regional staff response
		initiate an Environmental Assessment (EA)
		study for this road, as there is currently
		insufficient information available to support
		proceeding with an EA. However, Metrolinx
		will be including a limited study of the
		Stellar-Laval connection as part of their
		overall transportation study for the TPAP
		addendum. The Region expects that
		additional study of this connection will be
		necessary as part of the planning and
		development of the Thornton's Corners
		PMTSA. As these studies progress, more
		information will become available on the
		Metrolinx rail corridor, transit-oriented
		communities and related development,
		which will allow the Region (in cooperation
		with the City of Oshawa and Metrolinx) to
		determine if and when additional study is
		necessary and appropriate.

Major Transit Station Areas Proposed Policy Directions Submissions Compendium

**Municipal Comments** 

Submission Number and Name	Description of Submission	Regional staff response
City of Oshawa 001-01	• Staff support M.T.S.A.s having specific transportation-related policies to guide and support their development as transit oriented development places. However, where an M.T.S.A. is located in a predominately industrial area and a Provincially Significant Employment Zone (e.g. the existing Oshawa GO Station), staff recommend that site specific policies be developed to allow a flexible approach to the development of M.T.S.A.s that still maintains the intent of the existing land use designations. This is in recognition of potential challenges associated with applications that may be submitted seeking to convert employment lands for non-employment uses.	Upon review of comments received through the Proposed Policy Directions for MTSAS, the proposed amendment does not identify the existing Oshawa GO Station as a Protected Major Transit Station Area. More employment intensive uses would still be permissible without the need to identify this area as a PMTSA.
City of Oshawa 001-02	Staff support balancing population and employment growth and achieving healthy and complete communities within M.T.S.A.s. Having policies in place that pertain to the land use, urban design and built form, the public realm, and mobility is important in developing healthy and complete transitoriented communities.	Comment noted.
City of Oshawa 001-03	<ul> <li>Staff note that these policies should be contingent upon Metrolinx's completion of its Environmental Assessment for the Oshawa- to-Bowmanville GO Rail Extension and the</li> </ul>	<ul> <li>The Protected Major Transit Station Area Regional Official Plan Amendment is subject to approval by the Province. The Amendment provides broad policy direction</li> </ul>

# Major Transit Station Areas Proposed Policy Directions Submissions Compendium

Submission Number and Name	Description of Submission	Regional staff response
	proposed new stations being built. Policies need to be in place to address what happens if the stations are not constructed (similar to Policy 2.1.8.6 in the Oshawa Official Plan).	for transit-oriented development within PMTSAs and could enable opportunities for third party funding for station infrastructure if required.
City of Oshawa 001-04	• Staff note that while a reduction in parking requirements may address certain site development issues and assist in achieving urban design objectives, it may also increase demand on the City's parking enforcement resources (i.e. increase in parking complaints). The reduced minimum parking standards should be encouraged but not mandatory. Staff also note that historically it has been up to municipalities to implement parking requirements based on their respective needs through municipal zoning. The Region has not commented in the past on parking matters. Parking issues can be localized in nature and it may be difficult for the Region to develop policy language equally across the municipalities. It should also be noted that the Parking Study currently being advanced for the City remains unfinished.	Protected Major Transit Station Areas offer tremendous opportunities for intensification and place-making. Within these strategic growth areas, Regional staff support reduced parking requirements for new development, in to support existing and planned higher order transit service. Reduced parking standards in proximity of rapid transit stations supports heightened transit use and active transportation, reduces GHG emissions and helps to reduce development costs to support housing affordability.
City of Oshawa 001-05	Staff do not support the requirement for the completion of secondary plans for M.T.S.A.s given the relatively small size of the M.T.S.A.s. However, it should be noted that Oshawa City Council approved a Mobility	Protected Major Transit Station Areas offer unique opportunities to develop mixed use communities in Durham served by higher order transit.

Major Transit Station Areas Proposed Policy Directions Submissions Compendium

Submission		
Number and Name	Description of Submission	Regional staff response
	Hub Transportation and Land Use Planning Study (Project Number 40-0057) for the future Central Oshawa GO Station in the 2021 budget, which staff will advance contingent upon Metrolinx's completion of its Environmental Assessment of the Oshawato-Bowmanville GO Rail Extension along the Canadian Pacific Rail mainline.	<ul> <li>Secondary Plans would provide detailed policies and designations to ensure that the principles of transit-oriented development and pedestrian oriented design are provided while being responsive to the local context. Secondary Plans also provide an opportunity to establish a positive fit and compatibility between existing communities and PMTSAs.</li> <li>While it is recognized that the City plans to undertake future work for the Central Oshawa (Ritson) Station, future opportunities for the Thornton's Corners GO Station should also be guided by a Part</li> </ul>
		Il/Secondary Planning process, or equivalent.
City of Oshawa 001-06	The third land use policy under Section 8.3.1 of the M.T.S.A. Policy Directions Report will allow places of worship within mixed use buildings and not in freestanding buildings in M.T.S.A.s. Staff are seeking clarification from the Region if they will be asking the Province to amend the D.R.O.P. to permit places of worship in Employment Areas in this regard.	<ul> <li>The Proposed Policy Directions for Envision Durham address Places of Worship in Employment Areas, and broader permissions therein. Any changes in this regard will come forward as part of the new Regional Official Plan.</li> <li>This comment will be considered through the broader Envision Durham exercise.</li> </ul>
City of Oshawa 001-07	<ul> <li>Under Section 8.3.1 of the M.T.S.A. Policy</li> <li>Directions Report, automobile-oriented</li> </ul>	<ul> <li>The proposed policy related to limiting automobile-oriented uses is intended to apply to the establishment of new uses and to enable higher density, transit oriented</li> </ul>

Major Transit Station Areas Proposed Policy Directions Submissions Compendium 16

Submission Number	Description of Submission	Regional staff response
and Name		
	uses, including drive-through establishments, service stations, land	mixed-use development. Allowing existing uses to continue as legal non-conforming
	extensive vehicle oriented	uses would be permissible under the
	uses, car washes, warehousing, public self-	PMTSA policies.
	storage facilities, similar uses and	<ul> <li>Transitional policies that would allow for new</li> </ul>
	lower density and land extensive uses are	drive-throughs in PMTSAs in the interim are
	not permitted. Staff would like to highlight	not being contemplated.
	that there are existing automobile-oriented	
	uses in the proposed M.T.S.A.s. Clarity is	
	needed in terms of whether it is the intention	
	of the Region to make these legal	
	nonconforming	
	uses or whether this land use policy will only	
	prevent new auto-oriented	
	land uses in M.T.S.A.s. The Region is	
	encouraged to explore transitional policies	
	which are flexible enough to allow drive-	
	through establishments until such time as	
	the M.T.S.A. develops.	
City of	<ul> <li>The first rail corridor policy under Section</li> </ul>	<ul> <li>For clarity, reference to a "by-law" in Section</li> </ul>
Oshawa	8.3.5 of the M.T.S.A. Policy Directions	8.3.5 of the Policy Directions relates to a
001-08	Report will allow by-laws to be passed to	zoning by-law' to be implemented by the
	permit development, in accordance with the	respective area municipality.
	policies for the M.T.S.A., involving decking	
	over a Rail Corridor, provided that all	
	appropriate technical studies have been	
	undertaken and only in accordance with the	
	policies for the MTSA, to the satisfaction of	
	the applicable railway authority. Staff are	
	seeking clarity as to whether the reference	

Major Transit Station Areas Proposed Policy Directions Submissions Compendium

Submission		
Number and Name	Description of Submission	Regional staff response
	to a "by-law" relates to a zoning by-law or if it is in relation to a different type of by-law.	
City of	<ul> <li>It will be a challenge for the City of Oshawa</li> </ul>	<ul> <li>The proposed amendment does not identify</li> </ul>
Oshawa	to achieve a minimum gross density target	the existing Oshawa GO Station as a
001-09	of 150 residents and jobs combined per	PMTSA in recognition of its existing land
	hectare (as prescribed in the Growth Plan).	use context.
	<ul> <li>The existing Oshawa GO Station is</li> </ul>	
	surrounded primarily by employment lands,	
	which the City needs in order to achieve its	
	current 2031 employment targets.	
	Furthermore, the Oshawa GO Station	
	M.T.S.A is already mostly developed and is	
	physically constrained by infrastructure such	
	as rail corridors and the Highway 401	
	corridor. Staff support having an alternative	
	reduced density target that is reflective of	
	jobs only for the existing Oshawa GO	
	Station M.T.S.A. due to the lack of	
	opportunity for transit oriented development	
	(particularly residential development) and	
	the nature of the existing built environment in the vicinity of this station	
City of	Staff support shifting and expanding the	<ul> <li>The most recent proposed configuration for</li> </ul>
Oshawa	proposed delineation of the Thornton's	the connection from the CN rail corridor
001-010	Corners M.T.S.A. eastwards to reflect	south of Highway 401 northerly to the CP
	Metrolinx's preferred alignment as contained	Rail corridor provides completely separate
	in the document entitled "Bowmanville Rail	rail lines for GO trains and CP freight trains.
	Service Extension: Initial Business Case	The proposed configuration includes
	Update" dated February, 2020.	construction of a new bridge parallel to and
		immediately east of the existing CP Rail

Major Transit Station Areas Proposed Policy Directions Submissions Compendium

Submission Number	Description of Submission	Regional staff response
and Name		
	' '	bridge, as well as a grade-separated
	2020 regarding City comments on	crossing of the GO and CP lines north of the
	employment conversion requests, staff	bridges. This additional rail infrastructure
	requested the Region to consider the	creates an additional barrier to
	potential conversion of lands within the draft	implementation of the planned Stellar Drive-
	delineation of the Thornton's Corners	Laval Drive connection, which will increase
	M.T.S.A. from employment lands to mixed-	the costs and complexity of construction.
	use development.	<ul> <li>Metrolinx has agreed to protect a 30 m wide</li> </ul>
	<ul> <li>The Region should consider through the</li> </ul>	corridor for the future road connection
	land needs assessment process the	across the rail corridor, so there would be no
	potential for the proposed M.T.S.A.	structures in the way of future construction
	surrounding the planned future Thornton's	of a Stellar-Laval underpass under the rail
	Corners GO Station to accommodate	lines. The location of this corridor will be
	opportunities for appropriate residential	confirmed through the on-going design work
	development.	for the rail lines, and may require adjustment
	<ul> <li>Establishing M.T.S.A. specific employment</li> </ul>	to the alignment of the corridor for the Laval
	targets should be considered. Alternatively,	Drive extension that was identified through
	any employment lands that are converted in	previous Site Plan review work on the
	the proposed Thornton's Corners M.T.S.A.	CMHC lands in 2016.The Stellar Drive-Laval
	should be replaced elsewhere in the City in	Drive connection was added to the Regional
	order that the City's employment targets can	Official Plan in 2018, but it is not yet
	be achieved.	included in the Region's current DC or
	<ul> <li>Staff note that to make this M.T.S.A. more</li> </ul>	Capital Program. The Region does not have
	viable, the Region needs to advance an	current plans to initiate an Environmental
	Environmental Assessment for the easterly	Assessment (EA) study for this road, as
	extension of Stellar Drive from Thornton	there is currently insufficient information
	Road South to the westerly terminus of	available to support proceeding with an EA.
	Laval Drive (shown as a Future Type "C"	However, Metrolinx will be including a
	Arterial Road in the D.R.O.P.). Through the	limited study of the Stellar-Laval connection
	City's previous comments on the Region's	as part of their overall transportation study

Major Transit Station Areas Proposed Policy Directions Submissions Compendium

Submission Number	Description of Submission	Regional staff response
	Integrated Transportation Master Plan, staff noted that the City considers this future road connection to be a Regional Road, and should be constructed at the Region's cost.  To facilitate the development of the M.T.S.A., the environmental assessment for this road section should be advanced in a timely fashion so as to be appropriately coordinated with Metrolinx's advancement of the development of the Thornton's Corners GO Station.	for the TPAP addendum. The Region expects that additional study of this connection will be necessary as part of the planning and development of the Thornton's Corners PMTSA. As these studies progress, more information will become available on the Metrolinx rail corridor, transit-oriented communities and related development, which will allow the Region (in cooperation with the City of Oshawa and Metrolinx) to determine if and when additional study is necessary and appropriate.
City of Oshawa 001-011	Staff recommend amending the boundaries of the Central Oshawa GO Station M.T.S.A. to include the self-storage facility on the east side of Storngo Boulevard, given that the size and location of this site makes it ideal for more intensive development in the long term.	The proposed amendment includes this change to the Central Oshawa GO Station PMTSA delineation.
City of Pickering 002-001	<ul> <li>A master planning exercise was fairly recently completed for the Pickering City Centre (Urban Growth Centre), through the adoption of Amendment 26 to the Pickering Official Plan, a City Centre Zoning By-law, and Urban Design Guidelines, which addresses most of the lands within the Pickering MTSA.</li> <li>Staff acknowledge that the City will be updating the Official Plan in the context of the new Growth Plan and Regional Official</li> </ul>	Comment noted. This change has been included in the proposed amendment.

Major Transit Station Areas Proposed Policy Directions Submissions Compendium

Submission Number and Name	Description of Submission	Regional staff response
	Plan. Staff request the Region to revise the policy direction to allow completion of Secondary Plans, block plans or equivalent.	
City of Pickering 002-002	Although the notion of maximum parking requirements is supported, it may still be challenging to implement it, since many of the services offered in the Pickering MTSA are offered at a Citywide and Regional scale, and predominantly accessed by private vehicle.	Protected Major Transit Station Areas offer tremendous opportunities for intensification in Durham, as key strategic growth areas. Regional staff support reduced parking standards for these areas. It is recognized that this shift will impact how area municipalities will deliver parking services and enforcement in future as the Region and area municipalities transition to intensified development in our Centres, Corridors and MTSAs.
City of Pickering 002-004	<ul> <li>It is recommended that, for greater clarity, the Region include free standing "offices" in addition to permitting them as part of a mixed use development in MTSAs.</li> </ul>	<ul> <li>The proposed amendment has been revised to include office and major office as a permitted land use.</li> </ul>
City of Pickering 002-005	Related to permitted uses and infrastructure as a permitted use, it is recommended that the Region confirm that "infrastructure" includes district energy systems.	The Envision Durham Proposed Policy Directions include the following definition for "infrastructure" to be included in the new ROP. Infrastructure: meaning physical structures (facilities and corridors) that form the foundation for development. Infrastructure includes sewage and water systems, septage treatment systems, stormwater management systems, waste management systems, electricity generation facilities, electricity transmission and

Major Transit Station Areas Proposed Policy Directions Submissions Compendium 21

Submission Number and Name	Description of Submission	Regional staff response
		distribution systems, communications/ telecommunications, transit and transportation corridors and facilities, oil and gas pipelines and associated facilities.  District energy systems would be included as a distribution system in this definition.
City of Pickering 002-006	• The prohibition of drive-through establishments may be too restrictive. There are various banks and restaurants with drive-through facilities that are operating compatibly within the Pickering's MTSA. It is recommended that the Region forego the prohibition of drive-through establishments within MTSAs and allow the ancillary use to be addressed by area municipalities through area municipal policy or site-specific zoning by-law provisions.	The proposed policy related to limiting automobile-oriented uses is intended to apply to the establishment of new uses. Area municipalities may approach existing uses as legal non-conforming in their planning documents.
City of Pickering 002-007	Despite prohibiting warehousing, self- storage, and similar uses, it is requested that the Region clarify that self-serve parcel storage lockers/kiosks for ground-based parcel deliveries that are part of last mile delivery networks, be permitted as an accessory use to the main development.	<ul> <li>The prohibition of warehousing, self-storage and similar uses was intended for singular uses. Supportive infrastructure integrated into a mixed-use building would be permitted.</li> </ul>
City of Pickering 002-008	<ul> <li>Please clarify whether the reference to "streets" in the urban design and built form policy directions is only in reference to public streets, or both public and private streets.</li> <li>On large redevelopment sites, some buildings will front private streets or aisles.</li> </ul>	<ul> <li>Comment noted. The use of the term streets was not intended to describe ownership.</li> </ul>

Major Transit Station Areas Proposed Policy Directions Submissions Compendium 22

Submission Number	Description of Submission	Regional staff response
and Name		
City of	In view of the fact that urban design	The proposed amendment includes direction
Pickering	guidelines are non-mandatory, it is	to the area municipalities to develop Urban
005-009	recommended that the Region consider	Design Guidelines to guide the desired land
	revising the policy direction in Section	use, density, built form and the pedestrian
	8.3.2.8 of the MTSA Report to require	oriented public realm for each PMTSA.
	developments to meet the intent and	
	principles of municipal urban design	
	guidelines.	
City of	<ul> <li>In relation to the public realm and open</li> </ul>	<ul> <li>Comment noted. The proposed amendment</li> </ul>
Pickering	space policy direction, it is recommended	includes a reference to public art in
002-010	that the Region consider including the	PMTSAs.
	provision for public art in the public realm.	
City of	<ul> <li>It is recommended that the Region consider</li> </ul>	<ul> <li>The consideration of CPTED principles into</li> </ul>
Pickering	a policy direction encouraging station areas	the Regional Official Plan will be addressed
002-011	and public spaces to be designed according	through the broader Envision Durham
	to Crime Prevention Through Environmental	exercise.
	Design (CPTED) principles where those	
	principles are complementary to the urban	
	design principles and guidelines.	
City of	<ul> <li>It is recommended that the Region consider</li> </ul>	<ul> <li>Comment noted. The proposed amendment</li> </ul>
Pickering	a policy direction ensuring public spaces	includes a policy that recognizes matters of
002-012	and pedestrian networks/connections are	accessibility for persons with disabilities
	designed to be accessible and barrier-free.	
City of	<ul> <li>Since there is no guarantee that the design</li> </ul>	<ul> <li>Comment noted. The proposed amendment</li> </ul>
Pickering	of pedestrian areas could ensure comfort for	includes reference to convenient, direct,
002-013	all users under all circumstances, it is	sheltered pedestrian access to stations.
	recommended that the Region consider	The inclusions of specific reference to
	revising the policy direction to maximize	wind/thermal have not been carried forward
	wind and thermal comfort conditions to the	to the proposed amendment.
	extent feasible.	

Major Transit Station Areas Proposed Policy Directions Submissions Compendium 23

Cubmicoion		
Number and Name	Description of Submission	Regional staff response
City of Pickering 002-014	Inclusionary zoning could be helpful tool to facilitate affordable housing within MTSAs. Staff strongly support the preparation of a housing assessment report by the Region.	<ul> <li>Comment noted. Work is underway on the preparation of a housing assessment report to support the local implementation of Inclusionary Zoning, which will be reported on separately.</li> </ul>
City of Pickering 002-015	It is recommended that the Region elaborate if targets and timelines for the proposed monitoring metrics will be established and reported on, and how the data will be used to ensure the vision, goals, and objectives of MTSAs are achieved.	<ul> <li>The proposed amendment includes an enabling policy that will signal interest in monitoring growth in PMTSAs. The details regarding timelines and specific targets will be developed as part of further work following approval of the ROP related to other growth monitoring objectives.</li> </ul>
Town of Ajax 003-001	Staff are supportive of the proposed delineation of the Ajax MTSA as the boundaries recognize surrounding barriers and existing employment uses to the east. Future land use studies will need to be completed as part of the Town's next Official Plan Review to create a comprehensive vision for the MTSA, applying specific land use policies and urban design framework.	<ul> <li>Comment noted. The proposed amendment recognizes the need/requirement for future planning studies, such as a secondary plan for PMTSAs.</li> </ul>
Town of Ajax 003-002	Staff reviewed the MTSA Policy Directions Report released by the Region and are generally supportive of the overall policy framework as many policies resemble the policy framework currently utilized in the Ajax GO Transit Station Mixed Use Area designation. The policy framework also represents good planning with a variety of policies that support Transit Oriented	Comment noted.

Major Transit Station Areas Proposed Policy Directions Submissions Compendium 24

## Major Transit Station Areas Proposed Policy Directions Submissions Compendium

Submission		
Number and Name	Description of Submission	Regional staff response
	provided that they comply with density requirements. This can also ensure that MTSAs develop with a slightly more diverse	
	range of housing options.	
Town of	Currently, it is unclear if recreational uses,	Commercial fitness centres would be
Ajax	such as 'commercial fitness centres' would	permitted as defined in the relevant area
003-005	be considered a 'commercial' use or 'public	municipal official plan and/or zoning by-law,
	recreation' use. It is recommended that	either as freestanding commercial facilities,
	'recreational uses' be added to policy 8.3.1.5	or as part of a mixed-use building.
	to permit a wider array of recreation uses.	
Town of	<ul> <li>Proposed policy 8.3.2.1 reads "areas within,</li> </ul>	<ul> <li>Agree. The reference to showcasing</li> </ul>
Ajax	adjacent, and in close proximity to	building heights has not been included in the
900-800	Commuter Stations and Transportation	proposed amendment to respond to local
	Hubs, will be reserved for the highest	conditions.
	development densities that showcase	
	building heights to create focal points within	
	the MTSAs." While staff agree that these	
	locations are best positioned to support the	
	achieved should be left to the local	
	municipality and the required secondary	
	planning. Prescribing that local	
	municipalities create focal points that	
	showcase building heights does not allow	
	municipalities to consider local conditions	
	and pre-determines a design outcome that	
	may not align with the municipalities' vision.	
	It is recommended that the wording 'to	
	showcase building heights' be removed.	

Submission Number and Name	Description of Submission	Regional staff response
Town of Ajax 003-007	<ul> <li>Proposed policy 8.3.4.5 identifies that "a highly permeable road network with shorter blocks and frequent controlled crossings will be provided to optimize opportunities for safe and flexible pedestrian travel options." Staff support this policy as it is important to support pedestrian movement within MTSAs. Two Regional roads, Westney Road South and Bayly Street West, run through the Ajax MTSA. Staff want to ensure that this policy is also applied to Regional roads. Therefore, it is requested that a sentence, or similar wording, be added to the end that reads "This policy shall also apply to Regional roads."</li> </ul>	Comment noted. The Envision Durham Proposed Policy Directions included policy directions related to the design of arterial roads in Strategic Growth Areas (that include PMTSAs), through a complete streets approach, to help control traffic speeds while promoting safe, attractive environments for active transportation. This suggestion has not been incorporated into the proposed amendment.
Town of Ajax 003-008	The MTSA Policy Directions report proposes that the Region undertake the required assessment report needed to support inclusionary zoning on behalf of local municipalities, and develop the implementing policy framework for inclusion in local Official Plans. Staff agree with this approach as the required assessment report can be costly, and may offer limited cost benefits in the short and medium term if completed at the local level by each municipality. Completing the assessment report at a Regional level will realize efficiencies when completing the report, and	Comment noted.

Major Transit Station Areas Proposed Policy Directions Submissions Compendium

Number	Description of Submission	Regional staff response
and Name	can encourage dialogue and partnerships to manage the affordable units, benefiting both the Region and local municipalities	
Town of Ajax 003-009		<ul> <li>The Regional CIP project is proceeding separately and staff would welcome opportunity to work together at the</li> </ul>
	MTSAs to support job creation in these areas. Staff are agreeable to working with the Region in the development of the	appropriate time.
	Regional CIP and provide insight into the positive outcomes and challenges experienced by the Town when	
Municipality	<ul> <li>At a high level, staff support the draft policy</li> </ul>	Comment noted.
of Clarington	directions. The comments contained herein	
004-001	add clarity and serve to improve the implementation of those directions as they	
Municipality	<ul> <li>The Municipality requests that the Region</li> </ul>	Comments noted.
of Clarington	commit in policy to support the decisions of	<ul> <li>The Region is examining the implementation</li> </ul>
004-002	local Council's based on good planning.	of a Regional Community Improvement Plan
	<ul> <li>Regional and/or Local Council decisions related to development within current and</li> </ul>	through a separate, but ongoing project.
	future Secondary Plans within MTSAs	
	should not be weakened by other tools like	
	CIPs. In addition, the municipality requests	
	that the implementing ROPA be clear in	
	terms of respecting the role of the local	
	terms of zoning and site plan control.	

Major Transit Station Areas Proposed Policy Directions Submissions Compendium 28

Submission		
Number and Name	Description of Submission	Regional staff response
Municipality of Clarington 004-003	• The delineation of MTSA's should be conceptual, similar to the current policies for Regional Centres. The detailed delineation and boundary should be left to local Official Plans, Secondary Plans and/or Master Block Plans. This approach will respect the local council/municipality in guiding development through local planning tools, will reduce unnecessary ROPA's for minor changes, and will add certainty as developers will continue to deal with municipalities as the one window for development applications. Section 8.3 #7 should be reworded accordingly.	<ul> <li>The Growth Plan broadly supports intensification and the creation of compact and complete communities. However, it prioritizes Strategic Growth Areas (SGAs) as focused areas for mixed-use development at high densities.</li> <li>Major Transit Station Areas are identified as an SGA, similar to Urban Growth Centres and Regional Centres. To effectively monitor growth and performance, the Growth Plan requires SGAs to be assigned a minimum density target and their detailed boundaries to be delineated in the upper tier official plan.</li> <li>MMAH staff have confirmed that the PMTSA boundaries are required to be delineated in the Regional Official Plan to conform to the Growth Plan.</li> </ul>
Municipality of Clarington 004-004	Staff have heard concerns from business owners south of Baseline Road related to the protection of their businesses. The policy directions should be updated to protect the rights of existing industrial businesses, including the permissions to expand on their current uses in the future, within the MTSAs and may be outlined in a Secondary Plan/Master Block Plan.	The proposed amendment includes policy that directs area municipalities to detail land use designations within the boundary. The Municipality of Clarington may continue to designate this area for employment uses in its official plan and Secondary Plan/Master Block Plan.

Submission Number and Name	Description of Submission	Regional staff response
Municipality of Clarington 004-005	The current definition of "Affordable Housing" in the Regional Official Plan is out of date. Staff requests that the Region commit to creating opportunities for Affordable Housing within MTSAs by:     Including policies for Inclusionary Zoning to establish specific targets,     Including policies that state the Regions definition of Affordable Housing is a foundation and     Including policies that clarify that High density does not equal affordable.	<ul> <li>The Envision Durham Proposed Policy Directions indicate the Region's approach for affordable housing</li> <li>Following the outcome of the comprehensive housing assessment, staff will be presenting a report pertaining to Inclusionary Zoning under separate cover.</li> </ul>
	Clarington Staff also support the idea of the Region preparing the required assessment report and enabling policies for implementation by the local area municipalities.	
Municipality of Clarington 004-005	Clarington Staff support the idea of a Regional Community Improvement Plan to establish incentives or otherwise utilize the powers under the Planning Act, to support the principles and policies of Regional and Local Plans, including measures to support affordable housing, high-density mixed-use development, sustainability, and energy efficiency.	Comment noted.
Municipality of Clarington	There is no discussion of Sustainability     within Section 8 "Proposed Policy	<ul> <li>Comment noted. Envision Durham and the new Regional Official Plan will consider</li> </ul>

Major Transit Station Areas Proposed Policy Directions Submissions Compendium

Submission		
Number and Name	Description of Submission	Regional staff response
004-006	Directions". The policies should incorporate the key Sustainability principles guiding the policies and should be the Driving force of the design of our MTSAs. These policies should relate to building design, trails, open spaces, etc.	sustainability principles as an overarching goal.
Municipality of Clarington 004-007	How are the proposed policies implementing the Economic Development Plan of the Region? If a key component of the Plan is to make Durham Region an Energy Capital, the Regions plan should include policies that advance this focus within and surrounding the MTSAs. For example, the MTSA in Courtice should advance the energy cluster based on plans of OPG and the ongoing work within the Courtice Energy Park.	Comment noted. The Envision Durham Proposed Policy Directions released in March 2021 include key policy directions related to a "Prosperous Economy" in Durham.
Municipality of Clarington 004-008	Getting people to the GO station via local transit needs to be addressed more thoroughly, with stronger policy language than "provide opportunities." Are there other GO stations (in or out of Durham Region) that have essentially no local transit service? Are there any studies that suggest a high order transit station without local transit service is viable?	Comment noted. It is contemplated that each of the proposed GO stations would provide local transit service connections.
Municipality of Clarington 004-009	Policies should include the submission of Urban Design and Sustainability Guidelines, specific to each MTSA.	<ul> <li>The proposed amendment includes direction to the area municipalities to develop Urban Design Guidelines for each Protected Major</li> </ul>

Major Transit Station Areas Proposed Policy Directions Submissions Compendium

## Major Transit Station Areas Proposed Policy Directions Submissions Compendium

Submission			
Number and Name	Description of Submission		Regional staff response
Municipality of Clarington 004-011	The Region should continue to be a commenting agency for zoning and site plan development applications. (Section 8.3.6)	•	Comment noted. No change to process is proposed by the amendment.
Municipality of Clarington		•	Comment noted. PMTSAs offer unique opportunities for mixed use communities in
004-012	important as achieving density and heights. The document should be updated to include policies in this regard		Durham. While this is a change in approach at the Region, it is in line with the goals and objectives of the Growth Plan related to strategic growth areas
Municipality	The northern edge of the MTSA delineation should	•	Comment noted. The proposed amendment
of Clarington 004-013	be revised to remove curving upwards along the northern edge of the MTSA, to not introduce conflicts with the Southeast Courtice Secondary		has incorporated this change to the delineation of the Courtice PMTSA.
ŀ	1 1 2 1 1 1 1 1 1 1 1 1 1 1 1 1 1 1 1 1		
I own of Whitby 005-001	I own of Whitby generally supports the proposed policy but requires further details to better assess the implications for implementation at the local level.	•	Comment noted.
Town of	Enable local decisions based on local context:	•	Comment noted. Section 16(16) of the
Whitby	MTSA policies should be enabling, not prescriptive,		Planning Act indicates that if an official plan
005-002	allowing the local circumstances to be taken into		contains policies for protected major transit
	and intensification unique to each MTSA.		station areas, it must also contain policies that identify the number of residents and
	-		jobs collectively per hectare that are
			planned to be accommodated within the
			area, and require official plans of the
			relevant lower tier municipality to identify the
			authorized uses of land in the area and of
			buildings or structures on lands in the area.
			Section 2.2.4.6 of the Growth Plan indicates

Major Transit Station Areas Proposed Policy Directions Submissions Compendium

Submission Number	Description of Submission	Regional staff response
and Name		that within MTSAs, land uses and built form that would adversely affect the achievement of the minimum density targets in this Plan
Town of Whitby	MTSA policies should acknowledge that some employment uses may need to be maintained with	<ul> <li>will be prohibited. Additional policies are provided in 2.2.4.8 and 2.2.4.9.</li> <li>Comment noted. Area municipalities have the flexibility to provide more detailed land</li> </ul>
5000	wrishs, to mitigate potential job displacement and erosion if Employment Area Lands are either converted or impacted by the introduction of sensitive uses. MTSAs require transitional policies.	use designations within the delineated PMTSA boundary while maintaining employment uses in these areas, subject to the overall density target of 150 pj/ha.
Town of Whitby 005-004	Any requirement by the Region for Secondary Plans or Block Plans for MTSAs should be discretionary and not mandatory to reflect local	Protected Major Transit Station Areas offer unique opportunities for mixed use communities in Durham.  Social of the state of the
		policies and designations to ensure that the principles of transit-oriented development and pedestrian oriented design are provided while being responsive to the local context. Secondary Plans also provide an opportunity to establish a positive fit and compatibility between existing communities
Town of Whitby 005-005	MTSAs should support the development of complete communities. The Region should recognize that each MTSA is unique, and the appropriate range of land uses should be specific to each individual MTSA. MTSAs should not be	<ul> <li>and PMTSAs.</li> <li>Comment noted. The theme of complete communities permeates the current ROP.</li> <li>Affordable housing in areas outside of PMTSAs is being addressed through Envision Durham, the Region's municipal comprehensive review.</li> </ul>

Major Transit Station Areas Proposed Policy Directions Submissions Compendium 34

Submission		
Number	Description of Submission	Regional staff response
and Name	the only locations in which affordable housing are	
Town of	The draft list of permitted land uses within MTSA's	<ul> <li>Comment noted. The suite of permitted</li> </ul>
Whitby	should be enabling, not prescriptive, allowing the	land uses is not intended to be exhaustive,
900-500	local area circumstances to be taken into	nor it is intended to imply that each PMTSA
	consideration to permit appropriate development	must include each of the land uses
	and intensification unique to each MTSA.	identified. Area municipalities have the
		ability to shape their respective PMTSA(s)
		through subsequent, more detailed
Town of	Emoraina toobaclasios for sorizina includina	(secolidaly) pialillilig exelcises.
	Ellierging technologies for parking including	<ul> <li>Comment noted.</li> </ul>
Whitby 005-007	structured parking should be considered to support MTSAs and environmental sustainability.	
Town of	Further details are required prior to providing	<ul> <li>Comment noted. The Region has engaged</li> </ul>
Whitby	comments, including the role of area municipalities	<ul> <li>N. Barry Lyon Consultants to undertake a</li> </ul>
002-008	in the preparation of required assessment reports	comprehensive housing assessment to
	for inclusionary zoning.	support consideration of Inclusionary Zoning
		and Regional staff look forward to sharing
		progress on this project in the near future.
Town of	If the MTSA ROPA advances separately, per	<ul> <li>Agree. There will be an opportunity to</li> </ul>
Whitby	Regional Council direction, then there should be	achieve further alignment with the PMTSA
600-500	continued opportunity for further consideration and	policy framework and delineations when the
	potential refinement, through other future	new ROP is being prepared.
	components of the Envision Durham exercise.	
Town of	The Region's proposed boundary for the Whitby	<ul> <li>Comment noted.</li> </ul>
Whitby	GO Station MTSA is supported.	
005-010		
Town of	MTSA ROPA should be considered concomitantly	<ul> <li>The proposed amendment delineates the</li> </ul>
Whitby	with Employment Land conversion requests, and	boundaries of the PMTSAs. The conversion
005-011	other proposed policy directions for growth	of lands within MTSAs current within

Major Transit Station Areas Proposed Policy Directions Submissions Compendium

Number and Name	Description of Submission	Regional staff response
	management to ensure a more comprehensive understanding of the impact of including/excluding certain land with the Oshawa GO MTSA	designated Employment Areas has been addressed through the Envision Durham Growth Management Study - Employment
		Strategy I ecnnical Report, which Indicates that the Region will be able to provide the required amount of Employment Area land
		to achieve the provincial forecast to 2051, while still providing for conversion of lands
		designations within PMTSAs will be defined
		by the area municipalities within their respective planning documents.
Town of	If the Thornton's Corners GO Station MTSA	Comment noted. The location of the
Whitby	permits Mixed Uses, including High Density	proposed Thornton's Corners GO Station
005-012	Residential development then intervening lands	has shifted easterly and would no longer be
	between the MTSA and Durham College, it may be	in the Town of Whitby. The previously
	difficult to develop for Prestige Industrial uses due	proposed employment area conversions
	to compatibility constraints.	contemplated west of the CP Rail Spur are
ŀ		no longer part of the PMI SA boundary.
Town of	Further analysis and discussion with the Region is	• Comment noted. The location of the
Whitby 005-013	required to understand it the Thornton's Corner MTSA delineation should be extended to include	I nornton's Corners GO Station has snifted easterly. Inclusion of the lands west of the
) - ) )	additional lands north of Stellar Drive and West of	CP Rail Spur in Oshawa/Whitby are no
	Corbett Creek, to the Durham College property.	longer being contemplated.
Town of	MTSA ROPA should be considered concomitantly	<ul> <li>The proposed amendment delineates the</li> </ul>
Whitby	with Employment Land conversion requests, and	boundaries of the Protected Major Transit
005-14	other proposed policy directions for growth	Station Areas. The conversion of lands
	management to provide a more comprehensive	within MTSAs current within designated
	understanding of the potential impacts on jobs and	Employment Areas has been addressed
		through the Envision Durnam Growth

Major Transit Station Areas Proposed Policy Directions Submissions Compendium

Submission Number and Name	Description of Submission	Regional staff response
	intensification targets from including or excluding certain lands from the Thornton's Corner MTSA.	Management Study - Employment Strategy Technical Report, which indicates that the Region will be able to provide the required amount of Employment Area land to achieve the provincial forecast to 2051, while still providing for conversion of lands within PMTSAs. Detailed land use designations within PMTSAs will be defined by the area municipalities within their respective planning documents.
Town of Whitby 005-015	The location of the Thornton's Corner MTSA boundary should be contingent upon finalization of the Environmental Assessment for the Oshawa-to-Bowmanville GO Rail Extension, including a decision on the precise location of the new GO Station by the Province.	Comment noted. The amendment to enact a policy framework and delineations for PMTSAs is subject to approval by the Province. It is expected that approval of the amendment, including the Thornton's Corners GO Station would be coincident with commitment for the GO East Extension.

Submission Number	Description of Submission		Regional staff response
Town of	The Town of Whitby has undertaken detailed	•	Comment noted. The proposed amendment
Whitby 005-	planning following extensive public consultation for		prescribes 150 people and jobs per hectare
016	the entire Whitby MTSA area and does not support		for PMTSAs across the entire PMTSA.
	any MTSA provisions that may create an		Height and density requirements would be
	entitlement for additional height or density		set by the requisite municipality.
	beyond that currently identified.	•	Section 16(16) of the Planning Act indicates
			that if an official plan contains policies for
			protected major transit station areas, it must
			also contain policies that identify the number
			of residents and jobs collectively per hectare
			that are planned to be accommodated within
			the area, and require official plans of the
			relevant lower tier municipality to identify the
			authorized uses of land in the area and of
			buildings or structures on lands in the area.

**Public Comments** 

Submission	Document of C. Indiana	Doctor Hetel cacional
Number and Name	Description of Submission	regional stan response
Marvin Green, River Oaks	<ul> <li>Feb 22, 2021: Request that the Employment Area Conversion request for</li> </ul>	<ul> <li>Comment noted. The location of the Thornton's Corners GO Station has shifted</li> </ul>
Group, 21st	1650 Champlain Avenue in Whitby be	easterly and no longer includes lands west
Corripariy inc 001-001	Withdrawn. Both Menkes and Marvin Green as the future and current owners of	or the CP Kall spur.
	the subject site, request that the proposed MTSA draft boundary not be extended	
	further west from what was shown in the Report.	
	submitted comments on benait of GHD requesting the site being included in the MTSA. These	
	comments have not be included as they are	
	superceded by Mr. Green's February	
	correspondence)	
Marvin Green, River Oaks	<ul> <li>Feb 24, 2021: Menkes Business Parks         Limited has executed an Agreement to</li> </ul>	<ul> <li>Comment noted. The location of the Thornton's Corners GO Station has shifted</li> </ul>
Group, 21st	Purchase 1650 Champlain Avenue.	easterly and the delineation no longer
Company Inc	<ul> <li>Request that the Region confirm that the</li> </ul>	includes lands west of the CP Rail spur.
001-002	Employment Land Conversion Request will	
	be withdrawn and no longer considered by	
	the Region; and confirm that the Region	
	Corners MTSA east of Corbett Creek.	
Brandon	Feb 24, 2021: Executed an Agreement to	Comment noted. The location of the
Simon	Purchase 1650 Champlain/ dLAB lands with intention of developing it for industrial	Thornton's Corners GO Station has shifted
	אונון ווונכוווסון כן מכאכוסטווט וו וממפוומו	

Major Transit Station Areas Proposed Policy Directions Submissions Compendium

Submission Number and		Description of Submission	Regional staff response
Menkes Business Parks Limited		uses. Currently in the due diligence period of the Purchase Agreement.	easterly and the delineation no longer includes lands west of the CP Rail spur.
001-003	•	No interest in pursing an Employment Land Conversion and support the Proposed MTSA Draft Boundary for the Thornton's Corner MTSA delineated in the Directions Report.	
Brandon Simon Menkes Business Parks Limited 001-004 McLaughlin 002-001	•	Feb 24, 2021: Want to understand whether there are any planning obstacles to their proposed industrial development.  Dec 3, 2020: There is a deficiency in the MTSA policies concerning environmental sustainability. It is important that the MTSA policies align with the Durham Region Strategic Plan 2020-2024 Goal #1	<ul> <li>Comment noted. The location of the Thornton's Corners GO Station has shifted easterly and the delineation no longer includes lands west of the CP Rail spur. It is our understanding that Menkes has had an early preconsultation meeting with Whitby staff to discuss uses on their property.</li> <li>Comment noted. The current Regional Official Plan includes policies regarding protection of the environment. Envision Durham, the Region's municipal comprehensive review of the Regional Official Plan is proposing a suite of policy directions that will address sustainability, and are not specific to the PMTSAs. For more information, please visit www.durham.ca/envisiondurham to view</li> </ul>
Erwin Waldinsperger 003-001	•	Dec 5, 2020: objects to the Option 2 rail alignment using the CP Rail Bellville spur bridge due to environmental, economic,	<ul> <li>the Proposed Policy Directions Report.</li> <li>Comment noted. Durham is supportive of the GO East Extension connecting with the CP Rail corridor to provide for the</li> </ul>

Major Transit Station Areas Proposed Policy Directions Submissions Compendium

Submission Number and		Description of Submission	Regional staff response
Name	social impac Asser	social and physical reasons, including the impact on the operation of the GM Assembly Plant in light of the ratified	opportunity to developed mixed use communities in proximity to planned GO Stations.
Erwin Waldinsperger 003-002	• Dec 5 pede; wests the la	Dec 5, 2020: suggested that an overhead pedestrian crossing over Hwy 401 at the westside of Thornton Road S. connecting the lands in the vicinity of Leisure Lanes to the existing Oshawa GO station.	<ul> <li>Comment noted. Opportunities to strengthen and protect for pedestrian connectivity will be a consideration.</li> </ul>
Erwin Waldinsperger 003-003	Jan 1 the C Thorr neigh along alignr envirc restric	Jan 14, 2021: Increase train service along the CP corridor through Oshawa from Thornton Road S. will impact 17-18 neighbourhoods vs 7 neighbourhoods along the CN/VIA corridor. Option 4 Route alignment is a viable option with enhanced environmental features and lessen restrictions.	• The Metrolinx Initial Business Case (Feb 2020) evaluated the case for implementing rail service to Bowmanville on the Lakeshore East corridor through various alignments and service patterns. The options presented were based on Metrolinx's initial view of achievable alignments and service patterns on a shared rail corridor, and the infrastructure requirements to enable the service extension – Option 2 was identified as the preferred alignment to advance as part of the Business Case process.
Erwin Waldinsperger 003-004	• Jan 1 needt in the	Jan 14, 2021: CP Freight Service schedule needs to be considered as a priority service in the vicinity of the CP GM spur	<ul> <li>As part of the Metrolinx Initial Business Case (Feb 2020), a high-level assessment of the infrastructure required on the CP corridor to enable a future state where GO service and CP freight operations can exist in tandem on the subdivision has been used. Consideration of not impacting CP's freight operations or future capacity</li> </ul>

Major Transit Station Areas Proposed Policy Directions Submissions Compendium 41

Submission Number and Name	Description of Submission	Regional staff response
		expansion capabilities on the subdivision and its track to General Motor were also factored.
Erwin Waldinsperger 003-005	<ul> <li>Jan 14, 2021: CP Freight Service schedule needs to be considered as a priority service in the vicinity of the CP GM spur</li> </ul>	<ul> <li>Comment noted. Metrolinx plans to twin the CP Rail Spur to connect the GO East Lakeshore Corridor to the GO East Extension.</li> </ul>
Erwin Waldinsperger 003-006	<ul> <li>Jan 14, 2021: past ongoing maintenance practices of railways and poor stormwater management to the north have impacted floral and faunal activities beyond the operated corridors.</li> </ul>	<ul> <li>Comment noted. This comment has been shared with Metrolinx.</li> </ul>
on behalf of Don Lovisa, Durham College 004-001 Harris Bousfields Inc. on behalf of Bara Group 005-001	<ul> <li>Dec 9, 2020. Tequest that the Region consider modifying the Thornton's Corners MTSA boundary to include the Whitby campus. The industrial zoned areas between the Durham College campus and the proposed MTSA disconnects the campus.</li> <li>1201 and 1207 Brock Street South and 1200 and 1202 Green Street (the subject site). The Whitby GO MTSA boundary arbitrarily excludes the subject site; artificially limits the population and employment potential within 500-800 metres of the Whitby GO station; and thus do not conform to the Growth Plan for the</li> </ul>	<ul> <li>Comment noted. The location of the Thornton's Corners GO Station has shifted easterly and the delineation no longer includes lands west of the CP Rail spur. Once the station is established, Durham Region Transit can work with Durham College to ensure connections between the Thornton's Corners GO Station and the campus are provided.</li> <li>Comment noted. The proposed northern MTSA delineation for the Whitby GO Station is the Hwy 401 corridor. The Downtown Whitby Secondary Plan includes the area along Brock Street South.</li> </ul>
	Greater Golden Horseshoe.	

Major Transit Station Areas Proposed Policy Directions Submissions Compendium

Submission Number and Name	Description of Submission	Regional staff response
Lindsay Dale- Harris Bousfields Inc. on behalf of Bara Group 005-002	The subject site falls within a 500-800 metre radius from the centre of the rail platform. South of the Hwy 401 the proposed MTSA boundary extends well outside the 800 metre walking distance.	• Comment noted. Major Transit Station Areas are defined in the Provincial Growth Plan as "The area including and around any existing or planned higher order transit station or stop within a settlement area; or the area including and around a major bus depot in an urban core. Major transit station areas generally are defined as the area within an approximate 500 to 800 metre radius of a transit station, representing about a 10 minute walk."
Lindsay Dale- Harris Bousfields Inc. on behalf of Bara Group 005-003	<ul> <li>The elimination of the MTSA north of the Hwy 401 excludes lands which have already been identified for intensification by the Town of Whitby: the MTSA boundary should be aligned with these areas.</li> </ul>	<ul> <li>Comment noted. Areas identified for intensification in the Downtown Whitby Secondary Plan area can continue and are not hindered whether or not they are included in the PMTSA boundary.</li> </ul>
Lindsay Dale- Harris Bousfields Inc. on behalf of Bara Group 005-004	<ul> <li>The subject site was identified as an area for intensification in OPA 105, distinguishing it from the adjacent low density area and from the Downtown Whitby Secondary Plan area. The subject site should be re-developed for transit- supportive intensification.</li> </ul>	<ul> <li>Comment noted. Intensification within the built-up area is supported.</li> </ul>
Lindsay Dale- Harris Bousfields Inc. 005-005	<ul> <li>Employment Areas were identified, and a determination was made as to whether there is redevelopment potential. As the subject site is designated Mixed Use, this consideration does not apply.</li> </ul>	• Comment noted.

Major Transit Station Areas Proposed Policy Directions Submissions Compendium

Submission		
Number and Name	Description of Submission	Regional staff response
Lindsay Dale-	The Intensification Corridor along Brock	<ul> <li>Comment noted. The Brock Street South</li> </ul>
Harris	Street South was correctly included in the	Intensification Corridor continues to be
Boustields	June 2019 report. There is no need to	recognized in the Town of Whitby's
Inc. on behalf	extend the MTSA boundary – retain the	planning documents.
of Bara Group	Brock Street South Intensification Corridor.	
900-500		
Lindsay Dale-	<ul> <li>As per the 2041 Metrolinx Regional</li> </ul>	<ul> <li>Comment noted. The proposed northern</li> </ul>
Harris	Transportation Plan, the subject site would	MTSA delineation for the Whitby GO
Bousfields	be located within the Secondary Mobility	Station is the Hwy 401 corridor. The
Inc. on behalf	Hub Zone of the Whitby GO Station, hence	Downtown Whitby Secondary Plan includes
of Bara Group	there is no reason for it to be excluded.	the area along Brock Street South.
002-007		
Michael	<ul> <li>Supportive of the policy direction regarding</li> </ul>	<ul> <li>Comment noted.</li> </ul>
Longarini	MTSA Report#2020-P27. Would like the	
006-001	Region to emphasize more mid sized	
	residential buildings and affordable home	
	and rental options.	
Michael	<ul> <li>MTSAs should have a policy regarding</li> </ul>	<ul> <li>Comment noted.</li> </ul>
Longarini	'first-km, last-km' access to sites and	
006-002	development along the major roadways that	
	lead to the MTSA	
Michael	<ul> <li>Higher density of development should be</li> </ul>	<ul> <li>Comment noted.</li> </ul>
Longarini	approved inside and outside of settlement	
006-003	zones that are along Highway 2, in	
	anticipation of future public transit use	
	efficiency	
CP REIT	<ul><li>Growth Plan (2019) policy 2.2.4.3 states</li></ul>	<ul> <li>Comment noted. In order to plan Protected</li> </ul>
Ontario	"Major transit station areas on priority	Major Transit Station Areas to be compact,
Properties	_	mixed use communities, the Region and
Ltd.,	planned for a minimum density <b>target</b>	area municipalities will include a required

Major Transit Station Areas Proposed Policy Directions Submissions Compendium

Major Transit Station Areas Proposed Policy Directions Submissions Compendium

Submission			# 4 4 5 1 5 2 5 C
Number and Name	Description of Submission		кеgional stan response
CP REIT	<ul> <li>General Policy Direction 8.3.4 states "The</li> </ul>	ates "The	<ul> <li>The area municipalities will be required,</li> </ul>
Ontario	Region will encourage area municipalities	icipalities	through subsequent work, to identify a
Properties	to establish minimum job requirements in	ments in	minimum jobs target for their respective
Ltd.,	MTSA's within their respective Official	fficial	Protected Major Transit Station Area to
007-03	Plans". We request clarification as to what	s to what	ensure a balance of jobs and population.
	is intended by "minimum job requirements"  ***********************************	Jirements"	
FILL	Inal are encouraged to be established.	Isned.	F
רדא לה היייניים	In order to provide clarity that MTSAs Will	SAs WIII	Comment noted. The policies proposed
Ontario	consist of a diverse range of employment	oloyment	through the amendment are not intended to
Properties	uses and not only nigner intensity		preciude existing uses from continuing.
Lta.,	employment uses, we suggest that the	lat the	
007-004	wording be updated in the policy directions	directions	
	related to employment uses in MTSAs, to	TSAs, to	
	identify that existing lower intensity	ity	
	employment uses are permitted.		
CP REIT	<ul> <li>Land Use Policy Direction 8.3.1 states</li> </ul>	states	<ul> <li>Comment noted. This introductory</li> </ul>
Ontario	"MTSAs will support a broad mix of	of	language from the policy directions report
Properties	compatible uses at high densities, so that	s, so that	has not been translated to policy in the
Ltd.,	vibrant, active places are created and	and	proposed amendment.
900-200	emerge as focal points within their	<u></u>	
	respective communities. MTSAs will be	will be	
	planned on the basis of providing active	gactive	
	places and streetscapes, allowing a wide	g a wide	
	range and mix of high-density transit-	ınsit-	
	oriented uses, based on pedestrian	ian	
	oriented built form." In our submi	ssion, in	
	order to provide for existing uses over the	over the	
	short and medium terms prior to		
	redevelopment, "over the long term" should	rm" should	
	be added before "on the basis of providing";	providing";	

Major Transit Station Areas Proposed Policy Directions Submissions Compendium

Submission		
Number and Name	Description of Submission	Regional staff response
CP REIT Ontario	Land Use Policy Direction 8.3.1 states "The following land uses will be permitted within	<ul> <li>Comment noted. The policies proposed through the amendment are not intended to</li> </ul>
Properties	MTSAs: 4. Commercial uses including	preclude existing uses from continuing.
Ltd.,	retail, both convenience retail and small-	
900-200	scale retail uses, restaurants, personal and	
	professional service shops, and day care	
	uses". As noted above, the vision for the	
	Bowmanville GO Station MTSA Includes	
	mixed-use development that retains the	
	retall and commercial uses, such as the	
	existing Loblaws supermarket. Retail uses	
	that are not small-scale or convenience	
	retail provide retail anchors that support a	
	complete community. In our submission,	
	clarity should be provided to ensure that	
	retail uses including the supermarket, which	
	is not a convenience retail or small-scale	
	retail use, continue to be permitted;	
CP REIT	<ul> <li>For Urban Design and Built Form Policy</li> </ul>	<ul> <li>The proposed amendment includes policy</li> </ul>
Ontario	Direction 8.3.2.1 that states "Areas within,	language that directs the area
Properties	adjacent, and in close proximity to	municipalities to concentrate the highest
Ltd.,	Commuter Stations and Transportation	densities within Protected Major Transit
200-200	Hubs, will be reserved for the highest	Station Areas on the Commuter Station or
	development densities that showcase	Transportation Hub property, and in close
	building heights to create focal points within	proximity to the Station property to create
	MTSAs", we submit that "planned" should	focal points. The term "reserved" is no
	replace "reserved" before "for the highest	longer used.
	development densities" and that "over the	
	long term" be added after "within MTSAs";	

Major Transit Station Areas Proposed Policy Directions Submissions Compendium

Major Transit Station Areas Proposed Policy Directions Submissions Compendium

Major Transit Station Areas Proposed Policy Directions Submissions Compendium

Submission Number and Name	Description of Submission	Regional staff response
	<ul> <li>The emerging land use policy direction does not provide protection for existing employment uses to continue unhindered until such time that redevelopment occurs;</li> <li>More specifically, the emerging land use policy direction does not speak of properly separating new/proposed sensitive land uses from existing industry, nor of other methods of ensuring land use compatibility as the Courtice MTSA develops;</li> <li>Municipality of Clarington Staff in their February 1, 2021 Staff Report (PDS-009-21), states their support for existing employment uses within the Courtice MTSA, and that they should be protected and allowed to continue pending the redevelopment of surrounding area lands.</li> </ul>	
Bousfields on behalf of Brookfield Residential/ MacMeg Companies 009-001 Bousfields on behalf of Brookfield Residential/	<ul> <li>Ask that the Region provide more information with respect to the delineation of the MTSA. Defining the walkshed by the circles around a station are not necessarily suitable for all MTSAs. In Courtice, as an example Highway 401 is a significant barrier to pedestrian and active transportation movements.</li> <li>Request that additional information be provided with respect to the mechanisms to refine the MTSA boundaries, as discussed in 8.3 Item 7. Specifically, if MTSAs are delineated in the</li> </ul>	<ul> <li>The Major Transit Station Area delineation process is detailed in the <u>Urban System Discussion Paper</u> for Envision Durham released in June 2019 (see www.durham.ca/envisiondurham). The 500 m and 800 m circles were one step in the process to develop the draft delineations.</li> <li>The Ministry of Municipal Affairs and Housing in their comments have advised that this minor refinement process cannot occur and that the delineation that is approved in the Regional Official Plan</li> </ul>

Major Transit Station Areas Proposed Policy Directions Submissions Compendium

Submission Number and		Description of Submission	Regional staff response
MacMeg Companies 009-002		Region's Official Plan that will be approved by the Province, how will the refinements be made? The Region's policies should provide that MTSA boundary changes identified through a Secondary Plan or a local municipal Official Plan amendment would not require a Regional Official Plan Amendment.	cannot be modified without amendment to the Regional Official Plan. This policy was not included in the proposed amendment.
Bousfields on behalf of Brookfield Residential/ MacMeg Companies 009-003	•	With respect to the responsibilities of the upper and lower-tier municipalities, we support policy 8.3.6, item 3 (page 19) which states that land use, density, built form, urban design policies and implementation policies will be included in area municipal official plans. However, there are statements in other sections of the Report that indicate that there is an intention to address some of these matters in the Region's Official Plan.	Comment noted. The policies of the Growth Plan direct the upper tier municipality to be more specific related to strategic growth areas. Also, Protected Major Transit Station Areas offer a unique opportunity in the Region to plan for mixed use communities.
Bousfields on behalf of Brookfield Residential/ MacMeg Companies 009-004	•	Further, we would submit that the mix of uses included in each MTSA should be determined by the local municipality, particularly the inclusion of non-residential uses.  Not all station areas can support the same mix of uses (as an example, some may be more appropriate for new office development than others), acknowledging that Appendix B states that the Courtice	<ul> <li>Comment noted. While the proposed amendment includes permitted and prohibited land uses for Protected Major Transit Station Areas, the area municipality will be responsible for designating land uses within the delineated boundary.</li> </ul>

Major Transit Station Areas Proposed Policy Directions Submissions Compendium

Submission Number and Name		Description of Submission	Regional staff response
		MTSA would support an array of uses including major office development.	
Bousfields on	•	Supportive of the target of 150 residents	The proposed amendment includes a policy that requires a minimum of 150 people and
Brookfield		respectfully request that the Region confirm	jobs per hectare across the entire Protected
MacMeg		that the density target is intended as an average density to be achieved across the longs in each	that the area municipality would need to
009-005	•	In this regard, some of the policies should	category to demonstrate the 150 people
		be revised (e.g. 8.3.1 Item 1) to provide that if the density is achieved on average across	and jobs per hectare can be achieved.
		the entire MTSA there would be flexibility in the permitted built form and density types.	
	•	Use of consistent terms or definitions to	
		describe different forms of density might help to clarify this.	
Bousfields on	•	The Report refers to the potential use of	The Regional CIP project was initiated in
behalt of Brookfield		regional community improvement plans (section 8.3.6); are there more details on	late 2020 and consultation on any proposals will be later in 2021
Residential/		this approach?	
MacMeg			
Companies 009-006			
Bousfields on	•	Can the Region provide clarification with	The Region would still continue to act as a
behalf of		respect to their role in the approval of	circulation agency, with particular input
Brookfield		development referred to in 8.3.6 Item 1.	from our TOD Office.
Residential/		Would the Region's role be an agency that	
MacMeg		is circulated on the applications submitted	
Companies			

Major Transit Station Areas Proposed Policy Directions Submissions Compendium

## Major Transit Station Areas Proposed Policy Directions Submissions Compendium

Submission Number and Name	Description of Submission	Regional staff response
	<ul> <li>policy structure for MTSA without being prescriptive.</li> <li>Further, the Regional Official Plan policies should provide that local municipalities can modify development standards that are included in the Regional Official Plan in their own local Official Plans without triggering a Regional Official Plan Amendment.</li> </ul>	
The Biglieri Group on behalf of Courtice- Baseline Inc. 010-001	<ul> <li>Are in full support of the Subject Site's inclusion within the proposed Courtice MTSA. The Site's proximity to the future Courtice GO Train Station, being within the 500 metre walkshed buffer from the GO Platform, make it an ideal location for higher density, mixed-use development.</li> <li>Support the need to develop an appropriate mix of higher density, transit-oriented land uses to help foster transit demand and supporting transit-oriented development within and around the proposed MTSAs. The Subject Site's location can support higher density development for a broad range of uses.</li> </ul>	<ul> <li>Comment noted.</li> <li>Detailed land uses will be identified by the Municipality of Clarington through subsequent work.</li> </ul>
The Biglieri Group on behalf of Courtice- Baseline Inc. 010-002	Section 8.3.1 states "MTSAs will support a broad mix of compatible uses at high densities". A mix of land uses will encourage the development of complete communities within the MTSA. Mid-rise and high-rise apartments are identified as	<ul> <li>Comment noted. Special needs housing could be included as a mix of compatible uses, subject to subsequent work being undertaken by the Municipality of Clarington.</li> </ul>

Major Transit Station Areas Proposed Policy Directions Submissions Compendium

Submission		
Number and Name	Description of Submission	Regional staff response
	permitted higher-density land uses. We request that Special Needs housing such as long term care facilities, retirement homes, and seniors housing be included	
The Biglieri Group on behalf of Courtice- Baseline Inc. 010-003	Section 8.3.1 also identifies additional permitted land uses including commercial uses. We request that hotels be added as permitted commercial uses to ensure that a comprehensive range of land use is maintained.	<ul> <li>Comment noted. Hotels have been listed as a land use to the proposed Regional Official Plan Amendment.</li> </ul>
The Biglieri Group on behalf of Courtice- Baseline Inc. 010-004	• The Proposed Policy Directions Report notes that automobile-oriented uses are not permitted within the MTSA. We generally support this policy to encourage transitoriented development that favours active transportation and public transit usage. In consideration of the location of the Subject Site in relation to the Highway 401 and Courtice Road interchange, we request that there be allowance for site-specific policies be included in the Courtice Employment Lands Secondary Plan that may permit certain automobile-oriented uses and that specific uses be identified in the implementing zoning by-law.	Comment noted. Protected Major Transit Station Areas offer unique opportunities for mixed use communities in Durham. While this is a change in approach at the Region, it is in line with the goals and objectives of the Growth Plan related to strategic growth areas.
The Biglieri Group on behalf of Courtice- Baseline Inc.	<ul> <li>Sections 8.3.2 and 8.3.3 outline policies relating to Urban Design and Built Form, and Public Realm &amp; Open Space, respectively. These broad policies are supported to ensure a high-quality public</li> </ul>	<ul> <li>It is our understanding that the Municipality of Clarington would be including urban design guidelines as part of their ongoing Secondary Planning exercise.</li> </ul>

Major Transit Station Areas Proposed Policy Directions Submissions Compendium

Major Transit Station Areas Proposed Policy Directions Submissions Compendium

Submission		Description of Submission	Positional etaff reconsed
Name			Negional Stan Tesponse
		for "out-parcel or pad developments" within the parking areas. This type of intensification redevelopment has been	
		undertaken at various Home Depot sites throughout the GTA.	
MHBC	•	It is requested that Draft OPA policies are	Comment noted. Matters related to land
Planning on behalf of		implemented which would require new developments in proximity to Home Depot	use compatibility would represent a
Home Depot		sites to undertake the necessary	residential development adjacent to a
(Pickering &		compatibility and mitigation studies, in order	Home Depot facility, that would be
Bowmanville)		to address items such as air quality, odour,	evaluated through the development review
011-003		dust, noise, etc. with respect to Home	process. The Region, as a commenting
		Depot's operations.	authority, would review and comment on
		=======================================	any required studies as they are med.
GHD on	•	Generally supportive of the policy	<ul> <li>Comment noted.</li> </ul>
behalf of		document and will continue to provide	
Tribute		specific comments on the detailed wording	
Communities		of the proposed policies when they are	
(Courtice) 012-001		released. Agree with the subject property being included in the MTSA.	
GHD on	•	The document needs to be consistent in its	Comment noted. The proposed
behalf of		language - e.g. high density vs higher	amendment has been reviewed with this
Tribute		density, low density vs lower density	comment in mind.
Communities			
(Courtice)			
012-002			
GHD on	•	As a Regional policy document the land	<ul> <li>Comment noted. Protected Major Transit</li> </ul>
behalf of		use framework should be general and leave	Station Areas offer unique opportunities for
Tribute		flexibility for specific land use policy	mixed use communities in Durham. While this is a change in approach at the Region
			יייטפייי מי הייט אין האטואלט יין מאומיואלט ייטפייין מי הייט ייטפייין,

Major Transit Station Areas Proposed Policy Directions Submissions Compendium

Submission		
Number and Name	Description of Submission	Regional staff response
Communities (Courtice) 012-003	variation at the area municipal level in order to fit local circumstances.	it is in line with the goals and objectives of the Growth Plan related to strategic growth areas.
GHD on behalf of Tribute Communities (Courtice) 012-004	Related to the Vision, the principle that the highest densities be concentrated at or adjacent to the station property with a reduction in density further away is endorsed. The specifics of these density numbers and housing types should be determined in the area municipal Official	Comment noted.
	Plans.	
GHD on	<ul> <li>Agree that the overall density of 150 people</li> </ul>	Comment noted. The minimum density
penali or Tribute	and jobs per nectare is an appropriate policy for the DROP as it comes directly	target of 150 people and jobs per hectare is anticipated for the entire Protected Major
Communities	from Provincial policies. We understand	Transit Station Area. It is expected that
(Courtice)	and emphasize that this is a minimum	area municipalities would identify minimum
012-005	density and an overall average target which would be implemented through a	targets for people and/or units by land use designation.
	graduation of densities.	
GHD on	Do not agree with the establishment of	Comment noted. Minimum job
penalt of Tribute	minimum job quotas. These types of policies have never worked in past	requirements are required to be included by
Communities	attempts. At most, targets and land use	documents. Requiring a threshold of
(Courtice) 012-006	designations can be put in place, but not quotas.	minimum jobs helps to encourage a mix of residents and jobs within MTSAs.
GHD on	<ul> <li>If the Regional policy is going to be specific</li> </ul>	Comment noted. The proposed
behalf of	enough to list housing built forms, it should	amendment would allow for a mix of
Tribute	include townhouses as well. Again, the	housing forms, including ground-related
Communities (Courtice)	area municipal Official Plan will have to allocate specific built forms and densities	housing. The achievement of the minimum
· · · · · · · · · · · · · · · · · · ·		

Major Transit Station Areas Proposed Policy Directions Submissions Compendium

Submission		
Number and Name	Description of Submission	Regional staff response
012-007	such that the overall, minimum Regional density target is met.	density target of 150 people and jobs per hectare would apply across the PMTSA.
GHD on	Do not see a reason for the Region to have	Comment noted. Protected Major Transit
behalt ot Tribute	a more prescriptive role in the implementation of development in MTSA's	Station Areas offer unique opportunities for mixed use communities in Durham While
Communities	than in any other part of the Region. The	this is a change in approach at the Region,
(Courtice)	implementation tools available to the	it is in line with the goals and objectives of
012-007	Region as set out in the Durham Regional Official Plan and Provincial legislation	the Growth Plan related to strategic growth areas.
	should be sufficient for development	
	throughout the Region, including MTSA's.	
	I nere Is no need to include separate implementation policies for MTSAs in the	
	ROP.	
Weston	<ul> <li>Request that the lands along Bowmanville</li> </ul>	<ul> <li>The Bowmanville MTSA delineation was</li> </ul>
Consulting on	Avenue, that include a commercial plaza be	developed in consultation with the
behalf of	included in the MTSA boundary to allow for	Municipality of Clarington following the
Kaitlin Corp.,	future redevelopment opportunities.	rigorous process set out in the Envision
Bowmanville		Durham Urban System Discussion Paper.
AVG		The Inclusion, or not, or the plaza in the
013-001		MTSA delineation does not preclude future development opportunities.
Weston	<ul> <li>Request that the lands that lie northeast of</li> </ul>	<ul> <li>Comment noted.</li> </ul>
Consulting on	the proposed Bowmanville MTSA boundary	<ul> <li>The proposed PMTSA boundary was</li> </ul>
behalf of	be included in the MTSA to allow for higher	considered thoughtfully through a
Kaitlin Corp,	density uses to be contemplated on the	delineation exercise that involved the
Stevens	site. While outside of the 800 m radius, the	Municipality of Clarington and conforms to
Road,	subject lands are near the MTSA/GO	the Growth Plan. The northern boundary is
Bowmanville 014-001	Station and are logical and appropriate to	not proposed to be modified.
-	उपमृत्या ।।वृत्याचा वद्याचात्रे ।वाचि वद्	

Major Transit Station Areas Proposed Policy Directions Submissions Compendium

Submission		
Number and Name	Description of Submission	Regional staff response
	permissions. Higher forms of density, including townhouses, apartment typology and seniors' residence, present attractive options for redevelopment.	
MGP, on behalf of the NE Pickering Landowners	The provincial A Place to Grow Plan 2020 requires that Durham Region delineate the boundaries of MTSAs in a transit supportive manner that maximizes the size of the area.	The Envision Durham Growth Management Study and accompanying Land Needs Assessment, including the Housing Intensification Study will determine the
Group 015-001	and the number of potential transit users that are within walking distance of the station. Unlike other policy areas in this plan, it is not required, nor expected, that all development will be achieved in these areas by the time horizon of the plan (2051.) It is therefore required that the Region estimate the potential for growth in these areas to be achieved by 2051 as a key input into its Land Needs Assessment.  The Region must determine the realistic residential growth potential to 2051 that could occur in these areas in the context of a market-based demand analysis for housing in the Region.  Seek clarification on the method the Region will use to make this determination, and at	growth anticipated in Strategic Growth Areas by 2051. This work will be released in the fall of 2021.
	what point this will be determined through the rest of the Municipal Comprehensive Review process.	

# **Proposed Amendment**

Regional Official Plan Amendment 2021-003

### Amendment #\_\_\_ to the Durham Regional Official Plan

### **Purpose and Effect:**

The purpose of this Amendment is to establish a policy framework and delineations for Protected Major Transit Station Areas and the establishment of minimum density targets in the Durham Regional Official Plan.

This Amendment also provides a Regional policy framework to guide further implementation of Protected Major Transit Station Areas.

#### Location:

Lands generally surrounding existing and future higher order transit corridor stations and stops, and in particular, lands delineated around existing and future GO Stations as shown on Exhibits 1 and 2.

#### Basis:

### Planning Act R.S.O 1990

The Planning Act sets out Provincial interests and directions on many issues, including: the adequate provision and efficient use of transportation, the appropriate location of growth and development, and the promotion of development that is designed to support public transit and be oriented to pedestrians.

Section 16(16) of The Act further sets out enabling policies for Upper-tier municipalities to:

- protect and delineate the boundaries of existing and planned higher order transit
- stations or stops
- Set the minimum number of people and jobs per hectare for the planning areas
- Require the official plan of the applicable lower tier municipalities to include
- policies that authorize the use of land for building and structures that support
- minimum densities

This Amendment for Protected Major Transit Station Areas meets the requirements of Section 16(16) of the Planning Act to ensure certainty with respect to municipal objectives around leveraging transit investment by enabling transit supportive uses and

densities.

Section 17(36.1.4) of The Act outlines the Major Transit Station Area policies which are sheltered from appeal

- The identification of Major Transit Station Areas through Section 16(16) and any
- changes to those polices.
- The Region or lower-tier municipality's Official Plan policies pertaining to Protected Major Transit Station Areas.
  - Policies that identify the maximum densities and minimum or maximum heights of buildings or structures in Major Transit Station Areas.

Through the Region establishing Protected Major Transit Station Areas through Section 16(16), area municipalities will complete secondary planning exercises to establish policies pertaining to Major Transit Station Areas and policies which identify maximum densities and minimum or maximum heights of buildings or structures in Major Transit Station Areas.

A Place to Grow, 2019: Growth Plan for the Greater Golden Horseshoe and Amendment #1 2020

The Growth Plan 2019, Section 2.2.4

- Transit Corridors and Station Areas provides the

Provincial policy framework for Protected Major Transit Station Areas on priority transit corridors and outlines criteria to be met to delineate the boundaries of Major Transit Station Areas and establish minimum or alternative density targets. This amendment is also being undertaken as part of the Region's municipal comprehensive review under section 26 of the Planning Act.

The amendment to include Protected Major Transit Station Areas meets the requirements of Section 2.2.4 of the Growth Plan as well as achieves overall Growth Plan objectives related to planning a complete community that supports the intensification of existing built-up areas, more compact greenfield development, and better alignment between land use and transit planning.

The proposed amendment will delineate seven Protected Major Transit Station Areas on the GO East Rail line. The amendment also establishes a policy framework to facilitate implementation planning by directing the applicable area municipalities to undertake comprehensive land use planning to meet minimum requirements.

Through Envision Durham and the associated Growth Management Study, the Region

Attachment 2-2

undertook work in consultation with the City of Pickering, Town of Ajax, Town of Whitby, City of Oshawa and Municipality of Clarington to delineate the PMTSA boundaries, and set a minimum density of 150 people and jobs per hectare to support local planning contexts and Provincial policy requirements.

This Amendment conforms to the Durham Regional Official Plan, the Growth Plan for the Greater Golden Horseshoe and is consistent with the Provincial Policy Statement.

#### **Amendment:**

The Official Plan of The Regional Municipality of Durham is hereby amended as follows:

- Adding Policy language to certain sections and renumbering some sections of the Durham Regional Official Plan as per Table 1 attached hereto; and
- 2) Introduction of Schedule 'C5" to the Durham Regional Official Plan, as illustrated on Exhibits 1 and 2.

Table 1:

Item	Old Section Number	New Section Number	Details of Policy Amendment
1.		8.1.9	Add a new policy to read as follows:
			"To plan for <i>transit-oriented development</i> within walking distance of existing and planned rapid transit stations as focal points for active transportation and a compatible mix of higher density uses."
2.	Sub-heading (after policy 8.1.8)		Add the phrase "PROTECTED MAJOR TRANSIT STATION AREAS" after "CENTRES, CORRIDORS,"  The sub-heading will therefore read as follows:
			"CENTRES, CORRIDORS, PROTECTED MAJOR TRANSIT STATION AREAS AND WATERFRONT PLACES"
3.	8.1.9	8.1.10	<ul> <li>Add a comma after the phrase "Urban Growth Centres"</li> <li>Delete the word "and" between "Urban Growth Centres" and "Regional Centres"</li> <li>Add the phrase "and Protected Major Transit Station Areas" after "Regional Centres"</li> <li>Add the phrase "and intensification" after the phrase "urban development"</li> <li>The policy will therefore read as follows:</li> <li>"To recognize Urban Growth Centres, Regional Centres and Protected Major Transit Station Areas in Urban Areas as focal points of urban development and intensification in the Region."</li> </ul>
4.	8.1.10	8.1.11	
5.	8.1.11	8.1.12	<ul> <li>Add the word "Centres" and a comma after the word "Regional"</li> <li>Delete the word "and" between "Regional" and "Local Centres"</li> <li>Add the phrase "and Protected Major</li> </ul>

Item	Old Section	New	Details of Policy Amendment
	Number	Section Number	
_			Transit Station Areas" after "Local Centres"
			The policy will therefore read as follows:
			"To develop Urban Growth Centres, Regional Centres, Local Centres and Protected Major Transit Station Areas that are characterized by distinctive forms of art and architecture."
6.	8.1.12	8.1.13	
7.	8.1.13	8.1.14	
8.	8.1.14	8.1.15	Add a comma after the phrase "Regional Centres"
			<ul> <li>Add the phrase "Protected Major Transit Station Areas" after "Regional Centres"</li> </ul>
			The policy will therefore read as follows:
			"To link Urban Growth Centres, Regional Centres, Protected Major Transit Station Areas and
			Waterfront Places with supportive Corridors
			focused on <i>active transportation</i> and transit routes."
9.		8.1.16	Add a new policy to read as follows and renumber subsequent sections accordingly:
			"To build upon significant place-making
			opportunities within Protected Major Transit
			Station Areas, as focal points for high density,
			mixed-use, transit-oriented development and a
10.	8.1.15	8.1.17	pedestrian-oriented public realm."
11.	8.1.16	8.1.18	
12.	8.1.17	8.1.19	
13.	8.1.18	8.1.20	
14.	8.1.19	8.1.21	
15.	8.2.1 b)	0.1.21	Add a comma after "Centres"
13.	0.2.10)		<ul> <li>Add a confina after Centres</li> <li>Delete the word "and" between "Centres"</li> </ul>
			and "Corridors"
			Add the phrase "and Protected Major
			Transit Station Areas" after "Corridors"
			The subsection will therefore read as follows:

Item	Old Section Number	New Section Number	Details of Policy Amendment
			"a mixture of uses in appropriate locations, with particular consideration given to Centres, Corridors and Protected Major Transit Station Areas;"
16.	8.3.6		<ul> <li>Add comma after "Corridors"</li> <li>Add the phrase "and Protected Major Transit Station Areas" after "Corridors"</li> </ul>
			The policy will therefore read as follows:
			"Commercial uses shall be concentrated in locations that are supportive of the function of Regional and Local Centres and Corridors, and Protected Major Transit Station Areas, in accordance with the policies of this Plan."
17.	8.3.10 d)		Delete the phrase "forms and patterns"     after the phrase "policies to promote" and     replace with "transit-oriented development"
			The subsection will therefore read as follows:
10			"policies to promote transit-oriented development"
18.		8.3.10 e)	Add a new subsection to read as follows:
			"policies, designations and delineations for Protected Major Transit Station Areas."
19.	Sub-Section Header 8A		<ul> <li>Add a comma after the word "Corridors"</li> <li>Add phrase "Protected Major Transit Station Areas" after "Corridors"</li> </ul>
			The header will therefore read as follows:
			"Centres, Corridors, Protected Major Transit Station Areas and Waterfront Places"
20.		Sub- heading (after 8A.1.3)	Add a new sub-heading to read as follows:  "PROTECTED MAJOR TRANSIT STATION AREAS"

Item	Old Section Number	New Section Number	Details of Policy Amendment
21.		8A.1.4	Add a new policy to read as follows, and renumber subsequent sections accordingly:
			"Protected Major Transit Station Areas shall be developed as transit-oriented communities that support and foster innovation and entrepreneurship, and integrate mixed-use development throughout, anchored by a Commuter Station or Transportation Hub."
22.	8A.1.4	8A.1.5	
23.	8A.1.5	8A.1.6	
24.		Sub- heading (after	Add sub-heading to read as follows:
		8A.2.7)	"PROTECTED MAJOR TRANSIT STATION AREAS"
25.		8A.2.8	<ul> <li>Add new policy to read as follows and renumber subsequent sections accordingly:</li> <li>"Schedule 'A' identifies existing and future GO Stations along the Lakeshore East GO Rail line and the GO East Extension. Schedule 'C5' designates and delineates Protected Major Transit Station Areas at the following GO Station locations:</li> <li>a) Pickering;</li> </ul>
			b) Ajax; c) Whitby; d) Thornton's Corners; e) Central Oshawa; f) Courtice; and g) Bowmanville."
26.		8A.2.9	Add new policy to read as follows:  "Protected Major Transit Station Areas will be planned as focal points within their respective communities, providing active places and

Item	Old Section Number	New Section Number	Details of Policy Amendment
			streetscapes, with a wide range and mix of high- density transit-oriented uses, based on pedestrian oriented built form."
27.		8A.2.10	<ul> <li>Add new policy to read as follows:</li> <li>"Notwithstanding the land use designations in the vicinity of the existing and future GO Stations identified on Schedule 'A', the following land uses will be permitted within the delineated Protected Major Transit Station Areas:</li> <li>a) Higher density residential uses including mid-rise and high-rise apartments, stacked townhouses, and live-work units;</li> <li>b) Offices and major office;</li> <li>c) Hotels and convention centres;</li> <li>d) Compatible employment uses, institutional uses, educational facilities and post-secondary institutions;</li> <li>e) Places of worship within mixed-use buildings rather than in freestanding buildings;</li> <li>f) Commercial uses including retail, both convenience retail and small-scale retail</li> </ul>
20		00.044	uses, restaurants, personal and professional service shops, and day care uses;  g) Cultural, arts and entertainment uses; h) Recreational uses, amenities, and public art; i) Mixed use buildings that integrate community and commercial uses with upper-storey apartment and/or office uses to ensure amenities are provided in close proximity population and employment growth within MTSAs; j) Home occupations; k) Public uses including infrastructure, libraries, recreation/community centres, parks, urban squares, trails and conservation uses."
28.		8A.2.11	<ul> <li>Add new policy to read as follows:</li> </ul>

Item	Old Section Number	New Section Number	Details of Policy Amendment
			"The following land uses will be prohibited in Protected Major Transit Station Areas:
			<ul> <li>a) Automobile-oriented uses such as drive-through establishments, gasoline stations, service stations, and car washes; and</li> <li>b) Land extensive uses such as automobile dealerships with outdoor vehicle storage and display areas, warehouses and storage facilities."</li> </ul>
29.		8A.2.12	Add new policy to read as follows:
			"Development within Protected Major Transit Station Areas will offer convenient, direct, sheltered pedestrian access from high-density development sites to neighbouring Commuter Stations or Transportation Hubs, recognizing matters of accessibility for persons with disabilities, pedestrians, cyclists, and connections to a variety of transportation modes."
30.		8A.2.13	Add new policy to read as follows:
			"Protected Major Transit Station Areas shall be planned to accommodate a minimum density target of 150 people and jobs per <i>gross</i> hectare in accordance with the Growth Plan for the Greater Golden Horseshoe. In cases where a Protected Major Transit Station Area and an Urban Growth Centre or Regional Centre overlap, the higher density requirements shall apply."
31.		8A.2.14	Add new policy to read as follows:
			"The Region, in consultation with the area municipalities and Metrolinx may designate additional Protected Major Transit Station Areas coincident with planning for existing and future rapid transit facilities or stations."
32.		8A.2.15	Add new policy to read as follows:
			"Local road and private access spacing and access permissions to Regional arterial roads

Item	Old Section Number	New Section Number	Details of Policy Amendment
			within Protected Major Transit Station Areas will be addressed on a case-by-case basis to the satisfaction of the Region."
33.		8A.2.16	<ul> <li>Add new policy to read as follows:</li> <li>"The Province of Ontario has authorized the use of Inclusionary Zoning within Protected Major Transit Station Areas, to require the provision of affordable housing units within new developments. To support the application of Inclusionary Zoning:</li> <li>a) A Regional Assessment Report shall be completed which includes an analysis of demographics, income, housing supply, housing need and demand, current average market prices and rents and an analysis of potential impacts on the housing market; and</li> </ul>
			b) Area municipalities are encouraged to consider the application of Inclusionary Zoning in their respective Protected Major Transit Station Area through subsequent secondary planning and zoning bylaw amendment processes."
34.		8A.2.17	Add new policy to read as follows:  "Area municipal official plans shall include detailed policies, for each Protected Major Transit Station Area, which will:
			<ul> <li>a) Delineate Protected Major Transit Station Area boundaries and provide detailed land use designations within the boundary;</li> <li>b) Establish minimum density, population, employment and housing targets;</li> <li>c) Establish minimum job requirements for Protected Major Transit Station Areas;</li> <li>d) Enable alternative development standards</li> </ul>

Item	Old Section Number	New Section Number	Details of Policy Amendment
			to support transit-oriented development, including but not limited parking requirements which support the use of transit;  e) Support the creation of focal points by concentrating the highest densities in close proximity to Commuter Stations or Transportation Hubs;  f) Include policies or approaches to ensure that the heights and densities of buildings are appropriately scaled to ensure compatibility with neighbouring lower density residential areas;  g) Include policies to ensure that required transportation, servicing and other infrastructure is in place prior to, or coincident with new development;  h) Support the efficient use of land, including requirements for structured parking, and shared parking as part of new development;  i) Incorporate Urban Design Guidelines to guide the desired density, built form, building placement, access requirements and approaches for a pedestrian oriented public realm, that:
			<ul> <li>i. Provide appropriate transitions in building heights to surrounding areas and public spaces;</li> <li>ii. Direct that all development will be designed to be compact in form and pedestrian-oriented;</li> <li>iii. Require buildings to frame streets, with frequent pedestrian entrances;</li> <li>iv. Restrict vehicular access to private property from adjacent local roadways;</li> <li>v. Support the use of rear lanes to serve development loading, servicing and vehicular parking access requirements rather than</li> </ul>

Item	Old Section	New	Details of Policy Amendment
	Number	Section	
		Number	
			strictly along local public streets, where appropriate;
			vi. Require vehicular parking to be
			located below grade or located in a
			manner to minimize the visual
			impact on streets, parks, open
			spaces, pedestrian walkways and
			other land uses. With the exception
			of bus parking, surface parking will
			be minimized;
			vii. Incorporate the use of design
			elements to assist with orientation,
			including wayfinding and the use of
			gateways and entrance feature; and
			viii. Require that connections to the
			Commuter Stations or
			Transportation Hubs include pedestrian weather protection and
			station way-finding;
			Station way-infamig,
			j) Include policies that encourage place-
			making through policy approaches that:
			i. Ensure a well-defined public realm
			that provides active gathering
			spaces, pedestrian destinations and
			connections;
			ii. Support the establishment of
			integrated trails, parks and open
			space systems for various levels of
			use year-round;
			iii. Provide active streetscapes with
			sidewalks or multi-use paths on both
			sides of all roads, and related for
			pedestrian amenities; iv. Encourage streets and boulevards
			to be designed to allow for patios,
			sitting areas, while ensuring
			adequate space for pedestrians and
			streetscape plantings for shade and
			beautification;
			v. Encourage sustainable

Item	Old Section Number	New Section	Details of Policy Amendment
		Number	technologies, permeable pavers, low impact development techniques, and designs which support the use of renewable energy in the design of new development, the public realm and streetscapes.  k) Include sustainable transportation policies that:  i. Ensure that road designs support transit use, pedestrian travel, and cycling while accommodating automobile travel; ii. Support active transportation through safe, well-designed and direct connections between and amongst component uses and transit stations; iii. Include adequate and secure long-term and short-term bicycle parking and endof-trip facilities; and iv. Include below grade pedestrian connections, including knock-out panels where deemed appropriate, to facilitate a continuous pedestrian network
35.		8A.2.18	<ul> <li>between development sites."</li> <li>Add new policy to read as follows:</li> </ul>
			"The Region and the respective area municipality may require the coordination of development applications through measures such as Master Development Agreements or other similar approaches, to ensure an orderly, coordinated and phased approach to the provision of transportation, servicing and other infrastructure requirements are provided prior to or coincident with development."
36.		8A.2.19	Add new policy to read as follows:  "The Region and area municipalities may require cost-sharing agreements, front-ending agreements or other measures as appropriate to

Item	Old Section Number	New Section Number	Details of Policy Amendment
			ensure the timely delivery of infrastructure and the equitable distribution of development and infrastructure costs."
37.		8A.2.20	Add new policy to read as follows:  "In the event that development within a Protected Major Transit Station Area is proposed above a rail corridor, all appropriate technical studies must be undertaken to the satisfaction of the applicable railway authority, to ensure the following:
			a) existing and future capacity and safety of train operations in the rail corridor will not be compromised;
			b) flexibility for future expansion to rail operations and modifications and improvements to the track and signal system will not be reduced; and
			c) all environmental, safety and mitigation concerns associated with such development, including noise, vibration, air quality, parking, snow and ice accumulation, servicing, pedestrian access and vehicle access, and the capacity of the transportation system serving such development have been satisfactorily addressed to the satisfaction of the rail authority, the Region and the applicable area municipality."
38.	8A.2.8	8A.2.21	
39.	8A.2.9	8A.2.22	<ul> <li>Add a comma after "Regional Centres"</li> <li>Ass phrase "Protected Major Transit Station Areas" after the phrase "Regional Centres"</li> </ul>
			The policy will therefore read as follows:
			"Regional Corridors shall be planned and developed in accordance with Policy 8A.1.5 and

Item	Old Section	New	Details of Policy Amendment
	Number	Section Number	
			the relevant Policies of the underlying land-use designation, as higher density mixed-use areas, supporting higher order transit services and pedestrian oriented development. The Regional Corridors shall provide efficient transportation links to the Urban Growth Centres and Regional Centres, Protected Major Transit Station Areas, as well as other centres in adjacent municipalities. Portions of Regional Corridors with an underlying Living Area designation, which are identified as appropriate for higher density mixed-use development in area municipal official plans, shall support an overall, long-term density target of at least 60 residential units per <i>gross</i> hectare and a <i>floor space index</i> of 2.5. The built form should be a wide variety of building forms, generally mid-rise in height, with some higher buildings, as detailed
			in area municipal official plans."
40.	8A.2.10	8A.2.23	
41.	8A.2.11	8A.2.24	
42.	8A.2.12	8A.2.25	
43.	8A.2.13	8A.2.26	
44.	8A.2.14	8A.2.27	
45.	8A.2.14 f)	8A.2.27 f)	<ul> <li>Delete subsection "f) transit nodes" and renumber subsequent sections accordingly</li> </ul>
46.	8A.2.14 g)	8A.2.27 f)	<ul> <li>Add a comma after "Local Corridors"</li> <li>Add the phrase "Protected Major Transit Station Areas," after "Local Corridors"</li> <li>The policy will therefore read as follows:</li> <li>"policies to ensure and guide higher density development in Urban Growth Centres, Regional and Local Centres, Regional and Local Corridors,</li> </ul>
			Protected Major Transit Station Areas, and Waterfront Places, while protecting the integrity of historic downtowns, where applicable;"
47.	8A.2.14 h)	8A.2.14 g)	
48.	8A.2.14 i)	8A.2.14 h)	<ul> <li>Add a comma after "Corridors"</li> <li>Add the phrase "Protected Major Transit Station Areas," after "Local Corridors"</li> </ul>

Item	Old Section Number	New Section Number	Details of Policy Amendment
			The policy will therefore read as follows:  "policies for the phasing of development in Centres, Corridors, Protected Major Transit Station Areas, and Waterfront Places, to ensure the implementation of the higher density form and
			function targets of this Plan; and
49.	8A.2.14 j)	8A.2.14 i)	
50.	8A.2.15	8A.2.28	
51.	8A.2.16	8A.2.29	<ul> <li>Add a comma after "Regional Centres"</li> <li>Add the phrase "Protected Major Transit Station Areas," after "Regional Centre"</li> <li>Add a comma after "Regional Corridors"</li> <li>The policy will therefore read as follows:</li> <li>"In the preparation of area municipal zoning by-</li> </ul>
			laws, Councils of the area municipalities shall develop permissive zoning within Urban Growth Centres, Regional Centres, Protected Major Transit Station Areas, and along Regional Corridors, as an incentive to implement higher density, mixed-use development in these areas consistent with the intent of this Plan."
52.	11.3.19		<ul> <li>Delete the phrase "Policy 8A.2.2"</li> <li>Add the phrase "Policies 8A.2.8 through 8A.2.20" after the phrase "context in accordance with"</li> <li>Add the phrase "that are also identified as Protected Major Transit Station Areas," after "Commuter Stations"</li> <li>Delete the second paragraph in its entirety</li> </ul>
			The policy will therefore read as follows:  In support of existing and future transit services, development adjacent to a Transportation Hub, Commuter Station, Rapid Transit Spine and the High Frequency Transit Network designated on Schedule 'C' – Map 'C3', Transit Priority Network,

Item	Old Section Number	New Section Number	Details of Policy Amendment
			shall provide for:
			a) complementary higher density and mixed uses at an appropriate scale and context in accordance with Policies 8A.2.8 through 8A.2.20 for Transportation Hubs and Commuter Stations that are also identified as Protected Major Transit Station Areas, and Policy 8A.2.9, where a Rapid Transit Spine or the High Frequency Transit Network is within Regional Corridors;
			b) buildings oriented towards the street, to reduce walking distances to transit facilities;
			c) facilities which support non-auto modes including: drop off facilities, bus bays, bus loops, bus shelters, walkways, trails and other pedestrian and cycling facilities; and
			d) limited surface parking and the potential redevelopment of existing surface parking."
53.		14.10.4	Add a new policy as follows and renumber subsequent section accordingly:
			"The effect of new policies, implementing by-laws and projects within Protected Major Transit Station Areas will be monitored in consultation with the area municipalities, based on the following:
			<ul> <li>a) the amount, type and pace of development;</li> <li>b) the mix and density of land uses in the area;</li> <li>c) the re-use and demolition of existing</li> </ul>
			buildings, including heritage buildings;

Item	Old Section Number	New Section Number	Details of Policy Amendment
			d) the amount and type of employment; e) the overall population; f) the unit count and mix of housing types; g) the population to job ratio; and h) parking spaces, loading facilities, transit improvements and active transportation infrastructure."
54.	14.10.4	14.10.5	·
55.	15 A		Add Transit-Oriented Development (TOD) to Section 15A (Definitions)  Definition reads as follows:  "Transit-Oriented Development (TOD): is the clustering of high-density, compact development in proximity to transit infrastructure. The design of TOD places includes a mix of residential, community use, retail and other pedestrian amenities that support transit ridership, along with good quality active transportation connections."

### Schedules:

- Exhibit 1: Map 'C5a' Protected Major Transit Station Area delineations
- Exhibit 2: Map 'C5b' Protected Major Transit Station Area delineations

## Implementation:

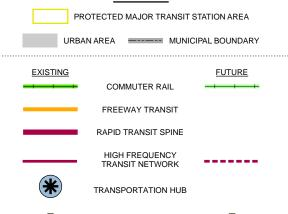
The provisions set forth in the Durham Regional Official Plan regarding the implementation of the Plan shall apply in regard to this Amendment.



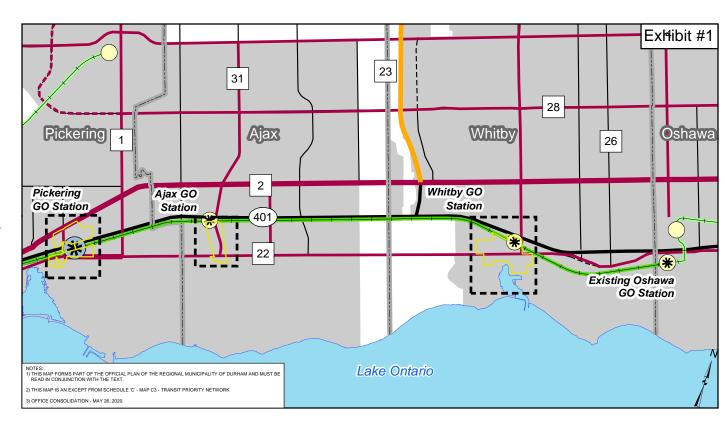
# OFFICIAL PLAN OF THE REGIONAL MUNICIPALITY OF DURHAM

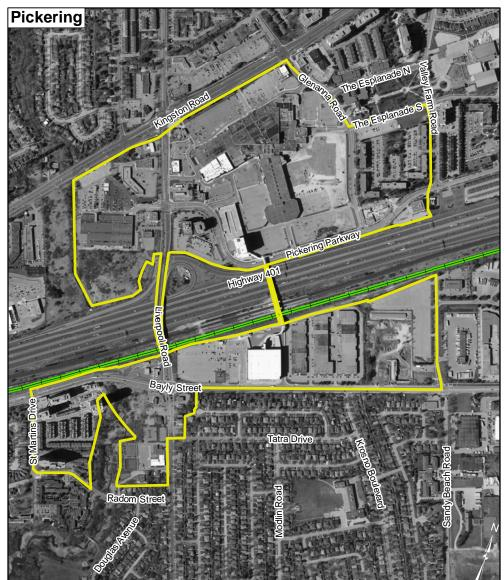
# SCHEDULE 'C' - MAP 'C5a' PROTECTED MAJOR TRANSIT STATION AREAS

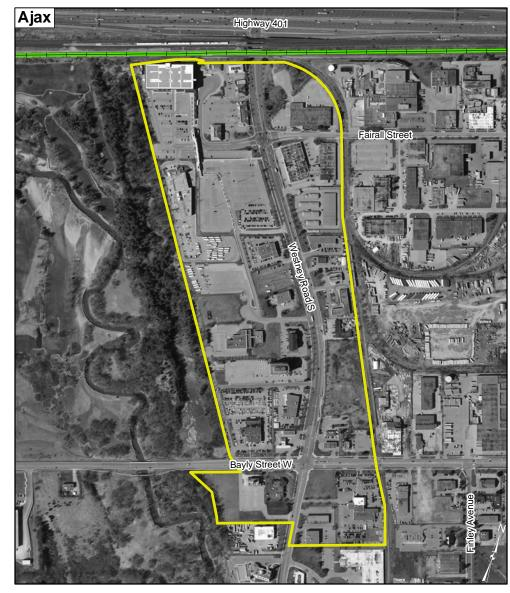
**LEGEND** 



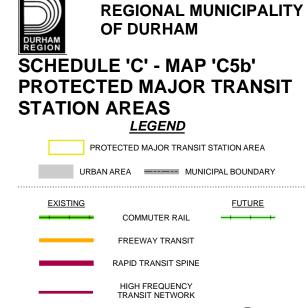
COMMUTER STATION







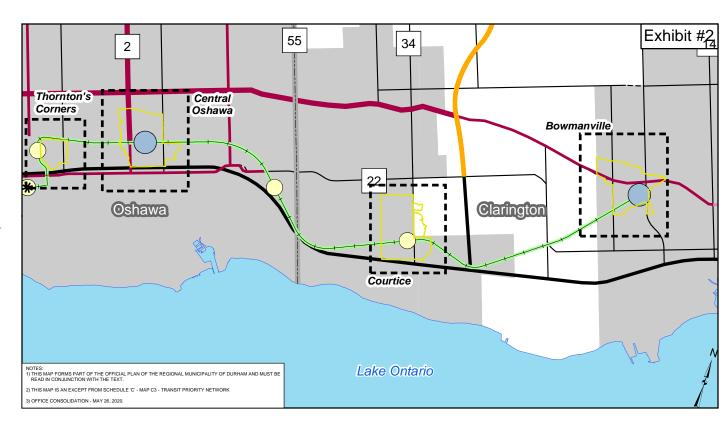


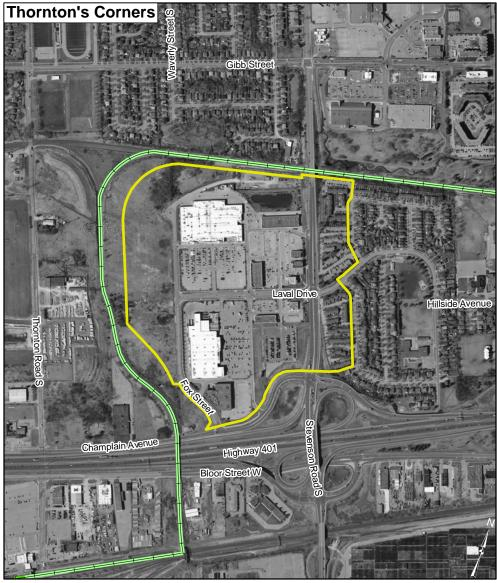


TRANSPORTATION HUB

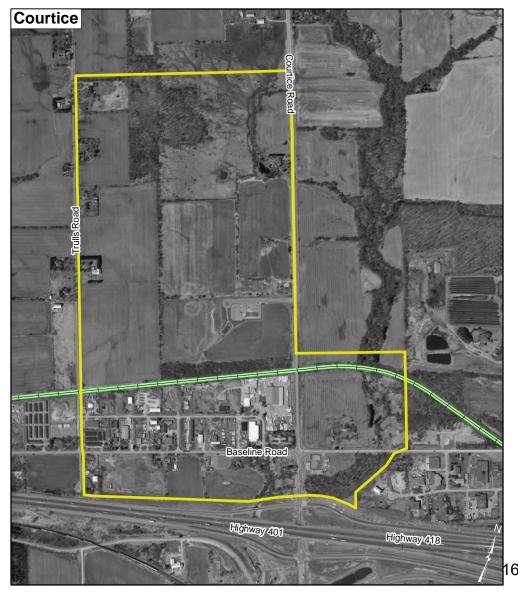
COMMUTER STATION

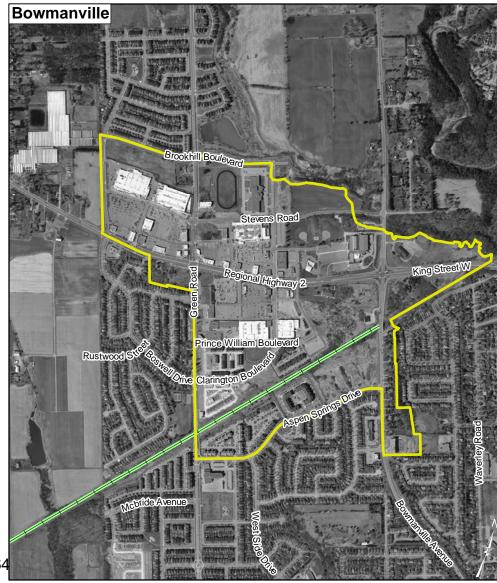
**OFFICIAL PLAN OF THE** 











# **Attachment #3**

# **Annotated Consolidation of ROPA 2021-003**

# **Protected Major Transit Station Areas**

# Section 8

# Urban System

8.1	<u>Goals</u>			
8.1.1	To establish an Urban System of distinct Urban Areas that are adaptable and able to evolve into <i>healthy and complete sustainable communities</i> that balance growth in population, with growth in employment.			
8.1.2	To create distinct Urban Areas that relate to each other within the Region.			
8.1.3	To provide diverse Urban Areas to meet the various needs of present and future residents of the Region.			
8.1.4	To develop people-oriented Urban Areas that create a sense of community, promote social interaction and are aesthetically pleasing.			
8.1.5	To provide compact, efficient and accessible Urban Areas comprised of mixed uses.			
8.1.6	To protect <i>key natural heritage</i> or <i>hydrologic features</i> and <i>functions</i> located within or outside of Urban Areas from the impacts of urbanization.			
8.1.7	To integrate nature into the urban fabric of the Region.			
8.1.8	To provide convenient access to fresh locally grown produce and other healthy food from sources such as farm markets, community gardens and grocery stores.			
8.1.9	To plan for <i>transit-oriented development</i> within walking distance of existing and planned rapid transit stations as focal points for active transportation and a compatible mix of higher density uses.			
	S, CORRIDORS, PROTECTED MAJOR TRANSIT STATION AREAS AND RONT PLACES			
8.1.9 8.1.10	To recognize Urban Growth Centres, and Regional Centres and Protected Major Transit Station Areas in Urban Areas as focal points of urban development and intensification in the Region.			
8.1.10 <b>8.1.11</b>	To create people-oriented places that are accessible by public transit and an extensive pedestrian network, including civic squares, parks and walkways.			

- 8.1.11
- **8.1.12** To develop Urban Growth Centres, Regional **Centres**, and Local Centres **and Protected Major Transit Station Areas** that are characterized by distinctive forms of art and architecture.
- 8.1.12
- **8.1.13** To develop Waterfront Places as focal points along the Lake Ontario waterfront.
- 8.1.13
- **8.1.14** To restore the historic integration of the shopping function with the other traditional functions, such as housing, employment, recreation, social activities and cultural facilities.
- 8.1.14
- **8.1.15** To link Urban Growth Centres, Regional Centres, **Protected Major Transit Station Areas** and Waterfront Places with supportive Corridors focused on *active transportation* and transit routes.
- 8.1.16 To build upon significant place-making opportunities within Protected Major Transit Station Areas, as focal points for high density, mixed-use, transit-oriented development and a pedestrian-oriented public realm.

#### LIVING AREAS

- 8.1.15
- **8.1.17** To establish suitable areas for the provision of a full range of housing which will be developed in a cost-effective and efficient manner.
- 8.1.16
- **8.1.18** To create and maintain an attractive living environment that is safe, energy efficient and in harmony with nature.

#### **EMPLOYMENT AREAS**

- 8.1.17
- **8.1.19** To establish Employment Areas that provide for the *development* of industries and businesses that require separation from sensitive land uses, and to efficiently guide their *development* to obtain the greatest benefit for the Region.
- 8.1.18
- **8.1.20** To increase industrial and high skilled job opportunities for the residents of the Region.

8.1.19

**8.1.21** To attract industries and businesses that will maximize and diversify the economic and employment opportunities in the Region.

## 8.2 <u>General Policies</u>

- 8.2.1 Urban Areas shall be planned and developed with regard for the principles of adaptability over time, sustainable *development*, harmony with nature and diversity and integration of structures and functions. In addition, the planning and *development* of Urban Areas shall be based on the following principles:
  - a) a more *compact urban form* which promotes transit-supportive Urban Areas and accommodates the population and employment forecasts in Policy 7.3.3;
  - a mixture of uses in appropriate locations, with particular consideration given to Centres, and Corridors and Protected Major Transit Station Areas;
  - c) intensification, with particular regard to Policies 4.3.2, 7.3.9 and 8B.2.4 d);
  - d) good urban design principles;
  - e) increased public transit usage;
  - f) linkages for pedestrians and cyclists which link communities internally and externally and to the public transit system;
  - g) a grid system of arterial roads, and collector roads, where necessary, to provide for a transit-supportive road pattern while recognizing environmental constraints; and
  - h) a Greenlands System that complements and enhances the Urban System.
- 8.2.2 Urban Areas shall be developed on the basis of full municipal services unless otherwise specified in this Plan.

#### 8.3 Policies

8.3.1 Urban Area boundaries are designated on Schedule 'A'. Components of the Urban System are designated on Schedule 'A' and primarily consist of Urban Growth Centres and Regional Centres and Corridors, Living Areas and Employment Areas which shall be integrated and supportive of each other. The boundaries of the Urban Areas and the components of the Urban System shall be determined in accordance with Section 15.

- 8.3.2 The *development* of the Seaton community and the preservation of the Duffins Rouge Agricultural Preserve shall be in conformity with the provisions of the Central Pickering Development Plan as identified in Policy 13.2.1, Specific Policy Area A (Pickering).
- 8.3.3 Regional Council shall initiate a streetscape improvement program in Urban Areas along Regional roads.
- 8.3.4 Notwithstanding Policy 8.2.2, Schedule 'A' designates areas within Urban Areas to be developed on:
  - a) private drilled wells and private sewage disposal systems;
  - b) private drilled wells and municipal sanitary sewerage facilities; and
  - c) municipal water systems and private sewage disposal systems.

If deemed desirable by Regional Council and the Council of the respective area municipality, such Areas may be developed in accordance with the intent of this Plan on full municipal services and the provisions of Policy 6.3.4. *Development* on private services shall be subject to the relevant provisions of Policies 9B.2.10, 9B.2.11 and 9B.2.12.

Prior to any *development* on partial or full private services, Regional Council shall investigate the feasibility of providing full municipal services through:

- i) additional capacity resulting from water supply or sanitary sewage plant expansions; or
- ii) servicing alternatives, such as communal systems.
- 8.3.5 Where urban *development* is designated in areas presently characterized by agricultural activities, Regional Council and the Council of the area municipality shall secure an orderly withdrawal of agricultural activities. In addition, an area municipal Council may place such areas in an agricultural or holding zone in the respective area municipal zoning by-laws.
- 8.3.6 Commercial uses shall be concentrated in locations that are supportive of the function of Regional and Local Centres and Corridors, **and Protected Major Transit Station Areas**, in accordance with the policies of this Plan.
- 8.3.7 Existing shopping centres shall be encouraged to redevelop with a full array of compatible uses, particularly residential uses, in accordance with any other relevant provisions of this Plan.
- 8.3.8 For the purposes of this Plan, Regional Interest in commercial planning shall be based upon the following:

- a) Any commercial proposal of 56,000 m² or larger, on an individual or cumulative basis; or
- b) Any commercial proposal that would have the potential to negatively impact the planned function of a Regional Centre.
- 8.3.9 Regional Council shall require the preparation of a retail impact study for any retail commercial *development* proposal that is of Regional interest, in accordance with Policy 8.3.8.

#### AREA MUNICIPAL OFFICIAL PLANS

- 8.3.10 In the preparation of area municipal official plans, Councils of the area municipalities shall ensure the inclusion of:
  - a) policies and designations to implement the intent of this Plan and the provisions of this Section, and particularly Policy 8.2.1;
  - b) a variety of mixed uses and *intensification*;
  - c) urban design guidelines and solutions; and
  - d) policies to promote *transit-oriented development* forms and patterns;
  - e) policies, designations and delineations for Protected Major Transit Station Areas.

#### Sub-Section 8A

# Centres, Corridors, **Protected Major Transit Station Areas** and Waterfront Places

### 8A.1 General Policies

#### **CENTRES**

- 8A.1.1 Centres shall be developed as the main concentration of commercial, residential, cultural and government functions in a well designed and intensive land use form, within Urban Areas.
- 8A.1.2 Centres shall be developed in accordance with the principles contained in Policy 8.2.1 and the following:
  - a) as the focal point of culture, art, entertainment and assembly through the provision of public squares, in addition to cultural facilities, parks and other public facilities;
  - b) on the basis of mixed uses and a grid system of roads and walkways;
  - c) urban design that favours pedestrian traffic and public transit with direct street pedestrian access to buildings, provision of potential transit, and parking areas sited at the rear or within buildings, wherever possible;
  - with prime consideration for the spatial distribution of structures, architectural treatment, and the preservation and enhancement of cultural heritage resources; and
  - e) with a balance of employment and residential growth and a variety of compact, higher density housing types to service all housing needs, including *affordable* housing and assisted housing.
- 8A.1.3 Generally the size of each Centre is based upon its function as described in Policy 8A.2.2, the population of the area it serves, and the accessibility to Centres of equal or larger scale. The expansion of any Centre shall not be permitted if it is likely to cause an undue economic decline in another centre. No single Centre shall include a concentration of the retail functions of a size that would preclude the *development* of another designated Centre of equal scale.

#### PROTECTED MAJOR TRANSIT STATION AREAS

8A.1.4 Protected Major Transit Station Areas shall be developed as transitoriented communities that support and foster innovation and

# entrepreneurship, and integrate mixed-use development throughout, anchored by a Commuter Station or Transportation Hub.

#### CORRIDORS

#### 8A.1.4

**8A.1.5** Corridors form the key connections between Centres and are considered the main arteries of the Region's urban structure. They provide for the movement of people and goods between the Centres to support their vitality.

#### 8A.1.5

- **8A.1.6** Corridors shall be developed in accordance with the principles contained in Policy 8.2.1 and the following:
  - a) promoting public transit ridership through well designed *development*, having a mix of uses at higher densities;
  - b) sensitive urban design that orients *development* to the corridor, complemented by the consolidation of access points;
  - c) maintaining and enhancing historical main streets by integrating new forms of *development* with existing *development*; and
  - d) preserving and enhancing cultural heritage resources.

### 8A.2 Policies

### **CENTRES**

- 8A.2.1 Urban Growth Centres and Regional Centres are designated on Schedule 'A'. The detailed boundaries of Urban Growth Centres and the Regional Centres shall be designated in area municipal official plans. Local centres, consisting of Urban Centres, Community Centres and Neighbourhood Centres, may be designated in area municipal official plans, within the Living Areas in accordance with the provisions of this Plan.
- 8A.2.2 Centres shall be classified in a hierarchy of form and function as follows:
  - a) Urban Growth Centres:
    - i) downtown Oshawa and downtown Pickering are recognized as Urban Growth Centres in accordance with the Growth Plan for the Greater Golden Horseshoe, and shall function as the dominant Centres within the Region;
    - ii) shall be planned as focal areas for institutional, region-wide public services, *major office*, commercial (which may include *major retail*), recreational, cultural, entertainment and residential

- uses, serving as major employment centres supporting higher order transit services;
- shall be planned to accommodate a minimum density target of 200 persons and jobs combined per *gross* hectare and a *floor* space index of 3.0. The built form for the Urban Growth Centres should be a mix of predominantly high-rise development, with some mid-rise, as determined by area municipalities.

### b) Regional Centres:

- i) shall be planned and developed in accordance with Policy 8A.1.2 as the main concentrations of urban activities, but generally at a smaller scale than Urban Growth Centres, providing a fully integrated array of institutional, commercial, major retail, residential, recreational, cultural, entertainment and major office uses. Generally, Regional Centres shall function as places of symbolic and physical interest for the residents, and shall provide identity to the area municipalities within which they are located:
- ii) shall support an overall, long-term density target of at least 75 residential units per *gross* hectare and a *floor space index* of 2.5, within the Lake Ontario Shoreline Urban Areas. The built form should be an appropriate mix of high-rise and mid-rise development, as determined by area municipalities; and
- iii) shall support an overall, long-term density target of at least 15 residential units per *gross* hectare in Beaverton, Cannington, Sunderland, Uxbridge and Port Perry.
- c) Local Centres designated in area municipal official plans shall be planned and developed in accordance with the following:
  - i) Urban Centres shall be planned and developed similar to, but generally smaller in scale than, the Regional Centres in order to serve large segments of Urban Areas through the provision of uses which complement those offered within the Regional Centres. Urban Centres shall support an overall, long-term density target of at least 30 residential units per *gross* hectare and a *floor space index* of 2.0. The built form should be a wide variety, generally mid-rise in height, with some lower and higher buildings, as determined by area municipalities;
  - ii) Community Centres shall be planned and developed similar to, but generally smaller in scale than, the Urban Centres and shall serve small segments of Urban Areas through the provision of uses which complement those offered within the Urban Centres; and

- iii) Neighbourhood Centres shall be planned and developed similar to, but generally smaller in scale than, the Community Centres and shall serve the day-to-day needs of the residents of the surrounding neighbourhood.
- 8A.2.3 Urban Growth Centres and Regional Centres shall be the primary and priority locations for public investment, including public buildings and community facilities and services.
- 8A.2.4 Area municipal official plans shall include detailed policies, or a Secondary Plan, for the *development* of any new Regional Centre, addressing:
  - a) guidelines for the integration of local transit services with the road network;
  - b) urban design guidelines to promote transit supportive land uses;
  - c) design standards to promote pedestrian-oriented *development* and transit friendly facilities; and
  - d) *intensification* and mixed-use objectives of this Plan.
- 8A.2.5 Prior to the consideration of an amendment to this Plan for the purpose of designating a new Regional Centre, Regional Council shall select and retain, at the expense of the proponent, a qualified consultant to prepare a retail impact study to ensure that the proposal does not unduly affect the planned function and viability of any designated Regional Centre on Schedule 'A', or any Local Centre designated within area municipal official plans.
- 8A.2.6 Prior to the consideration of the expansion of an existing Regional Centre, as detailed in an area municipal official plan, it shall be determined if there is a Regional Interest in accordance with Policy 8.3.8. Where there is a Regional Interest, a retail impact study shall be required to justify such expansion, and ensure that the proposal does not unduly affect the planned function and viability of any other Centre.
- 8A.2.7 Prior to the designation of a new Local Centre in an area municipal official plan or the expansion of an existing Local Centre, the Council of the area municipality shall determine if there is a Regional Interest in accordance with Policy 8.3.9. Where there is a Regional Interest, a retail impact study shall be required to justify such designation or expansion and ensure that the proposal does not unduly affect the planned function and viability of any other Centre.

#### PROTECTED MAJOR TRANSIT STATION AREAS

8A.2.8 Schedule 'A' identifies existing and future GO Stations along the Lakeshore East GO Rail line and the GO East Extension. Schedule 'C5'

designates and delineates Protected Major Transit Station Areas at the following GO Station locations:

- a) Pickering;
- b) Ajax;
- c) Whitby;
- d) Thornton's Corners;
- e) Central Oshawa;
- f) Courtice; and
- g) Bowmanville.
- 8A.2.9 Protected Major Transit Station Areas will be planned as focal points within their respective communities, providing active places and streetscapes, with a wide range and mix of high-density transit-oriented uses, based on pedestrian oriented built form.
- 8A.2.10 Notwithstanding the land use designations in the vicinity of existing and future GO Stations identified on Schedule 'A', the following land uses will be permitted within the delineated Protected Major Transit Station Areas:
  - a) Higher density residential uses including mid-rise and high-rise apartments, stacked townhouses, and live-work units;
  - b) Offices and major office;
  - c) Hotels and convention centres;
  - d) Compatible employment uses, institutional uses, educational facilities and post-secondary institutions;
  - e) Places of worship within mixed-use buildings rather than in freestanding buildings;
  - f) Commercial uses including retail, both convenience retail and small-scale retail uses, restaurants, personal and professional service shops, and day care uses;
  - g) Cultural, arts and entertainment uses;
  - h) Recreational uses, amenities, and public art;

- i) Mixed use buildings that integrate community and commercial uses with upper-storey apartment and/or office uses to ensure amenities are provided in close proximity population and employment growth within MTSAs;
- j) Home occupations;
- k) Public uses including infrastructure, libraries, recreation/community centres, parks, urban squares, trails and conservation uses.
- 8A.2.11 The following land uses will be prohibited in Protected Major Transit Station Areas:
  - a) Automobile-oriented uses such as drive-through establishments, gasoline stations, service stations, and car washes; and
  - b) Land extensive uses such as automobile dealerships with outdoor vehicle storage and display areas, warehouses and storage facilities.
- 8A.2.12 Development within Protected Major Transit Station Areas will offer convenient, direct, sheltered pedestrian access from high-density development sites to neighbouring Commuter Stations or Transportation Hubs, recognizing matters of accessibility for persons with disabilities, pedestrians, cyclists, and connections to a variety of transportation modes.
- 8A.2.13 Protected Major Transit Station Areas shall be planned to accommodate a minimum density target of 150 people and jobs per *gross* hectare in accordance with the Growth Plan for the Greater Golden Horseshoe. In cases where a Protected Major Transit Station Area and an Urban Growth Centre or Regional Centre overlap, the higher density requirements shall apply.
- 8A.2.14 The Region, in consultation with the area municipalities and Metrolinx may designate additional Protected Major Transit Station Areas coincident with planning for existing and future rapid transit facilities or stations.
- 8A.2.15 Local road and private access spacing and access permissions to Regional arterial roads within Protected Major Transit Station Areas will be addressed on a case-by-case basis to the satisfaction of the Region.
- 8A.2.16 The Province of Ontario has authorized the use of Inclusionary Zoning within Protected Major Transit Station Areas, to require the provision of affordable housing units within new developments. To support the application of Inclusionary Zoning:

- a) A Regional Assessment Report shall be completed which includes an analysis of demographics, income, housing supply, housing need and demand, current average market prices and rents and an analysis of potential impacts on the housing market; and
- b) Area municipalities are encouraged to consider the application of Inclusionary Zoning in their respective Protected Major Transit Station Area through subsequent secondary planning and zoning bylaw amendment processes.
- 8A.2.17 Area municipal official plans shall include detailed policies, for each Protected Major Transit Station Area, which will:
  - a) Delineate Protected Major Transit Station Area boundaries and provide detailed land use designations within the boundary;
  - b) Establish minimum density, population, employment and housing targets;
  - c) Establish minimum job requirements for Protected Major Transit Station Areas;
  - d) Enable alternative development standards to support transitoriented development, including but not limited parking requirements which support the use of transit;
  - e) Support the creation of focal points by concentrating the highest densities in close proximity to Commuter Stations or Transportation Hubs;
  - f) Include policies or approaches to ensure that the heights and densities of buildings are appropriately scaled to ensure compatibility with neighbouring lower density residential areas;
  - g) Include policies to ensure that required transportation, servicing and other infrastructure is in place prior to, or coincident with new development;
  - h) Support the efficient use of land, including requirements for structured parking, and shared parking as part of new development;
  - i) Incorporate Urban Design Guidelines to guide the desired density, built form, building placement, access requirements and approaches for a pedestrian-oriented public realm, that:
    - i. Provide appropriate transitions in building heights to surrounding areas and public spaces;

- ii. Direct that all development will be designed to be compact in form and pedestrian-oriented;
- iii. Require buildings to frame streets, with frequent pedestrian entrances;
- iv. Restrict vehicular access to private property from adjacent local roadways;
- v. Support the use of rear lanes to serve development loading, servicing and vehicular parking access requirements rather than strictly along local public streets, where appropriate;
- vi. Require vehicular parking to be located below grade or located in a manner to minimize the visual impact on streets, parks, open spaces, pedestrian walkways and other land uses. With the exception of bus parking, surface parking will be minimized;
- vii. Incorporate the use of design elements to assist with orientation, including wayfinding and the use of gateways and entrance feature; and
- viii. Require that connections to the Commuter Stations or Transportation Hubs include pedestrian weather protection and station way-finding;
- j) Include policies that encourage place-making through policy approaches that:
  - i. Ensure a well-defined public realm that provides active gathering spaces, pedestrian destinations and connections;
  - ii. Support the establishment of integrated trails, parks and open space systems for various levels of use year-round;
  - iii. Provide active streetscapes with sidewalks or multi-use paths on both sides of all roads, and related for pedestrian amenities;
  - iv. Encourage streets and boulevards to be designed to allow for patios, sitting areas, while ensuring adequate space for pedestrians and streetscape plantings for shade and beautification;
  - v. Encourage sustainable technologies, permeable pavers, low impact development techniques, and designs which support

the use of renewable energy in the design of new development, the public realm and streetscapes.

- k) Include sustainable transportation policies that:
  - i. Ensure that road designs support transit use, pedestrian travel, and cycling while accommodating automobile travel;
  - Support active transportation through safe, well-designed and direct connections between and amongst component uses and transit stations;
  - iii. Include adequate and secure long-term and short-term bicycle parking and end-of-trip facilities; and
  - iv. Include below grade pedestrian connections, including knockout panels where deemed appropriate, to facilitate a continuous pedestrian network between development sites.
- 8A.2.18 The Region and the respective area municipality may require the coordination of development applications through measures such as Master Development Agreements or other similar approaches, to ensure an orderly, coordinated and phased approach to the provision of transportation, servicing and other infrastructure requirements are provided prior to or coincident with development.
- 8A.2.19 The Region and area municipalities may require cost-sharing agreements, front-ending agreements or other measures as appropriate to ensure the timely delivery of infrastructure and the equitable distribution of development and infrastructure costs.
- 8A.2.20 In the event that development within a Protected Major Transit Station Area is proposed above a rail corridor, all appropriate technical studies must be undertaken to the satisfaction of the applicable railway authority, to ensure the following:
  - a) existing and future capacity and safety of train operations in the rail corridor will not be compromised;
  - b) flexibility for future expansion to rail operations and modifications and improvements to the track and signal system will not be reduced; and
  - c) all environmental, safety and mitigation concerns associated with such development, including noise, vibration, air quality, parking, snow and ice accumulation, servicing, pedestrian access and vehicle access, and the capacity of the transportation system serving such development have been satisfactorily addressed to

# the satisfaction of the rail authority, the Region and the applicable area municipality.

#### CORRIDORS

8A.2.8

**8A.2.21** Regional Corridors are designated as an overlay of the underlying land-use designation on Schedule 'A', Regional Structure. Local Corridors may be designated in area municipal official plans, in accordance with the provisions of this Plan.

8A.2.9

8A.2.22 Regional Corridors shall be planned and developed in accordance with Policy 8A.1.5 and the relevant Policies of the underlying land-use designation, as higher density mixed-use areas, supporting higher order transit services and pedestrian oriented development. The Regional Corridors shall provide efficient transportation links to the Urban Growth Centres and Regional Centres, Protected Major Transit Station Areas, as well as other centres in adjacent municipalities. Portions of Regional Corridors with an underlying Living Area designation, which are identified as appropriate for higher density mixed-use development in area municipal official plans, shall support an overall, long-term density target of at least 60 residential units per gross hectare and a floor space index of 2.5. The built form should be a wide variety of building forms, generally mid-rise in height, with some higher buildings, as detailed in area municipal official plans.

8A.2.10

8A.2.23 Local Corridors shall be planned and developed in accordance with Policy 8A.1.5 as mixed-use areas, with appropriate densities to support frequent transit service. The Local Corridors shall provide efficient transportation links to the Urban Growth Centres and Regional Centres and/or Local Centres within Urban Areas. Portions of Local Corridors with an underlying Living Area designation, which are identified as appropriate for mixed-use development shall support an overall, long-term density target of at least 30 residential units per *gross* hectare and a *floor space index* of 2.0. The built form should be a wide variety of building forms with mid-rise predominating, as detailed in area municipal official plans.

#### WATERFRONT PLACES

8A.2.11

- **8A.2.24** Schedule 'A' designates Waterfront Places along the Lake Ontario waterfront at the following locations:
  - a) Frenchman's Bay;
  - b) Whitby Harbour;

- c) Oshawa Harbour;
- d) Port Darlington; and
- e) Port of Newcastle.

#### 8A 2 12

**8A.2.25** Waterfront Places shall be developed as focal points along the Lake Ontario waterfront having a mix of uses, integrated with the Greenlands System. Uses may include residential, commercial, marina, recreational, tourist, and cultural and community facilities. The scale of *development* shall be based on and reflect the characteristics of each Waterfront Place. Where appropriate Waterfront Places shall be planned to support an overall, long-term density target of at least 60 residential units per *gross* hectare and a *floor space index* of 2.0. The built form should vary, and be developed in a manner that is sensitive to the interface with the natural environment, as detailed in area municipal official plans.

#### 8A.2.13

- **8A.2.26** The area municipalities, in consultation with the Region and other agencies having jurisdiction shall prepare plans to detail the boundaries and land uses of Waterfront Places in their respective official plans. These plans should:
  - a) consider environmental constraints and opportunities;
  - b) maximize access to Waterfront Places by a variety of transportation modes, such as roads, public transit, water, and trails;
  - c) emphasize the unique landscape features and heritage resources of each Waterfront Place to strengthen community identity;
  - d) consider opportunities to develop east-west natural corridors to link Waterfront Places and natural areas along the waterfront, and to develop north-south corridors along creek valley systems;
  - consider opportunities to increase public access to lands because of their ecological, cultural or recreational value through acquisition or other means; and
  - f) assess how new growth will affect the natural environment and where possible enhance the function of Coastal Wetlands and other natural heritage features.

#### AREA MUNICIPAL OFFICIAL PLANS

#### 8A.2.14

**8A.2.27** In the preparation of area municipal official plans, the area municipalities shall include the following:

- a) policies and designations to implement the intent of this Plan and provisions of this Section, particularly Policies 7.3.9, 8A.1.2, 8A.1.5 and 8A.2.12, 8A.2.16, 8A.2.17, 8A.2.18;
- b) boundaries, as well as land use designations, of all Centres, Protected Major Transit Station Areas, and Waterfront Places;
- c) a network of walkways, civic squares and parks;
- d) requirements for the preparation of traffic access studies;
- e) policies to ensure the *development* of higher densities;
- f) transit nodes;
- f) policies to ensure and guide higher density development in Urban Growth Centres, Regional and Local Centres, Regional and Local Corridors, Protected Major Transit Station Areas, and Waterfront Places, while protecting the integrity of historic downtowns, where applicable;
- policies to ensure that generally, new *development* along Corridors shall either front or flank the roadway. Reverse lotting along Corridors should only be permitted where other design solutions are not feasible. The approach for designating the extent or detailed delineation of corridors shall be determined by the area municipality;
- h) policies for the phasing of development in Centres, Corridors,
   Protected Major Transit Station Areas, and Waterfront Places, to ensure the implementation of the higher density form and function targets of this Plan; and
- j)

   i) policies to encourage higher density uses permitted in accordance with Section 8C, along Regional Corridors with an underlying Employment Areas designation.

#### 8A 2 15

**8A.2.28** Notwithstanding any provisions of this Plan to the contrary, area municipalities may recognize special purpose commercial areas and may include specific provisions in area municipal official plans and zoning by-laws to distinguish the function of these areas.

#### AREA MUNICIPAL ZONING BY-LAWS

# 8A.2.16

8A.2.29 In the preparation of area municipal zoning by-laws, Councils of the area municipalities shall develop permissive zoning within Urban Growth Centres, Regional Centres, **Protected Major Transit Station Areas** and along Regional Corridors, as an incentive to implement higher density, mixed-use development in these areas consistent with the intent of this Plan.

# **Transportation System**

# 11.1 <u>Goals</u>

- 11.1.1 To provide a Transportation System that is integrated, safe, efficient and reliable for all users and modes.
- 11.1.2 To offer a variety of mobility choices for all Durham residents.
- 11.1.3 To develop a Transportation System that supports the retention of existing businesses and attraction of new investment and economic activity.
- 11.1.4 To support sustainable transportation initiatives that respect natural, social and cultural environments.

# 11.2 General Policies

- 11.2.1 Regional Council supports the planning, design and operation of a fully integrated Regional Transportation System, composed of Road, Transit Priority and Strategic Goods Movement networks.
- 11.2.2 The development of the Region shall be based on the historic grid system of roads to support the desirable urban form, to facilitate the movement of goods and people, and the development of an effective system of public transit.
- 11.2.3 Freeway, highway and arterial road corridors shall be protected from uses which may jeopardize the implementation of such corridors.
- 11.2.4 Priority shall be given to the optimization of existing transportation infrastructure before adding new infrastructure.
- 11.2.5 New technologies and practices are supported that improve urban travel conditions and help protect the environment, such as Intelligent Transportation Systems, Transportation Demand Management and Employee Trip Reduction programs.
- 11.2.6 A Transportation Master Plan (TMP) which identifies policies, programs and infrastructure improvements required to address Durham's transportation needs, shall be adopted and maintained.

## 11.3 Policies

#### ROAD NETWORK AND DESIGN

- 11.3.1 This Plan provides for the protection and development of an integrated hierarchy of roads comprised of freeways, arterial, collector and local roads. Schedule 'C' Maps 'C1' and 'C2', Road Network, designate freeways, Type A, Type B and Type C arterial roads within the Region, without regard to present or future jurisdiction. Area municipal official plans shall designate the grid network of collector roads. This Plan does not imply that Regional Council will assume the authority of roads shown on Schedule 'C' Maps 'C1' and 'C2' which are not under the jurisdiction of the Region.
- 11.3.2 The alignments of freeways and arterial roads designated on Schedule 'C' Maps 'C1' and 'C2', Road Network are approximate. The design and construction of these roads shall take place after more detailed planning and engineering studies have been carried out. These studies shall identify community and environmental impacts, and shall identify measures to be undertaken to mitigate any such impacts. Any change to the alignment of the designated freeways and arterial roads that is in keeping with the goals and intent of this Plan shall not require an amendment to this Plan.
- 11.3.3 Subject to site-specific conditions and accepted planning, urban design and traffic engineering principles, Type A, Type B and Type C arterial roads shall be designed in accordance with Schedule 'E' Table 'E7', Arterial Road Criteria.
- 11.3.4 In the consideration of *development* applications abutting arterial roads identified on Schedule 'C' Maps 'C1' and 'C2', Road Network, Regional Council shall require that lands be dedicated for road widenings. The dedication of land shall take into account the following:
  - a) the extent of the right-of-way that may be required in accordance with Policy 11.3.3;
  - b) road widenings being taken equally on either side of the centre line of existing roads. However, unequal widenings may be required where factors, such as topography, grade separation, channelization or existing *development*, make the taking of equal widenings impractical;
  - c) the need to provide acceleration and deceleration lanes, left-turn storage lanes, medians, traffic signals or other traffic control devices, roundabouts, sight triangles at intersections, including intersections of an arterial road and a railway line, railway grade separations and freeway interchanges. The extent of the widening shall be based on the specific characteristics of the intersection and shall be determined in accordance with accepted traffic engineering design criteria; and
  - d) the need to provide bicycle lanes and/or bus lanes.

- 11.3.5 The design of arterial roads shall consider adequate channelization at intersections to facilitate transit and commercial vehicle turning movements, the provision of bus bays and lanes, and other transit-oriented improvements.
- 11.3.6 Regional Council shall prepare an implementation plan for all components of the Transportation System, which shall be reviewed annually, to define priorities and assess financial implications.
- 11.3.7 The Region recognizes the importance of the Provincial freeway system, including Highways 401, 404, 407, 412, 418 and 115, in fostering continued economic development and reducing the Transportation System capacity deficiencies at the western limit of the Region. To improve the Provincial freeway and highway network, Regional Council supports the accelerated implementation of:
  - a) the extension of Highway 407 to Highway 35/115, including the Highway 418 freeway connection to Highway 401 and planned transitway on Highways 407, 412 and 418;
  - b) the expansion of Highway 401, including the construction of new or improved interchanges;
  - c) the extension of Highway 404 and the related widening of Highways 12 and 48; and
  - d) improvements to Highways 7, 7A, 7/12, 35 and 35/115; and
  - e) modifications to the alignment of the Highway 7/12 intersection at Thickson Road, subject to further study by the Town of Whitby and Ministry of Transportation, that may be updated without amendment to this plan.

Although, Provincial Highways are shown on Schedule 'C' – Maps 'C1' and 'C2', Road Network, these highways are under the jurisdiction of the Ministry of Transportation, which has sole responsibility for such matters as standards, design criteria and widening requirements.

- The Region of Durham encourages the Ministry of Transportation to construct the Highway 407 interchanges at Westney Road, Salem Road and Thornton Road, Highway 412 interchange at Rossland Road, and complete the Highway 401/Lake Ridge Road interchange, which were approved in the Highway 407 East Environmental Assessment study but deferred from initial construction.
- 11.3.9 The Region of Durham shall formally request and encourage the implementation of environmental design standards for Highways 407, 412 and 418, including the provision of treed and landscaped buffer strips within the right-of-way along each side of the highway and within the interchanges.

- 11.3.10 Regional Council recognizes the importance of providing a north/south arterial road connection between Highway 401 and Highway 407 in the City of Toronto and the City of Markham to supplement the grid network of freeways throughout the Greater Toronto and Hamilton Area. Furthermore, Council shall oppose any decision, *development* proposal or other action which seriously compromises the ability to protect and implement such a facility.
- 11.3.11 Regional Council encourages the Provincial Government to take a leadership role in facilitating inter-regional transportation improvements, such as the Markham By-pass Morningside Avenue Extension and the widening of Steeles Avenue, and partner in their implementation.
- 11.3.12 Regional Council, encourages the Ministry of Transportation, to investigate the ultimate role of Highway 35/115 between Highway 401 and Highway 407, including its possible development as a Provincial freeway facility.
- 11.3.13 Regional Council recognizes the need to improve east-west transportation linkages at the west Durham boundary and will continue to explore opportunities with the affected jurisdictions to enhance inter-Regional connections between the Region and the municipalities to the west. Although policies regarding the Rouge National Urban Park preclude additional inter-Regional arterial road connections south of Steeles Avenue. Regional Council will protect for the existing connections. Additionally, Regional Council will protect for the realigned Whitevale Road in Pickering to 14<sup>th</sup> Avenue in the Region of York and shall work with the affected municipalities to ensure that the proposed road connection is implemented.
- 11.3.14 To protect the integrity of hamlets and historic downtowns from excessive through traffic, a by-pass may provide a feasible solution. Prior to designating new by-passes of arterial roads within this Plan, a By-pass Study will be undertaken in consultation with affected stakeholders to examine:
  - a) the need for the by-pass;
  - b) alternatives to the by-pass;
  - c) the transportation, land use, environmental, socio-economic and cultural heritage impacts associated with each alternative, including the status quo;
  - d) a vision, and design considerations for the preferred alternative;
  - e) a detailed cost-benefit analysis for the preferred alternative; and
  - f) an implementation plan.
- 11.3.15 The Region recognizes the need to improve east-west transportation linkages south of Highway 401. The Region also recognizes the importance of Waterfront Areas as "people places", and providing public access to the waterfront and open spaces. As such, the potential for an east-west connection between South Blair Street and Thickson Road, south of Victoria

Street in the Town of Whitby, will be considered in conjunction with any proposal to redevelop the existing uses in the Employment Area north of Ronald C. Deeth Park.

#### TRANSPORTATION DEMAND MANAGEMENT

- 11.3.16 This Plan supports the development of a comprehensive Transportation Demand Management (TDM) program as part of an effort to reduce single occupant vehicle dependency, by promoting alternative modes of transportation such as transit, carpooling, cycling and walking, and alternative work arrangements such as staggered work hours and telecommuting to reduce peak period travel.
- 11.3.17 Employers are encouraged to promote programs to reduce automobile usage as a means of addressing energy consumption and air pollution. Such trip reduction programs may include:
  - a) the provision of transit passes;
  - b) ridesharing and van pooling programs to increase vehicle occupancies;
  - c) the provision of incentives in parking lots and supporting parking management strategies to encourage the use of high occupancy vehicles, such as designated carpool spaces;
  - d) consideration for alternative work hours and telecommuting; and
  - e) the provision of facilities to encourage the use of bicycles.

# TRANSIT PRIORITY NETWORK

- 11.3.18 This Plan supports the planning, design and operation of an integrated and coordinated Transit Priority Network, as designated on Schedule 'C' Map 'C3', Transit Priority Network. The Transit Priority Network, which provides inter-regional and inter-municipal service, is comprised of the following elements:
  - a) "Rapid Transit Spine" that is planned to provide dedicated transit lanes in most arterial road sections, and intersect with local transit services;
  - b) "High Frequency Transit Network" that consists of buses in planned High Occupancy Vehicle (HOV) lanes, or buses or in mixed traffic, with transit signal priority at major intersections and other measures to ensure fast and reliable transit service. Planned HOV lanes may be converted to dedicated bus lanes as growth in ridership warrants;
  - c) "Other Transit Connection" that facilitate longer-distance trips, providing direct links to Transportation Hubs and Commuter Stations from smaller urban and rural areas;

- d) "Commuter Rail" service that carries passengers at high rates of speed over longer distances and link to Transportation Hubs and Commuter Stations, providing transfer points to other transit services and transportation modes;
- e) "Protect for Future Commuter Rail" corridors that identify future connections on existing rail corridors beyond 2031;
- f) "Transportation Hubs" that are major travel destinations and facilitate transfers between different modes of travel or between transit services; and
- g) "Freeway Transit" services that facilitate long-distance inter-regional and inter-municipal transit trips within the Highway 407, 412 and 418 right-of-way. The designation of Freeway Transit supports the implementation of frequent bus service, with dedicated commuter parking lots and transit terminals at interchanges, which is planned to evolve to a dedicated transitway facility beside the freeway in the long-term.
- 11.3.19 In support of existing and future transit services, *development* adjacent to a Transportation Hub, Commuter Station, Rapid Transit Spine and the High Frequency Transit Network designated on Schedule 'C' Map 'C3', Transit Priority Network, shall provide for:
  - a) complementary higher density and mixed uses at an appropriate scale and context in accordance with Policy 8A.2.2 Policies 8A.2.8 through 8A.2.20 for Transportation Hubs and Commuter Stations that are also identified as Protected Major Transit Station Areas, and Policy 8A.2.9, where a Rapid Transit Spine or the High Frequency Transit Network is within Regional Corridors;
  - b) buildings oriented towards the street, to reduce walking distances to transit facilities;
  - c) facilities which support non-auto modes including: drop off facilities, bus bays, bus loops, bus shelters, walkways, trails and other pedestrian and cycling facilities; and
  - d) limited surface parking and the potential *redevelopment* of existing surface parking.

For the purposes of this Policy, development adjacent to a Transportation Hub or Commuter Station generally means an area within an approximate 500 metre radius of the station, representing about a 10-minute walk. The extent and delineation of the boundaries and land-use designations to implement the intent of this policy shall be detailed in area municipal official plans.

11.3.20 Centres and Corridors that correspond to a Rapid Transit Spine, as designated on Schedule 'C' – Map 'C3', Transit Priority Network, should be

- developed to their fullest potential in accordance with Sub-Section 8A of this Plan.
- 11.3.21 Where technically and financially feasible, suitable transit services are encouraged to be provided to newly developing areas as early as possible.
- 11.3.22 Regional Council supports the extension of GO rail service to Bowmanville, Uxbridge and the Seaton community within the Pickering Urban Area as indicated on Schedule 'C' Map 'C3', Transit Priority Network. Regional Council supports the investigation of improved transit connections from GO Rail services to the Region's northern municipalities. In addition, Regional Council supports the investigation of further extensions of rail passenger service along existing rail corridors, including the C.P.R. Havelock Line and the C.N.R. Uxbridge Line.

#### REGIONAL CYCLING PLAN

- 11.3.23 The Region in cooperation with the area municipalities, will implement a Regional Cycling Plan, which will:
  - recognize that cycling facilities form part of a balanced transportation system;
  - b) establish a network of on and off road cycling facilities across the Region;
  - c) provide policies and programs to address matters of encouragement, enforcement, education, engineering and funding; and
  - d) recommend actions for the implementation of the Plan's policies, programs, and cycling network.
- 11.3.24 The Regional cycling network will be established over time, and as budget considerations permit, in association with Regional and area municipal projects and activities.
- 11.3.25 This Plan supports an urban environment and infrastructure that encourages and supports *active transportation* throughout the Region through policies and practices that ensure safe, direct, comfortable, attractive and convenient connections.

#### **GOODS MOVEMENT**

- 11.3.26 Schedule 'C' Map 'C4', Strategic Goods Movement Network, identifies preferred haul routes that are planned to accommodate commercial vehicles on a year round basis, and which link major generators of traffic. Infrastructure to support this network will be considered as part of the capital works program and will be subject to budgetary considerations.
- 11.3.27 In the consideration of *development* applications adjacent to railways, a landscape buffer shall be required of a size to be determined by the Provincial

- Government and/or the Council of the respective area municipality, in consultation with the appropriate railway authority.
- 11.3.28 Prior to the development of the future airport in the City of Pickering, an investigation to establish the required Transportation System improvements shall be undertaken.
- The Region recognizes the 1997 Agreement between the City of Oshawa and Federal Government that guarantees the operation of the Oshawa Executive Airport for fifty years unless a new airport at Pickering opens, in which case Oshawa has committed to continue operating the Executive Airport until at least 2033. Should the Oshawa Executive Airport cease operation, the policies of Section 8, as well as the extension of Stevenson Road and Beatrice Street shown on Schedule 'C', Map 'C2', Road Network, shall apply to this area without amendment to this Plan.
- 11.3.30 Councils of the area municipalities may recognize, at their sole discretion, licensed aircraft landing strips in the respective zoning by-laws, provided that such are compatible with the intent of this Plan.
- 11.3.31 The Oshawa Harbour shall be maintained as a commercial port facility in the Region until such time as studies have been completed for both Oshawa Harbour and St. Marys Cement dock facility in the Municipality of Clarington, after which the role of the Oshawa Harbour may be reconsidered.
- 11.3.32 Regional Council supports investigations by the Federal and Provincial Governments to examine measures to improve the level of safety associated with the transportation of dangerous goods.
- 11.3.33 Regional Council supports the development of coordinated, consistent and comprehensive emergency response plans to address incidents related to the transportation of dangerous goods.

#### MITIGATING COMMUNITY AND ENVIRONMENTAL IMPACTS

- 11.3.34 In the consideration of *development* applications abutting or adjacent to arterial roads, Regional Council and Councils of the area municipalities shall have regard to the Region's guidelines and other area municipal guidelines where applicable.
- 11.3.35 In the consideration of *development* applications abutting arterial roads where access opportunities are limited, development patterns that promote pedestrian *connectivity* and permeability to the arterial road will be supported by:
  - a) minimizing the amount of reverse lot frontage along the arterial road;
  - b) promoting alternatives to reverse lot frontage such as window streets and cul-de-sacs adjacent to the arterial road;

- c) providing noise attenuation walls or fencing, where applicable, along the sideyard of lots adjacent to the arterial road; and
- d) establishing direct visual and pedestrian connections from proposed land uses and/or local streets and to the arterial road.
- 11.3.36 The Region in conjunction with area municipalities may assess the need for and develop corridor plans in conjunction with Municipal Class Environmental Assessments for major road works, or significant *development* applications or plans. Such corridor plans will provide a vision for the development of Regional Road corridors over time and shall address:
  - a) the transportation environment, including present and future mobility and access requirements;
  - b) adjacent land uses and the future built environment; and
  - c) streetscaping and the public realm.

These corridor plans will be used to guide the development of key arterial corridors and will provide implementation measures and financial commitments for activities such as planning, design, maintenance, planting, construction or reconstruction.

11.3.37 Where a *development* application or site plan is contingent upon road improvements that are subject to a Municipal Class Environmental Assessment or a corridor plan, as determined by the Region in conjunction with the area municipality, the *development* application or site plan shall not be approved until the Municipal Class Environmental Assessment or corridor plan are completed to the extent required to assess the *development* application or site plan.

#### AREA MUNICIPAL OFFICIAL PLANS

11.3.38 In the preparation of area municipal official plans, Councils of the area municipalities shall ensure the inclusion of policies and designations to implement the intention of this Plan and the provisions of this Section, particularly Policies 11.3.1, 11.3.3, 11.3.17, 11.3.18, 11.3.25, 11.3.34 and 11.3.35.

# Section 14

# Implementation

# 14.1 <u>Goal</u>

14.1.1 To offer guidance for the actions and decisions of all governments, individuals, corporations, authorities, boards and agencies.

# 14.2 General Policies

- 14.2.1 It is the intention of the Region to implement this Plan by utilizing the powers conferred upon it by the <u>Planning Act</u>, the <u>Municipal Act</u>, and such other statutes as may be applicable.
- 14.2.2 The Plan recognizes that the implementation of any policy herein requires that the Region have the legal jurisdiction to do so. Specifically, this Plan is not intended to, in any way, infringe, nor is it to be interpreted as in any way infringing, on the statutory rights, powers or prerogatives of any other legal jurisdiction, except as the Region has the legal authority to do so.
- 14.2.3 The Durham Regional Official Plan establishes a framework to guide the Region's growth and development. It is the intent of the Region that the Regional Official Plan provide general guidelines for the preparation of detailed planning documents by the area municipalities. The level of detail in the Regional Official Plan is intended to sufficiently ensure the achievement of the Regional goals outlined in the Plan.
- 14.2.4 The provisions of this Plan require that certain types of *development* proposals, such as aggregate resource extraction areas and aggregate-related industrial uses be permitted only by an application to amend this Plan. This will allow a comprehensive, consistent and thorough review of the appropriateness of such proposals throughout the Region.
- 14.2.5 Technical changes to the base information on Schedules 'A', 'B', and 'C' shall be made without amendment to this Plan.
- 14.2.6 Changes and refinements to Schedule 'B' Map 'B1', *Key Natural Heritage and Hydrologic Features*, based on updated information from the Province or as a result of a natural heritage evaluation and/or hydrological evaluation will be incorporated into this Plan through a *comprehensive review*.
- 14.2.7 Changes as a result of new information shall be made to Schedule 'D' without amendment to this Plan.
- 14.2.8 At such time as the Provincial Government issues a policy statement under the Planning Act, this Plan will be amended forthwith.
- 14.2.9 All agricultural and non-agricultural developments outside of Urban Areas shall comply with the Provincial *Minimum Distance Separation formulae*.

- 14.3 <u>Area Municipal Official Plans</u>
- 14.3.1 Area municipalities are required to prepare and adopt a new area municipal official plan or appropriate amendment to existing official plans in conformity with this Plan.
- 14.3.2 It is recognized, however, that some time may elapse before the existing area municipal official plans can be amended to conform with this Plan. In the interim, only those provisions of the existing area municipal official plan which are in conformity with this Plan shall remain in force and effect. For greater certainty, and notwithstanding any other provisions of this Plan, it is not the intent of this Plan to repeal any amendments to existing area municipal official plans which have been adopted by Council and are not yet in force.
- 14.3.3 Area municipalities are encouraged to prepare official plans for part of or for their entire municipality. In the preparation of these plans, priority shall be given to Urban Areas and hamlets. For municipalities not having complete official plan coverage, the policies of this Plan shall be used to guide development and assess development applications.

# 14.4 Community Improvement Plans

#### REGIONAL COMMUNITY IMPROVEMENT PLANS

14.4.1 For the purposes of promoting complete communities, consistent with the objectives of this Plan pertaining to the principles for the development of Urban Areas, in particular, *intensification*, the Region may support community improvement from time to time by designating by by-law, Community Improvement Project Areas for the purposes of adopting Regional Community Improvement Plans. These Plans, adopted by Regional Council in accordance with the provisions of Section 28 of the Planning Act, may contain provisions for grants or loans, or providing other assistance consistent with the objectives described in the Community Improvement Plan.

Regional Community Improvement Plans may address the following:

- a) affordable housing;
- b) infrastructure that is within the Region's jurisdiction;
- c) land and buildings within and adjacent to existing or planned transit corridors that have the potential to provide for higher density mixed use *development* and *redevelopment*; or
- d) other matters as the Province may prescribe in accordance with the Planning Act.

#### AREA MUNICIPAL COMMUNITY IMPROVEMENT PLANS

14.4.2 The Region of Durham recognizes that the area municipalities may adopt Community Improvement Plans in accordance with the Planning Act, to

- stimulate the re-use, revitalization, *redevelopment* and rehabilitation of Urban Areas, based on local needs and priorities.
- 14.4.3 To assist in the implementation of area municipal *Community Improvement Plans*, the Region may adopt a Revitalization Program that will guide how the Region may participate financially, or otherwise, in area municipal *Community Improvement Plans*.
- 14.4.4 The Region's participation in an area municipal *Community Improvement Plan* will be subject to both the Region's Revitalization Program and the Region's annual Business Plan and Budget process.
- 14.4.5 The Region's participation in the implementation of an area municipal *Community Improvement Plan* is intended for projects that contribute to achieving the goals of the Regional Official Plan for the development of Urban Areas.

# 14.5 Zoning By-laws

- 14.5.1 Where this Plan or any part thereof takes effect, every zoning by-law then in effect in the Region, affected thereby, shall be amended forthwith by the area municipalities to conform with this Plan, pursuant to the <u>Planning Act</u>.
- 14.5.2 In accordance with the provisions of the <u>Planning Act</u> and the appropriate provisions of this Plan, the Council of an area municipality is encouraged to prezone land using the holding symbol "H" or "h", in conjunction with any use category, and indicate the use to which lands, buildings or structures may be put at such time in the future as the holding symbol is removed by amendment to the by-law.
- 14.5.3 Prior to passing a by-law to remove the holding symbol, the Council of the area municipality shall ensure that:
  - a) the *development* is consistent with the orderly and phased *development* of the municipality;
  - b) the owner has satisfied all of the requirements of the area municipality and entered into any necessary agreements in this regard; and
  - c) the owner has satisfied all the requirements of the Regional Municipality of Durham with respect to the provision of sewer and water services, Regional roads, and entered into any necessary agreements in this regard.
- 14.5.4 Notwithstanding Policy 14.5.1, this Plan is not intended necessarily to prevent the continuation, expansion, or enlargement of uses which do not conform to the designations and provisions of this Plan. At their sole discretion, the Councils of the area municipalities may zone to permit the continuation, expansion or enlargement of legally existing uses, or the variations to similar uses, provided that such uses:

- a) have no adverse effect on the present uses of the surrounding lands or the implementation of the provisions of this Plan;
- b) comply with Provincial *Minimum Distance Separation formulae*, as amended from time to time, if applicable;
- c) are accessible by a public road which is maintained by the appropriate authority as open to traffic on a year-round basis and is of a standard of construction adequate to provide for the additional traffic generated by the proposed use;
- d) are subject to any conditions that may be contained in an area municipal official plan;
- e) where located on the Oak Ridges Moraine; were lawfully existing as of November 15, 2001; and where any expansion or enlargement thereto or variation to a similar use is implemented in conformity with Parts III and IV of the Oak Ridges Moraine Conservation Plan, which contains policies intended to maintain, improve or restore the *ecological* and *hydrological integrity* of the Moraine; and
- f) where located in the Protected Countryside of the Greenbelt Plan Area; were lawfully existing as of December 15, 2004; and where any expansion or enlargement thereto or variation to a similar use is implemented in conformity with the Greenbelt Plan.

Each case will be considered on its own merits by the Council of the respective area municipality and may be subject to site plan control. Lot creation associated with such uses shall not be granted.

14.5.5 Regional Council may enact by-laws to regulate the use of land lying within a distance of 45 metres from any limit of a Regional road, as provided for by the Municipal Act.

# 14.6 Site Plan Control

- 14.6.1 Regional Council shall encourage the use of the site plan control provisions of the <u>Planning Act</u> to implement the policies and provisions of this Plan and the area municipal official plans, and to coordinate and enhance the physical *development* of the area municipality.
- 14.6.2 Provisions for site plan control shall be detailed in the area municipal official plans. To enable the use of site plan control in area municipalities not having appropriate, approved site plan control provisions in their respective official plans, each such municipality is hereby declared to be a proposed site plan control area. The following uses, however, shall be exempted:
  - i) residential *development* of one or two dwelling units per lot;
  - ii) agricultural and farm-related buildings or structures that are utilized in farming operations; and

iii) aggregate resource extraction activities.

In addition, drawings showing plans and elevations of each building to be erected within designated site plan control areas may be required for apartments and other multiple-family type dwellings of less than 25 units, with the exception of those dwellings exempted herein.

The provisions of this Section shall not apply to area municipalities with appropriate, approved site plan control provisions in the respective official plans.

- 14.6.3 The Council of an area municipality may, by by-law, designate the whole or part of the proposed site plan control area within its jurisdiction as a site plan control area.
- 14.6.4 Where *development* subject to site plan control abuts a road, under the jurisdiction of the Region, the area municipality, upon application for site plan approval, shall advise the Region to enable the implementation of the Planning Act.
- 14.6.5 The Council of the area municipality and/or Regional Council may require the owners of land proposed for *development* under site plan control to enter into one or more agreements under the <u>Planning Act</u> to address all matters contained therein.
- 14.7 Subdivision and Condominium Approvals and Agreements
- 14.7.1 Regional Council shall approve only those plans of subdivision which:
  - a) comply with the provisions of this Plan and the applicable area municipal official plans; and
  - can be supplied with adequate Regional services to the satisfaction of Regional Council.
- 14.7.2 Under conditions of approval attached to plans of subdivision pursuant to the Planning Act:
  - a) Regional Council shall require that the applicants enter into appropriate agreements, which may be registered against the title of the subject lands, and which may include such matters as Regional services, financial requirements, Regional road facilities, dedication of land for public uses, exclusive of parks and other requirements, to implement the provisions of this Plan;
  - b) the Council of the respective area municipality may require that the applicants enter into appropriate agreements, which may be registered against the title of the subject lands, and may include such matters as, but not limited to, financial requirements, local roads, drainage, grading and landscaping, sidewalks and dedication of land for public uses and

- other requirements to implement the provisions of this Plan and the applicable area municipal official plans;
- c) if approval of a draft plan of subdivision lapses, the growth management objectives of Policy 7.3.9 and Sub-Section 8A shall be considered as a key component of the development review process for any new draft plan of subdivision;
- d) if a plan of subdivision or part thereof has been registered for eight years or more, and does not meet the growth management objectives of Policy 7.3.9 and does not conform to the Policies of this Plan, Regional Council or the Council of the respective area municipality may use its authority under Section 50(4) of the <u>Planning Act</u> to deem it not be a registered plan of subdivision; and
- e) Regional Council or the Council of the respective area municipality may require that approvals of draft plans of subdivisions include a lapsing date in accordance with Section 51(32) of the <u>Planning Act</u>.

# 14.8 <u>Severances</u>

- 14.8.1 Severances shall only be granted in conformity with the intent of this Plan and this Plan's designations, uses and policies, the zoning by-laws of the respective area municipality and in accordance with the <u>Planning Act</u>. In addition, under no circumstances shall severances be granted that are contrary to this Plan and/or any area municipal official plan.
- 14.8.2 In determining whether a plan of subdivision under the <u>Planning Act</u> is necessary, three additional lots may be considered as the maximum number of division by severance.
- 14.8.3 The division of lands by severance shall be in compliance with the provisions of any site plan, subdivision or any other development agreements registered against the title of the subject lands.
- 14.8.4 The division of land by severance in Employment Areas shall be discouraged unless there exists an agreement between the owner and the Council of the respective area municipality and, where applicable, Regional Council, registered on title of the subject lands, indicating among other things, the subdivision design and the provision of services for the lands affected. The application of this provision, at the discretion of the Council of the respective area municipality, need not apply to infilling within established Employment Areas.
- 14.8.5 All proposed lots shall have frontage upon, and access to, a public road which is maintained by the appropriate authority as open to traffic on a year-round basis and is of a standard of construction adequate to provide for the additional traffic generated by the proposed *development*.
- 14.8.6 Notwithstanding Policy 14.8.5, a land-locked parcel related to a land assembly for a future subdivision proposal may be created, provided that

there is an overall plan, indicating the approximate extent of the land assembly and provisions for future access.

- 14.8.7 All parcels of land shall be of an adequate size for the use proposed, having regard to the topography of the land, the siting of proposed buildings and points of access. Where municipal services do not exist and are not to be provided for the *development*, regard shall be had to the suitability of the soil conditions to provide for an adequate potable private water supply, and for the installation of a satisfactory private sewage disposal system which complies with the standards of the Ministry of the Environment, Conservation and Parks and the Region.
- 14.8.8 The creation of a lot in an area susceptible to flooding, erosion or any other physical or environmental constraint will be discouraged, unless it can be clearly established that the proposed use does not adversely impact such constraints, in accordance with Policy 2.2.7.
- 14.8.9 Where applicable, the Provincial *Minimum Distance Separation formulae* and the <u>Environmental Protection Act</u> and regulations made thereunder shall apply to the division of land by severance.
- 14.8.10 Where applicable, the approval of any application for severance for multiple residential, commercial or industrial uses shall be subject to the provisions of a site plan control agreement under the <u>Planning Act</u>, which has been entered into with the Council of the respective area municipality, and to the provisions of a servicing agreement, which has been entered into with the Region, and such agreements shall be registered on the title of the subject property.
- 14.8.11 On the granting of a severance, conditions may be imposed on both the severed and retained parcels, but not to be limited to, the following:
  - a) the fulfillment of financial requirements of the Region and/or area municipality;
  - b) the dedication of lands to the area municipality for park purposes or, as an alternative, the payment of cash-in-lieu of such dedication may be accepted by the area municipality;
  - c) where applicable, the dedication of appropriate road widenings or onefoot reserves across the frontages of all proposed lots;
  - d) the limitation of time for the fulfillment of conditions of approval prior to the lapsing of the severance;
  - e) the submission of a registered reference plan; and
  - f) in the case of surplus farm dwellings, that the retained farm parcel be zoned to prohibit any further severances and the establishment of any residential dwelling, in perpetuity.

- In Prime Agricultural Areas and Major Open Space Areas, any severance applications for agricultural and agricultural-related uses shall be considered in accordance with Sub-Section 9A and Policy 10A.2.3. Where applicable, such severance applications will conform with the Oak Ridges Moraine Conservation Plan, which contains restrictive lot creation policies that are intended to maintain, improve or restore the ecological and hydrological integrity of the Moraine; and the Greenbelt Plan, which contains restrictive lot creation policies that are intended to support long-term agricultural production and economic activity and long-term sustainability of the Natural Heritage System within the Protected Countryside.
- 14.8.13 The Region shall annually monitor severance activity within the Region.
- 14.8.14 Acquisition of land in appropriate locations by municipalities or conservation authorities for natural heritage conservation purposes is supported. A severance to secure valued greenspace for natural heritage conservation purposes may be permitted to adjust a property boundary or create a new lot provided that the severed parcel is zoned to permit only natural heritage conservation uses. However, consistent with other policies of this Plan, no new lot may be created for a residential dwelling in Prime Agricultural Areas or where development would negatively impact a key natural heritage and/or hydrologic feature.
- 14.8.15 In the Oak Ridges Moraine and Greenbelt Protected Countryside, no new lots may be created, except those specified in this Plan, within or partially within a minimum *vegetation protection zone* of a *key natural heritage feature* and/or *a* hydrologically sensitive feature.

# 14.9 Land Acquisition

- 14.9.1 Regional Council and the Council of an area municipality may acquire land to implement any feature of this Plan in accordance with the provisions of the Municipal Act and the Planning Act or any other statute.
- 14.9.2 Acquisition of land by municipalities, public agencies and utility providers for *infrastructure* to implement any feature of this Plan may be considered, in accordance with the policies of this Plan, applicable statutes, the Oak Ridges Moraine Conservation Plan and the Greenbelt Plan, where applicable.

#### 14.10 Review And Monitoring

- 14.10.1 A comprehensive review of this Plan may be undertaken as required, at any time to incorporate new objectives, policies and specific designations. This Plan will be reviewed, in whole, or in part, not less frequently than every five years to ensure that it continues to embody the policies of Regional Council and to ensure that it has regard for matters of provincial interest, conforms to Provincial Plans, and is consistent with the Provincial Policy Statements.
- 14.10.2 A *comprehensive review* of all of this Plan shall be initiated at the appropriate time to inform the Region's participation in Provincial Plan Reviews, including the Oak Ridges Moraine Conservation Plan, the Greenbelt Plan and the

Growth Plan for the Greater Golden Horseshoe. In particular, such review will be initiated to assess the implementation of settlement area expansions in the Townships of Brock, Scugog and Uxbridge at the 10 year review of the Greenbelt Plan.

- 14.10.3 The Region, in consultation with the area municipalities will monitor the following key growth management objectives on a regular basis:
  - a) population and employment forecasts, coincident with the release of relevant Census of Canada information, and updates to the Growth Plan for the Greater Golden Horseshoe;
  - b) intensification rates for each area municipality in relation to Schedule 'E' Table 'E9' and the Region-wide target of 40% intensification within the built-up area, including the following key growth areas:
    - i) Centres;
    - ii) Corridors; and
    - iii) Waterfront Places;
  - c) the Region-wide density of population and jobs in relation to the 50 people and jobs combined per *gross* hectare target in *greenfield* area and more specifically, the achievement of minimum *greenfield* area targets for Living Areas and Employment Areas;
  - d) the density of population and jobs in the Urban Growth Centres of Oshawa and Pickering, in relation to the combined density target of 200 residents and jobs per *gross* hectare; and
  - e) the mix, range, and affordability of housing units.
- 14.10.4 The effect of new policies, implementing by-laws and projects within Protected Major Transit Station Areas will be monitored in consultation with the area municipalities, based on the following:
  - a) the amount, type and pace of development;
  - b) the mix and density of land uses in the area;
  - c) the re-use and demolition of existing buildings, including heritage buildings;
  - d) the amount and type of employment;
  - e) the overall population;
  - f) the unit count and mix of housing types;
  - g) the population to job ratio; and

h) parking spaces, loading facilities, transit improvements and active transportation infrastructure.

<del>14.10.4</del>

14.10.5 The Region will not initiate a *comprehensive review* under s.26 of the <u>Planning Act</u> that would propose an expansion to the Urban Area boundary of the City of Pickering related to the lands referenced in Policy 7.3.11 p) of this Plan, in the absence of an amendment to the Growth Plan for the Greater Golden Horseshoe that provides increased forecasts in Schedule 3.

# Section 15

# Interpretation

- Unless otherwise specified in this Plan, deviation from the provisions of the text and Schedules 'A', 'B' and 'C' of this Plan will require an amendment to this Plan.
- In order to provide for flexibility in the interpretation of the numerical figures and quantities in the text, it is intended that such figures and quantities be considered to be approximate, and that for the purposes of preparing area municipal official plans, zoning by-laws, subdivision approvals, site plan approvals, severances or building permits, minor deviations may be permitted, without amendment to this Plan, provided that such deviations do not alter the intent of this Plan. Further, changes to the policy numbering and/or cross-referencing may be undertaken without amendment to this Plan, as well as editorial, lettering and map changes which do not alter the intent of the Plan.
- The examples of permitted uses are included in this Plan to illustrate the range of activities permitted in each designation. Specific uses shall be defined at such time as the area municipal official plans and/or zoning bylaws come into effect.
- Schedule 'A' shows the extent of the urban areas and the distribution of their components. Where the external boundaries of Urban Areas abut or are located immediately adjacent to roads, rights-of-way, railways, transmission lines, lot lines, concession lines and watercourses, it is intended that these boundaries shall coincide with such features. Deviations therefrom shall require an amendment to this Plan. The internal boundaries and alignments of the components of these urban areas are approximate only, and are not intended to mark the exact location or extent of the designation of such components, except where such designation coincides with arterial roads, railways, valleys, transmission lines or other clearly recognizable physical features. The exact internal boundaries shall be defined at such time as the area municipal official plans and zoning by-laws come into effect.
- The detailed boundaries of the Urban Areas of Beaverton, Cannington, Sunderland, Uxbridge, Port Perry and Orono shall be determined in accordance with the limits of municipal service areas.
- Those lands designated as "Living Areas" and being located on the south side of Dundas Street and west of a tributary of the Lynde Creek, Part of Lots 31 and 32, Concession 1, Town of Whitby, represent only those lands within Registered Plan 40M-1484.
- The symbols used on Schedule 'A' are intended to be considered as the general location of certain activities. The exact boundaries shall be defined in area municipal official plans and zoning by-laws.

- 15.8 In determining the boundaries of the Prime Agricultural Areas, Shoreline Residential Areas, Major Open Space Areas and Waterfront designations for purposes of preparing zoning by-laws, regard shall be had to the various uses permitted in the respective designations, existing and future roads, other man-made features, property lines, rights-of-way, soil capability, topography, wooded areas, hazard lands and *key natural heritage* and *hydrologic features*, in accordance with Section 2, and Schedule 'A', which serves as a general indication of the boundary lines.
- 15.9 Where clarification is required for the interpretation of any policy in the Plan, reference shall be made to the general policies and, if necessary, the goals of the Plan.
- 15.10 This Plan has been prepared in accordance with relevant Provincial policies and/or plans. Specific terms appearing in *italics* in this Plan, are defined in Sub-Section 15A, and where noted, are consistent with the definitions provided in the Provincial Policy Statement (PPS), Oak Ridges Moraine Conservation Plan (ORMCP), Central Pickering Development Plan (CPDP), Greenbelt Plan (GBP) and Growth Plan for the Greater Golden Horseshoe (GP). For specific applicability to any respective Provincial Policy or Plan regard should be given to that document. The boundaries of the Oak Ridges Moraine and Greenbelt Plan Area are shown on Schedules 'A', 'B' and 'D'. The Greenbelt Protected Countryside refers to those lands located within the Greenbelt Plan Area. In accordance with the Greenbelt Plan, the Protected Countryside lands are intended to enhance the spatial extent of agriculturally and environmentally protected lands currently protected by the Oak Ridges Moraine Conservation Plan while at the same time improving linkages between this area and the surrounding major *lake* systems and *watersheds*.
- 15.11 This Plan shall be referred to in area municipal official plans as the Durham Regional Official Plan.
- 15.12 The Region, and Regional Council, in this Plan shall mean The Regional Municipality of Durham.
- This Plan contains provisions for which approvals have not been granted by the Ministry of Municipal Affairs and Housing (Deferrals). Such areas do not form part of the approved Plan, until or unless they receive approval from the Ministry of Municipal Affairs and Housing through further approved amendments to this Plan initiated by Regional Council, but do identify the position of Regional Council.

# Section 15 A

# **Definitions**

Transit-Oriented Development (TOD): is the clustering of high-density, compact development in proximity to transit infrastructure. The design of TOD places includes a mix of residential, community use, retail and other pedestrian amenities that support transit ridership, along with good quality active transportation connections.

# Part E – Schedules

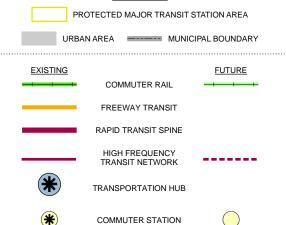
Schedule A Regional Structure Maps Map 'A1' – Brock Map 'A2' - Uxbridge Map 'A3' - Scugog Map 'A4' - Pickering, Ajax, Whitby, Oshawa Map 'A5' – Clarington Schedule B **Greenlands System Maps** Map 'B1' – Greenbelt Natural Heritage System & Key Natural Heritage and Hydrologic Features Map 'B2' - High Aquifer Vulnerability and Wellhead **Protection Areas** Map 'B3' – Oak Ridges Moraine Land Use Map 'B4' - Oak Ridges Moraine Landform Conservation Schedule C Transportation System Maps Map 'C1' – Road Network Map 'C2' – Road Network, Pickering, Ajax, Whitby, Oshawa. Courtice Urban Areas Map 'C3' – Transit Priority Network Map 'C4' – Strategic Goods Movement Network Map 'C5' – Protected Major Transit Station Areas Schedule D High Potential Aggregate Resource Areas Map Schedule E **Tables** Table 'E1' – Aggregate Resource Extraction Areas Table 'E2' – Country Residential Subdivisions Table 'E3' - Rural Employment Areas Table 'E4' – Aggregate-Related Industrial Use Exceptions Table 'E5' – Land Use Groups by Risk to Groundwater Table 'E6' – Wellhead Protection Areas – Land Use Restrictions Table 'E7' – Arterial Road Criteria Table 'E8' – Complete Application Requirements Table 'E9' - Minimum Intensification Allocations, 2015-2031

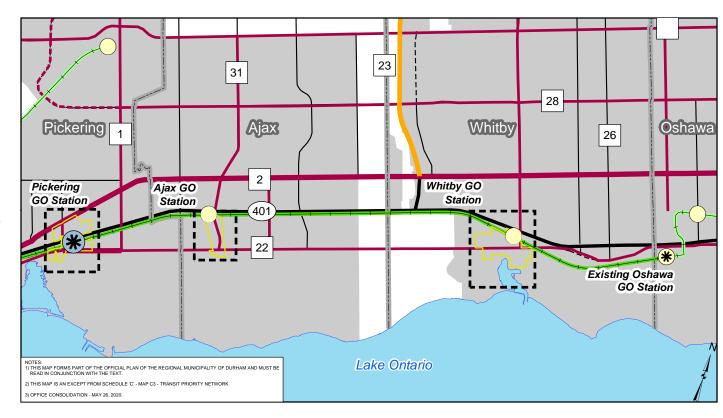


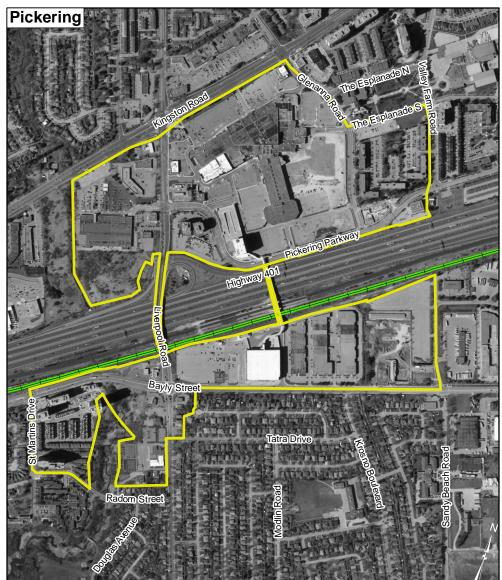
# OFFICIAL PLAN OF THE REGIONAL MUNICIPALITY OF DURHAM

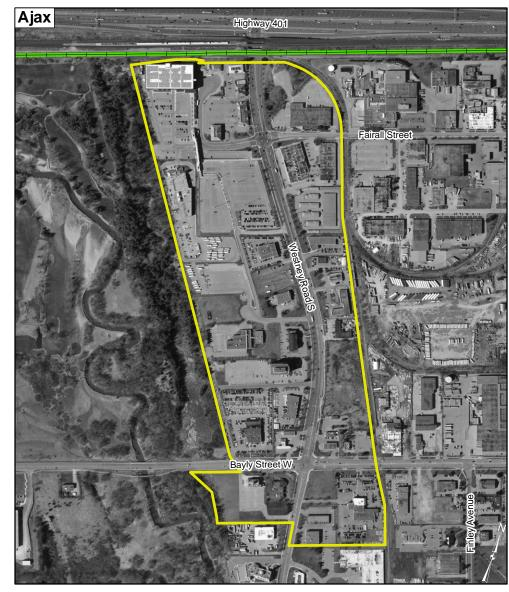
# SCHEDULE 'C' - MAP 'C5a' PROTECTED MAJOR TRANSIT STATION AREAS

**LEGEND** 









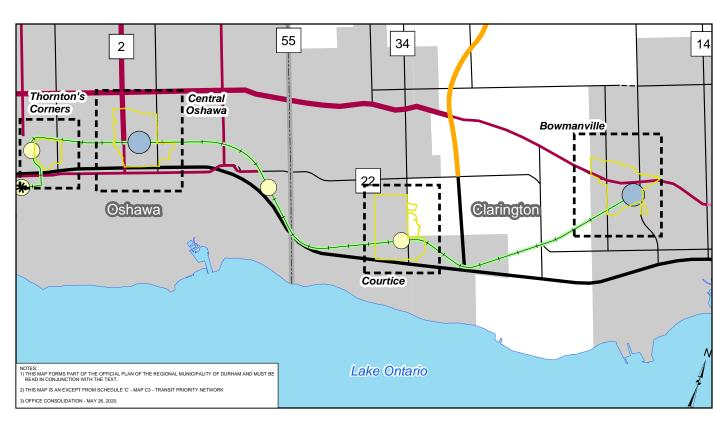




TRANSPORTATION HUB

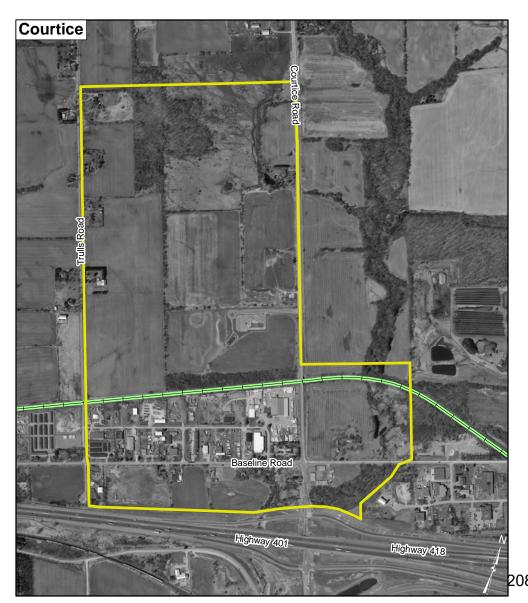
COMMUTER STATION

**OFFICIAL PLAN OF THE** 















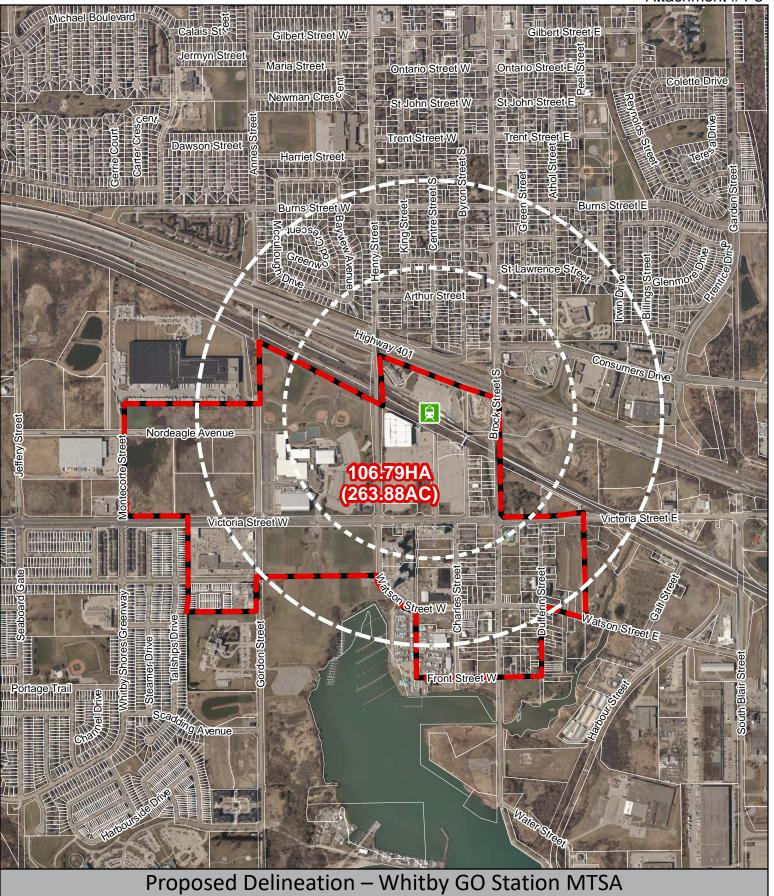




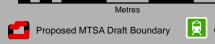








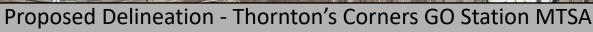




GO Platform









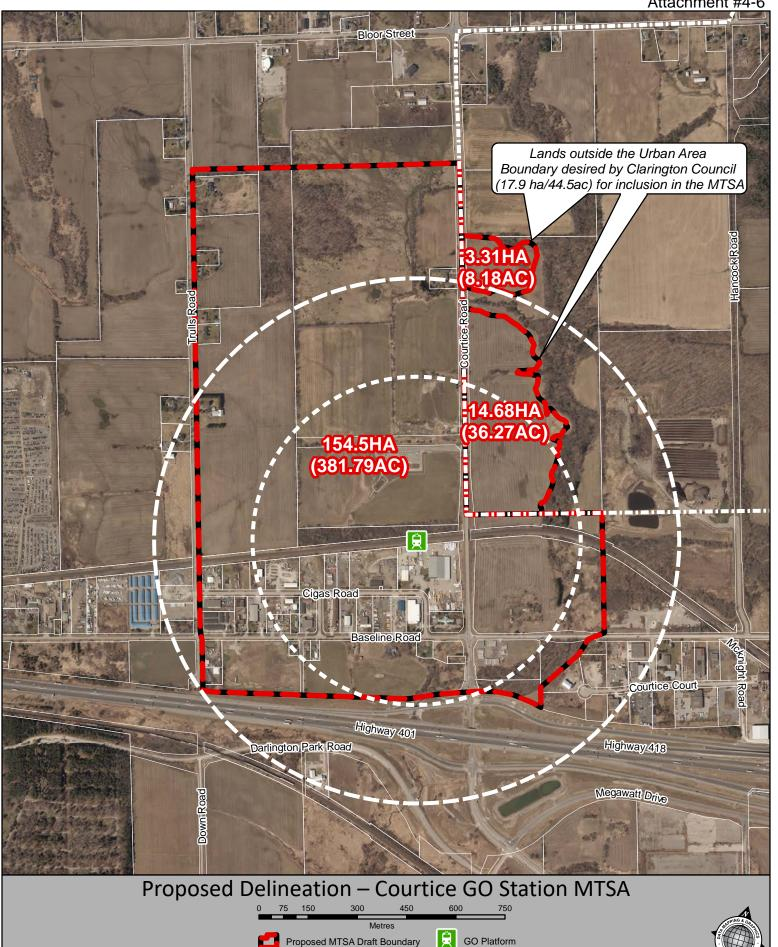


Region's TMP Walkshed Buffer (800m)





Proposed MTSA Draft Boundary 📮 GO Platformold



Urban Area Boundary Growth Plan Walkshed Buffer (500m) Region's TMP Walkshed Buffer (800m)

All rights reserved. May not be reprodu







Region's TMP Walkshed Buffer (800m)





Land Development | Land Use Planning | Project Management | Government Relations

# **DELIVERED VIA EMAIL**

August 31, 2021

# Regional Municipality of Durham

Planning & Economic Development Committee 605 Rossland Road East Whitby, ON L1N 6A3

Attention:

**Chair & Members of Committee** 

RE:

**Public Meeting Comments** 

Envision Durham: Proposed Regional Official Plan Amendment Policies Delineations for Projected Major Transit Station Areas

File: OPA 2021-003

399-425 Bayly Street West

Town of Ajax, Region of Durham

Dear Chair Ryan & Members of Committee,

I write on behalf of 2400245 Ontario Inc. (Mr. Jim VanDusen), being the Registered Owner of lands municipally addressed as 399-425 Bayly Street West and generally located at the southeast quadrant of Bayly Street West and Westney Road South within the Town of Ajax ("Subject Lands").

The following Comments are being provided regarding the proposed Region of Durham Official Plan Amendment pertaining to Protected Major Transit Station Areas (MTSA Amendment).

The Subject Lands have an approximate gross Site Area of 25,244.29 Square Metres (2.52 Hectares) and are conveniently located within the proposed Ajax GO Station MTSA delineated boundary, bounded by Bayly Street West and Westney Street Road South, both evolving corridors with a full range of Municipal Services.

The Subject Lands are currently occupied by an Automobile Dealership and Service Centre (e.g., VanDusen Chevrolet Buick GMC) and as noted, are proposed to be located within the Ajax GO Station MTSA. Our client is interested in expeditiously advancing a mix of lands uses on the Subject Lands, through intensification which will support a key Goal of the proposed Amendment being "to plan for transit-oriented development within walking distance of existing and planned rapid transit stations as focal points for active transportation and compatible mix of higher density uses".

Email: mrogato@blackthorncorp.ca

www.blackthorncorp.ca

Tel: (416) 888-7159

#### BLACKTHORN DEVELOPMENT CORP.

The Subject Lands are conveniently located within an established urban area, near existing transit services and within the Region's Transportation Master Plan Walkshed Buffer including the Growth Plan's Walkshed Buffer, which provides for the ability to introduce a mix of higher density uses including residential land uses.

## **Existing Land Use Policies and Regulations**

The Subject Lands are subject to various Provincial Plans and Policies including A Place to Grow: Growth Plan for the Greater Golden Horseshoe (2020) and Provincial Policy Statement (2020).

The Subject Lands are also located within a Provincially Significant Employment Zone (PSEZ).

The Subject Lands are currently designated as 'Urban Area' and 'Employment Areas' per the *Region of Durham Official Plan* and further designated as 'Built Boundary' and 'Prestige Employment' per the *Town of Ajax Official Plan*.

The Subject Lands are presently Zoned 'Prestige Employment (PE Zone)' and 'Automobile Commercial (AC Zone)' per the Town of Ajax Zoning By-law No. 95-2003, as amended.

#### **Conversion of Employment Land Request**

The introduction of mixed-use development consisting of residential land uses would require Amendments to the Region's and Town's Official Plans, being considered a Conversion of Employment land, in the context of Provincial and Municipal policy(s) requirements.

A request, through the Envision Durham Municipal Comprehensive Review (MCR) in support of Employment Conversion was not filed in accordance with the required deadline of September 23<sup>rd</sup>, 2020. However, and in support of the proposed MTSA Amendment, it is requested the conversion of the Subject Lands to permit mixed-use development including residential land uses be considered, by the Region, in the context of the proposed MTSA Amendment and the upcoming Employment Directions report.

As noted within the MTSA Amendment's Early Release Report, Employment conversions occurring in support of the proposed MTSA delineations will be considered through the Region's land needs assessment process scheduled to be released in the fall of this year. The Region's Employment Strategy Technical Report indicated the Region will be able to provide the required amount of Employment Area land to achieve provincial forecasts to the year 2041 while still providing for conversion of within protected MTSAs.

It should be noted, the Town of Ajax, in reviewing the proposed MTSA Amendment is supportive of the proposed GO Station MTSA boundary to be implemented for protection including land use permissions that allow for higher density residential uses including apartments.

#### BLACKTHORN DEVELOPMENT CORP.

The Subject Lands being proposed to be located within the Ajax GO MTSA merit consideration for Employment conversion as part of the current MCR.

Our client is interested in advancing land use permissions on the Subject Lands in the most expeditious manner including the willingness to advance privately initiated Amendments to the Town's Official Plan and Zoning By-law, upon the Region's MCR confirming the proposed MTSA boundary and accompanying land use permissions.

## MTSA Proposed Amendment & Comments

Our office has had the opportunity to review the proposed Regional Official Plan Amendment - Policies and Delineations for Protected Major Transit Station Areas, as shown within the Early Release Report.

In general terms, our office is support of the Proposed Amendment including the proposed boundary delineation for the Ajax GO Station MTSA and policies within the Proposed Amendment.

We do offer the following specific Comments as it relates to the proposed Policies:

- i. Policy 8.3.10 and Policy 8A.2.17 including other policies referencing 'Area Municipal Official Plans' are requested to be revised to include reference to 'Official Plan Amendments' as means to clarify and support the ability of landowners to initiate private Amendments, undertaken in accordance with the *Planning Act*, to Area Municipal Official Plans, which propose to implement the policy framework and land use permissions associated with the Region's MTSA Amendment on site specific basis.
- ii. Policy 8A.2.11 prohibiting automobile-oriented uses including dealerships should be expanded to including a notwithstanding policy, recognizing legally existing land uses, which can remain and expand in accordance with the current Regional Official Plan policy 14.5.4, for clarity.
- iii. Policy 8A.2.12 is requested to be revised to remove reference to 'sheltered pedestrian access' or to clarify the reference to the same and consider simply including a reference to 'pedestrian accesses from high-density development sites to neighbouring Commuter Stations or Transportation Hubs.
- iv. Policy 8A.2.16, Policy 8A.2.18 and Policy 8A.2.19 are requested to be revised to include references to 'extensive landowner consultation' in developing the Regional Assessment Report, implementation or application of Inclusionary Zoning requirements, Master Development Agreements and Cost-Sharing and/or Front Ending Agreements.
- v. Policy 8A.2.17 and Policy 8A.2.18 is requested to be revised to also permit phasing of infrastructure, provision or temporary or interim infrastructure to support new

## BLACKTHORN DEVELOPMENT CORP.

development, which would permit development to proceed in a timely manner, provided the proposed development can be accommodated within a MTSA.

- vi. Policy 8A.2.17 (i), (j) and (k) are requested to be revised to be less prescriptive by means of removing references to 'frequent pedestrian entrances', 'restrict vehicular access to private property from local roadways', 'pedestrian weather protection and station way-finding', 'multi-use paths on both sides of all roads' and 'below grade pedestrian connections'. Implementing urban design, place making and transportation policies within the local context can consider the above noted design requirements and approaches but the same should not be prescribed as 'required', recognizing the uniqueness of each Site within an MTSA.
- vii. Policy 14.10.4 is requested to be revised to include 'implementing Official Plan Amendments and Zoning By-laws' to ensure clarity and consistency including an additional reference to 'consultation with affected landowners' in evaluating the effect of new policies.

Thank you for the early opportunity to review and provide Comments related to the proposed Regional Official Plan Amendment, in support of the implementation of MTSAs.

The undersigned respectfully requests consideration for the request and Comments provided above including a request for any upcoming additional consultation opportunities, Staff Reports, Meetings and Notices of Decisions related to the proposed Amendment, Amendment changes and future Amendments related to Growth Management and Employment Area policies.

Upon review of the above noted request and Comments, I would be pleased to discuss the same with appropriate personnel, at both the Region and Town of Ajax.

Your attention and consideration of the above noted request and Comments is greatly appreciated.

Should you have any questions or require further information, please do not hesitate to contact the undersigned.

Yours truly

BLACK HORN DEVELOPMENT CORP.

Maurizio Rogato, B.U.R.Pl., M.C.I.P., R.P.P.

Principal

Email Copy:

Client

Ms. Colleen Goodchild, MCIP, RPP, Manager of Policy Planning and Special Studies

Mr. Brian Bridgeman, MCIP, RPP, Commissioner of Planning and Economic Development

Mr. Jonah Kelly, MCIP, RPP, Principal Planner

Mr. Geoff Romanowski, MCIP, RPP, Director, Planning & Development Services, Town of Ajax



#### VIA EMAIL

August 31, 2021

Clerks Department Regional Municipality of Durham 605 Rossland Road East, PO Box 623 Whitby, ON L1N 6A3

Attention: Mr. Ralph Watson – Region of Durham Clerk

Re: Envision Durham – Proposed ROPA 2021-003

Policy & Delineations for Protected MTSAs (File: OPA 2021-003)

September 7, 2021

**Comments on Behalf of CP REIT Ontario Properties Limited** 

Our File: CHO/BOW/21-01

We are the planning consultants for CP REIT Ontario Properties Limited ("CP REIT") for Envision Durham, the Region of Durham Official Plan Review and the associated Municipal Comprehensive Review (MCR). CP REIT are the owners of lands throughout the Region of Durham, including the approximately 2.43 ha (6.02 ac) lands known municipally as 2375 Highway 2 in Clarington, ON (the "Bowmanville Lands") and the approximately 4.86 ha (12.02 ac) lands known municipally as 1792 Liverpool Road in Pickering, ON (the "Pickering Lands"), which are both developed with a Loblaws supermarket and associated parking.

CP REIT have been participating in the Envision Durham process. On behalf of CP REIT we provided comments dated February 25, 2021 for the Major Transit Station Areas – Proposed Policy Directions and discussed our comments with Staff on April 19, 2021. It is our understanding from the Region of Durham Staff Report 2021-P-\*\* dated September 7, 2021 that as part of the Region's Official Plan Review and MCR, the Draft ROPA with proposed policies and delineations for protected MTSAs was released for public comment. We note that as part of Staff Report 2021-P-\*\*, Regional Staff responded to our comments dated February 25, 2021. Based upon our review of the Draft ROPA 2021-003, on behalf of CP REIT we have preliminary comments as outlined below and will continue to review the Draft ROPA 2021-003 in more detail and may provide further comments as required.

At this time, our preliminary comments for the Draft ROPA 2021-003 are as follows:

 Policy 8A2.10 states "Notwithstanding the land use designations in the vicinity of existing and future GO Stations identified on Schedule 'A', the following land uses will be permitted within the delineated Protected Major Transit Station Areas: ... f) Commercial uses including retail, both convenience retail and small-scale retail

uses, restaurants, personal and professional service shops, and day care uses; ... h) Recreational uses, amenities, and public art;". In our letter dated February 25, 2021 for the associated Land Use Policy Direction 8.3.1, we commented that "Retail uses that are not small-scale or convenience retail provide retail anchors that support a complete community. In our submission, clarity should be provided to ensure that retail uses including the supermarket, which is not a convenience retail or small-scale retail use, continue to be permitted" and the Staff Response was "Comment noted". The policies proposed through the amendment are not intended to preclude existing uses from continuing." Under the existing Regional Official Plan, Major Retail Use "means large-scale, retail operations and commercial facilities, having a gross leasable area of 2,000 m<sup>2</sup> or greater". In our submission Policy 8A2.10, where commercial uses "retail, both convenience retail and small-scale retail uses" are permitted, clarity should be provided that the supermarkets, which would be considered Major Retail Uses due to their gross leasable area continue to be permitted. Accordingly, Major Retail Uses should be explicitly permitted by changing "Commercial uses including retail, both convenience retail and small-scale retail uses" to "Commercial uses including Major Retail Uses and retail, both convenience retail and small-scale retail uses". In addition, we request clarification as to whether "public art" is intended as a land use:

- Policy 8A2.12 states "Development within Protected Major Transit Station Areas will offer convenient, direct, sheltered pedestrian access from high-density development sites to neighbouring Commuter Stations or Transportation Hubs, recognizing matters of accessibility for persons with disabilities, pedestrians, cyclists, and connections to a variety of transportation modes." In our submission we suggest that "Where appropriate," should be added prior to "Development within" in order to account for site specific context and operational needs;
- Policy 8A.2.17 states "Area municipal official plans shall include detailed policies, for each Protected Major Transit Station Area, which will: ... b) Establish minimum density, population, employment and housing targets; c) Establish minimum job requirements for Protected Major Transit Station Areas;" In our letter dated February 25, 2021 for the associated Land Use Policy Direction 8.3.4, we commented that "We request clarification as to what is intended by "minimum job requirements" that are encouraged to be established" and the Staff Response was "The area municipalities will be required, through subsequent work, to identify a minimum jobs target for their respective Protected Major Transit Station Area to ensure a balance of jobs and population." In our submission, the "minimum job requirements" should be changed to "minimum job targets" in order to reflect the policy intent by Staff;
- Policy 8A.2.17 states "Area municipal official plans shall include detailed policies, for each Protected Major Transit Station Area, which will: ... h) support the efficient use of land, including requirements for structured parking as part of new development." In order to accommodate new additions to existing buildings or new interim infill development prior to comprehensive redevelopment, in our submission "where appropriate," should be added before "requirements for structured parking" to provide clarity that structured parking is not required in such circumstances;

- Policy 8A.2.17 states "Area municipal official plans shall include detailed policies, for each Protected Major Transit Station Area, which will: ... i) Incorporate Urban Design Guidelines to guide the desired density, built form, building placement, access requirements and approaches for a pedestrian-oriented public realm, that: .... iii. Require buildings to frame streets, with frequent pedestrian entrances;". In our letter dated February 25, 2021 for the associated Land Use Policy Direction 8.3.2.3, we commented that "in our submission "generally" should be added after "Buildings will" and "where appropriate" should be added after "pedestrian entrances" in order to incorporate flexibility to accommodate site specific context and operational needs" and the Staff Response was "Comment noted." In our submission, "Generally" should be added before "require buildings" and "where appropriate" should be added after "pedestrian entrances" in order to incorporate flexibility to accommodate site specific context and operational needs and to reflect that the policy relates to Urban Design Guidelines [emphasis added];
- Policy 8A.2.17 states "Area municipal official plans shall include detailed policies, for each Protected Major Transit Station Area, which will: ... i) Incorporate Urban Design Guidelines to guide the desired density, built form, building placement, access requirements and approaches for a pedestrian-oriented public realm, that: .... iv. Restrict vehicular access to private property from adjacent local roadways;" In our submission, "Where appropriate," should be added before "Restrict" in order to provide flexibility to account for site specific circumstances, operational needs and existing accesses;
- Policy 8A.2.17 states "Area municipal official plans shall include detailed policies, for each Protected Major Transit Station Area, which will: ... i) Incorporate Urban Design Guidelines to guide the desired density, built form, building placement, access requirements and approaches for a pedestrian-oriented public realm, that: ... vi. Require vehicular parking to be located below grade or located in a manner to minimize the visual impact on streets, parks, open spaces, pedestrian walkways and other land uses. With the exception of bus parking, surface parking will be minimized;". In our letter dated February 25, 2021 for the associated Land Use Policy Direction 8.3.2.6, we commented that "we suggest that "new" be added before "surface parking" in order to provide clarity for accommodating existing uses prior to redevelopment" and the Staff Response was "Comment noted. The policies proposed through the amendment are not intended to preclude existing uses (such as existing surface parking lots) from continuing." In our submission, "new" should be added before "surface parking" in order to accommodate existing uses and additions to existing buildings or new interim infill development prior to comprehensive redevelopment;
- Policy 8A.2.17 states "Area municipal official plans shall include detailed policies, for each Protected Major Transit Station Area, which will: ... k) Include sustainable transportation policies that: ... ii. Support active transportation through safe, well-designed and direct connections between and amongst component uses and transit stations". We request clarification as to what is intended by "well-designed and direct connections between and amongst component uses and transit stations"; and
- Policy 8A.2.18 states "The Region and the respective area municipality may require the coordination of development applications through measures such as Master Development Agreements or other similar approaches, to ensure an

orderly, coordinated and phased approach to the provision of transportation, servicing and other infrastructure requirements are provided prior to or coincident with development." We request confirmation that flexibility is provided under the "may require" language in order ensure that development applications for additions to existing buildings or new interim infill development prior to comprehensive redevelopment do not trigger the need for the coordination of development applications.

We would welcome the opportunity to meet with Staff to discuss our comments further.

Please kindly ensure that the undersigned is notified of any further meetings with respect to this matter as well as notice of the adoption of the Official Plan Amendment.

Should you have any questions, or require further information, please do not hesitate to call.

Sincerely,

ZELINKA PRIAMO LTD.

JR

Jonathan Rodger, MScPI, MCIP, RPP Senior Associate

cc. CP REIT (Via Email)



64 Jardin Drive, Unit 1B Concord, Ontario L4K 3P3 T. 905.669.4055 F. 905.669.0097 klmplanning.com

P-3272

September 1, 2021 (via e-mail)

Durham Region 605 Rossland Road East 4<sup>th</sup> Floor Whitby, ON L1N 6A3

ATTENTION:

**Durham Regional Clerk** 

RE:

Public Meeting Report – Policies and Delineations for Protected Major Transit Station Areas

(File OPA 2021-003)

As It Relates to 1218 Trulls Road, Clarington

#### Regional Clerk,

We have recently been retained by '1044971 Ontario Limited' ("Client"), owner of the lands known municipally as 1218 Trulls Road of the Municipality of Clarington ("Clarington" or "Municipality") in the Region of Durham ("Durham" or "Region") and commonly referred to as the 'Worden Development Lands' ("Subject Lands"). Their lands are located on the west side of Trulls Road, directly across from the proposed MTSA in Courtice (see attached Map for Context).

Our Client's interest is primarily linked to the Employment Lands Conversion request for the Subject Lands, having Conversion Request ID CNR-38. For context, the Municipality of Clarington prepared a staff report on Employment Land Conversion Requests within Courtice dated February 1<sup>st</sup>, 2021 (report number PDS-009-21) to which Clarington Council adopted the position to support and advance the various land conversion requests in the Courtice, including our client's lands as they complement the plans for the GO Train Station Area.

The purpose of this letter is to express our client's interest in the interconnected land use framework of the MTSA and the employment land conversion request of their lands immediately adjacent. We are of the opinion that there are land use compatibility considerations that have to be taken into account as sensitive land uses are being considered within the MTSA adjacent to lands with a range of employment use permissions.

We believe that the employment conversion of our client's lands adjacent to the MTSA is appropriate in this regard to provide an appropriate range of non-industrial/employment uses to avoid land use compatibility issues. We look forward to hearing from the Region on how this matter has been taken into consideration.

We intend to make a deputation on behalf of our client on this matter at the September 7<sup>th</sup> Public Meeting and look forward to working with Staff to address our client's request and concerns.

If you have any questions or concerns, do not hesitate to contact the undersigned.

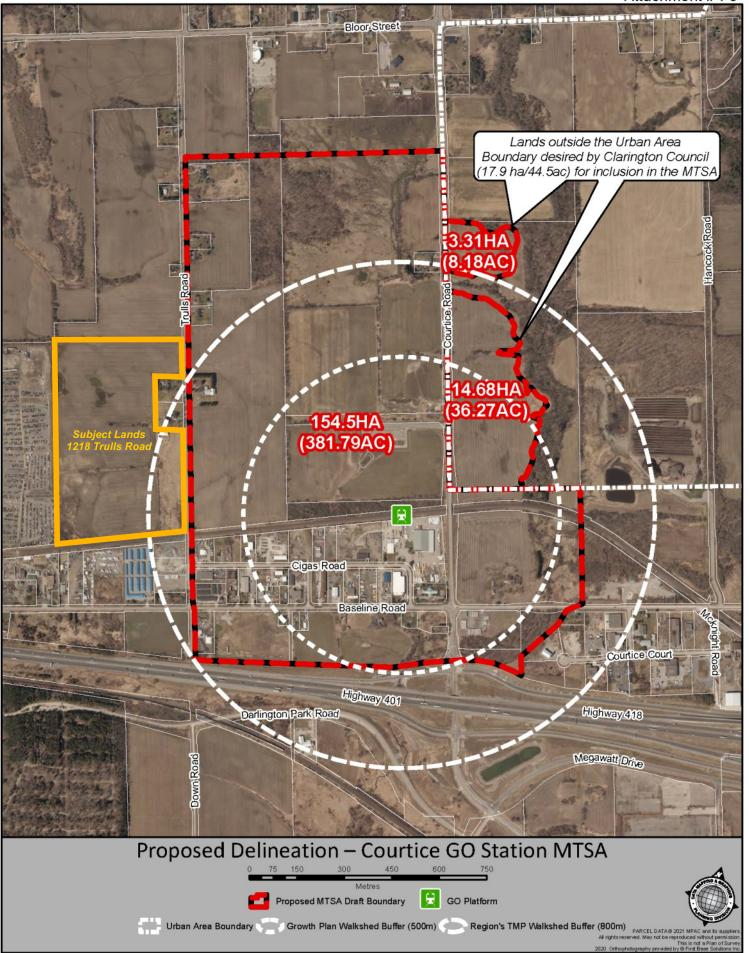
Yours truly,

KLM PLANNING PARTNERS INC.



CC: <u>envisiondurham@durham.ca</u>

Collen Goodchild, Manager of Policy Planning and Special Studies George Smith, Titlers Professional Corporation Megan Beck, Titlers Professional Corporation



If this information is required in an accessible format, please contact 1-800-372-1102 ext. 2564



# The Regional Municipality of Durham Report

To: Planning and Economic Development Committee

From: Commissioner of Planning and Economic Development

Report: #2021-P-22

Date: September 7, 2021

## Subject:

Durham Environmental Advisory Committee (DEAC) Post-Secondary Student Membership Appointment, File: A01-37-02

#### Recommendation:

That the Planning and Economic Development Committee recommends to Regional Council:

That Anish Panday be appointed as a Post-Secondary Student member to the Durham Environmental Advisory Committee.

## Report:

## 1. Purpose

- 1.1 In May 2021, Post-Secondary Student member Jocelyn Whalen resigned from her role on the Durham Environmental Advisory Committee (DEAC), after moving outside of Durham.
- 1.2 In accordance with the DEAC <u>Terms of Reference</u> (ToR), the Planning and Economic Development Committee must recommend a "Post-Secondary Student member" to fill the existing vacancy. All members of DEAC are required to reside in Durham Region.

1.3 The applications received the last time the Post-Secondary Student position was advertised in November 2020 were retained in the event of future vacancies, as per the Committee's ToR. The applications on file were reviewed, and it is recommended that Anish Panday be appointed as the Post-Secondary Student member to the Durham Environmental Advisory Committee. Mr. Panday is a student at Ryerson University, and is majoring in Urban and Regional Planning. He has a keen interest in sustainable communities that mitigate the impacts of a changing climate, and a deep understanding of the role that municipal planning plays on restoring the natural environment. Mr. Panday resides in Durham Region.

# 2. Previous Reports and Decisions

2.1 <u>2021-P-3</u> DEAC 2020 Annual Report and 2021 Workplan

## 3. Relationship to Strategic Plan

- 3.1 This report aligns with/addresses the following strategic goals and priorities in the Durham Region Strategic Plan:
  - a. Goal 1: Environmental Sustainability's objective: To protect the environment for the future by demonstrating leadership in sustainability and addressing climate change.

Respectfully submitted,

Original signed by

Brian Bridgeman, MCIP, RPP Commissioner of Planning and Economic Development

Recommended for Presentation to Committee

Original signed by

Elaine C. Baxter-Trahair Chief Administrative Officer

# **Resolutions from Advisory Committees**

## **Durham Environmental Advisory Committee**

 Appointment of DEAC Representative on the Friends of Second Marsh Board of Directors

That we recommend to the Planning & Economic Development Committee for approval and subsequent recommendation to Regional Council:

That Susan Clearwater be appointed as the Durham Environmental Advisory Committee representative on the Friends of Second Marsh Board of Directors.

(See attached letter from Peter Taylor, Chair, Friends of Second Marsh Board of Directors dated June 2, 2021, re: Request for a DEAC Representative on the Friends of Second Marsh Board of Directors)

Page \*\*



206 King Street East PO Box 26066 RPO King Street Oshawa, Ontario L1H 8R4

Tel: 905.723.5047 friends@secondmarsh.ca www.secondmarsh.ca Twitter & Facebook @secondmarsh

#### **Hon. Board of Directors**

Dr. Margaret Bain

Hon. Ed Broadbent, P.C., C.C.

Hon. David Crombie, P.C.

Regional Chair John Henry

Mr. Michael Grimaldi

Mr. Noel Hutchinson

Mr. Glen Loates

Mr. Gord Miller

Mr. Mike Shields

Charitable Number 89793 2091 RR0001

June 2, 2021

Aneesha Luqman, Project Planner Planning & Economic Development Department. The Regional Municipality of Durham 605 Rossland Road East Whitby, ON L1N 6A3

Good afternoon, Aneesha,

The Board of Directors of the Friends of Second Marsh are interested in having a member of the Durham Environmental Advisory Committee join our Board.

We believe that such participation would help the Committee in fulfilling its mandate to 'provide advice on the state of environmental resources such as water resources and natural heritage features such as wetlands, forests, and wildlife within Durham Region in co-operation with other organizations where appropriate'.

Our Board meets monthly from 3:00 pm to 5:00 pm on the fourth Wednesday of each month except for July, August and December. During Covid, these meetings are held online.

Please contact me for further information about this important request.

Yours sincerely,

Peter Taylor Chair

905-449-6037